THE CHARLESTON AREA TRANSPORTATION STUDY (CHATS) POLICY COMMITTEE

The Metropolitan Planning Organization (MPO) for the Berkeley-Charleston-Dorchester Region announces availability of the following document for public review:

SCDOT DRAFT 2021-2027 STATEWIDE TRANSPORTATION IMPROVEMENT PROGRAM (STIP)

2017-2022 STIP AMENDMENTS TO:

- Include 23 Previously Programmed Bridge Replacements

These documents are available for public review and comment from **December 15, 2020 to January 5, 2021** Monday-Friday between the hours of **9:00 am to 5:00 pm** at the Berkeley-Charleston-Dorchester Council of Governments 5790 Casper Padgett Way, North Charleston, SC 843-529-0400 Or at http://www.bcdcog.com

Contact Person: Sarah Cox

The Berkeley-Charleston-Dorchester Council of Governments does not discriminate on the basis of age, race, color, religion, sex, national origin familial status or disability in the admission or access to, or treatment or employment in, its federally-assisted programs or activities. Persons needing assistance in obtaining information can call: RELAY SC #1-800-735-2905



Table of Contents

Introduction	. 1
Demographic and Travel Demand Trends in South Carolina	.2
State Intermodal Network	. 3
Document Overview	.6
Relationship to other Plans	.6
The Strategic Plan	.7
The Multimodal Plan (MTP)	.7
Transportation Asset Management Plan (TAMP)	.7
STIP Purpose	.8
Act 114	.9
Performance Management	.10
Transportation Partners	.13
Metropolitan Planning Organizations	.13
Council of Governments	.15
Coordination between SCDOT and MPO/COGs	.15
STIP Development Process	.17
ACT 40 - Infrastructure Maintenance Trust Fund (IMTF)	.17
Budgeting	.18
State Budget Development	.19
Funds and Corresponding Revenue Sources	.20
Funding Programs	.22
STIP Terms	.24
STIP Interpretation	.26
Rank	.25
STIP Amendments and Corrections	.27
Amendments	.26
Corrections	.27
STIP Fiscal Constraint	.28
Project Interpretation	.29

Introduction

The South Carolina Statewide Transportation Improvement Program (STIP) is the seven-year transportation improvement program effective from 2021-2027 for all projects and program areas receiving federal, state, and local funding, including pavements, bridges, upgrades, freight, safety, congestion mitigation and air quality (CMAQ), transportation alternatives program (TAP), railroad crossings, planning, State Infrastructure Bank (SIB) payments, preventative maintenance and operations, and public transportation. See Table 1 for a breakdown of project/program types for each funding category.

The STIP covers all federal, state, and locally funded improvements for which funding has been approved and that are expected to be undertaken during the upcoming seven-year period. The document is generally scheduled for updating every three years and is revised on a continual basis to reflect the latest program and project information. The South Carolina Department of Transportation Commission, as well as the Federal Highway Administration (FHWA) and Federal Transit Administration (FTA) approve the STIP. The document is generally scheduled for updating at a frequency to ensure compliance with 23 CFR 450.200.

To provide a document that is user-friendly and streamlined, the STIP is formatted to include summaries of statewide programming, as well as project information by county. In addition, regional project tables are included to account for multi-jurisdictional projects.

PAVEMENTS	Preservation, Rehabilitation, Maintenance and Replacement of: • Interstates • Non-NHS Primary • Non-Federal Aid Secondary • Non Interstate National Highway System (NHS) • Federal Aid Secondary
BRIDGES	Preservation, Rehabilitation, Replacement, Maintenance and New Location of: • NHS • Non NHS • Off-System
UPGRADES	Widenings/New Construction • Interstate Upgrade • Debt Service • Urban System Upgrade • Rural System Upgrade
FREIGHT	Interstate Freight Program
SAFETY	Rural Road Safety Program
TRANSIT	All Transit
ADDITIONAL CATEGORIES	CMAQ SIB Payment • Mandatory Other Preventive Maintenance & Operations • Non-Mandatory • Bridge Inspection TA Bicycle and Pedestrian Projects • Guardrail (& Cable Rail) Planning • Signals • Metro Planning • Signing & Marking • Statewide Planning (SPR) • Incident Responder

Table 1: Project Funding Categories

Demographic and Travel Demand Trends in South Carolina

With positive growth trends in population and employment, as well as significant road maintenance requirements there are many challenges to providing a safe and efficient transportation system in South Carolina. South Carolina as a whole grew by just under 10 percent between 2010 and 2018. By 2040, the State's population is expected to exceed 6 million people, which is a 30% increase from 2010.

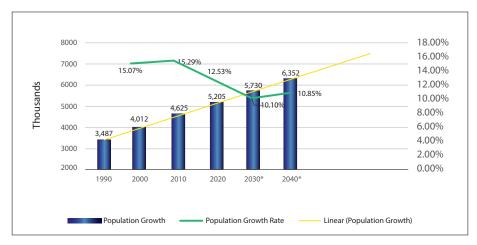


Figure 1: Population Grown Patterns since 1990

Annual Vehicle Miles of Travel (AVMT) is another indicator of travel demand that considers traffic volume in relation to the miles of the system. Since 2010, AVMT on the interstates in South Carolina has increased by 1.88 percent per year on average. Figure 1-1 illustrates the growth in yearly AVMT. Increases in the numbers resident drivers and driving activity, as well as a growing economy are all factors that indicate continued demand on the transportation system in South Carolina.

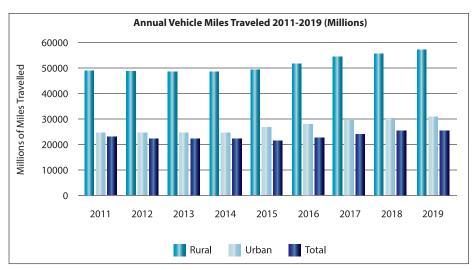


Figure 2: Annual Vehicle Miles Traveled

¹US Census Data

² SCDOT Road Data Services

State Intermodal Network

SCDOT owns and maintains 41,299 centerline miles encompassing over 90,000 lanemiles of roadway. This inventory of roadway mileage makes SCDOT's highway system the fourth largest state-owned system in the United States while being ranked the twenty-fourth largest state with regard to population. For the purpose of efficient asset management, SCDOT categorizes the State's highway system into four different classes: Interstate, Primary (U.S. high- ways and SC designated routes, NHS and Non-NHS), Federal-Aid and Non-Federal-Aid Secondary highways. Additionally, there is an Off-System category (non-federal aid) which SCDOT maintains. Non-federal aid, over half of the state maintained system, is not eligible for federal funds.

Tables 2 and 3 and corresponding Figure 3 and 4 display the full inventory of State owned Bridges and Roadways by classification.

Considering the size of our system and the travel demand increases discussed in the previous section, the amount of time lost due to congestion is expected to increase. Based on the annual hours of delay and the average hourly rates of individuals and commercial operators, it was estimated that in the economic impact or cost of delay on the interstate system was roughly \$100 million and the magnitude of this economic impact is occurring every year. South Carolina relies extensively on the highway system to move freight. High crash rates alter the reliability of the roadways creating delay for all users.

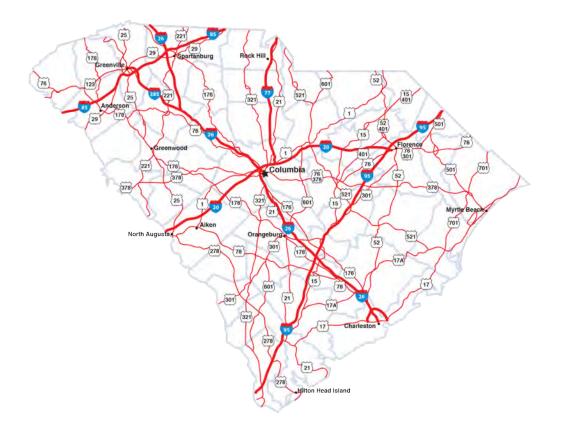
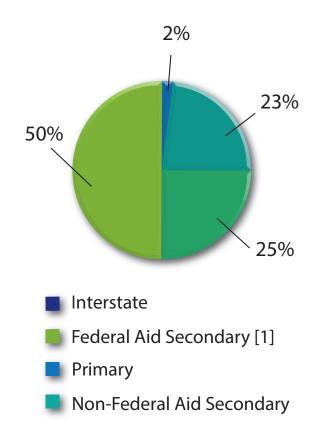




Table 2: South Carolina Highway Inventory

Route Type	State-maintained Centerline-miles	State-maintained Lane-miles
Interstate	851	3,859
Primary	9,469	24,171
Federal Aid Secondary	10,395	21,396
Non-Federal Aid Secondary	20,584	41,278
Total	41,299	90,705

Figures 3: Percent of Roads by Centerline Miles by Route Type

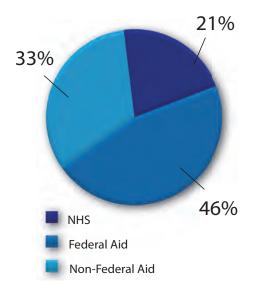


³ SCDOT Road Data Services

Table 3: South Carolina Bridge Inventory		Table	3:	South	Carolina	Bridge	Inventory
--	--	-------	----	-------	----------	--------	-----------

Route Type	Count	Bridge Deck Area (square feet)
NHS	1,764	39,934,667
Federal Aid	3,861	25,372,481
Off System	2,793	7,794,474
Total	8,418	73,101,622

Figures 4: Percent of South Carolina Maintained Bridges by Route Type



Public Transit is an important component of South Carolina's transportation network. Twenty-seven (27) general public transit operations provided transportation services in rural and urbanized communities in the State during SFY 2020. Over twelve (12) million individual transit passenger trips were provided by all general public transit operations during the most recently reported State Fiscal Year. Transit trips address a number of needs for citizens, workers, shoppers, medical patients and tourists in South Carolina. Several transit operations include commuter transit services that transport workers to designated work centers.

SCDOT aims to increase transit and non-motorized travel opportunities to reduce the VMT moving forward but the major focus is on highway infrastructure assets, with emphasis on the NHS pavements and NHS bridges since most of the traffic travels these roadways. Therefore, ensuring the smooth operation and better preservation of

⁴ SCDOT Road Data Services



the NHS requires effective coordination and efficient collaboration with Metropolitan Planning Organizations (MPOs) and the Council of Governments (COGs).

Document Overview

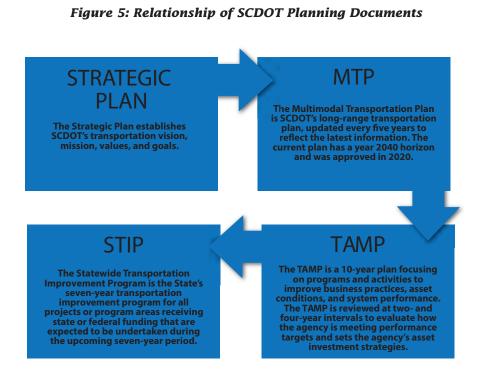
The STIP includes information about federally-funded projects, including projects of regional significance regardless of funding source, for the 2021-2027 time frame. The program covers the seven-year period beginning October 1, 2020, which is the beginning of the 2021 federal fiscal year, and ends September 30, 2027 which is the end of the 2027 federal fiscal year. Amendments to this document may occur that alter the scope, budget, schedule, and number of approved projects in the STIP. The effective period of the STIP will also coincide with the horizon of the 10-Year Funding Plan and the Transportation Asset Management Plan.

To see the latest version of the STIP, go to:

http://www.scdot.org/inside/stip.asphttps://www.scdot.org/inside/planning-stip. aspx.

Relationship to other Plans

SCDOT develops and implements different transportation planning documents, including the Strategic Plan, Statewide Multimodal Transportation Plan (MTP), and Transportation Assess Management Plan, and Statewide Transportation Improvement Program (STIP). The STIP is a key document that implements these other long- and short term plans. Investment strategies outlined in the TAMP feed projects and programs included in the STIP. Figure 5 above reflects the relationships between the agency's other plans and the STIP.



6

It is clear that the funding objectives and projects identified in the STIP must reflect the MTP and TAMP in order to address mobility and accessibility for people, goods, and services.

The Strategic Plan

The SCDOT strategic plan serves as a roadmap to making efficient resource allocation decisions. The 2018-2020 plan is guided by the Department's vision, mission, values, and goals. The Department's strategic goals facilitate the transformation of the stated mission into achieved vision. The strategic goals serve as the basis for the investment strategies considered in the performance and asset management decision- analysis process. "SCDOT shall have as its functions and purposes the systematic planning, construction, maintenance, and operation of the state highway system and the development of a statewide intermodal and freight system ... the goal of the Department is to provide adequate, safe, and efficient transportation services for the movement of people and goods." (SC Code Section 57-1-30) The Agency's Strategic Plan can be found here:

https://www.scdot.org/performance/pdf/Strategic_Plan_2018-2020. pdf#search=strategic%20plan

The Multimodal Plan (MTP)

The 2012 "Moving Ahead for Progress in the 21st Century" (MAP-21), and the 2015 Fixing America's Surface Transportation Act (FAST Act), approved by congress, requires state transportation plans to focus on a performance-based, outcomedriven planning process. The 2040 Multimodal Transportation Plan update addresses the enhanced federal performance based planning and programing requirements by providing a 20 year vision for improving future condition, performance, and accessibility of transportation infrastructure and services that enhance the mobility and economic competitiveness of South Carolina.

Transportation Asset Management Plan (TAMP)

The TAMP is a 10-year investment plan, certified in August 2019, with a horizon year of 2027, and uses transportation asset and performance management as a best management practice. The TAMP serves as a tactical blueprint that supports the Department's effort to meet infrastructure condition goals as well as to achieve national performance targets stipulated by the transportation bills. SCDOT has fully embraced these concepts for all of its programs. The Secretary of Transportation and the SCDOT Commission, have reaffirmed the importance of the TAMP for accountability and transparency regarding the use of tax payer funds especially in light of the 2017 legislation that dramatically increased state funding for infrastructure in South Carolina. Tying a planned investment level to a predicted outcome is a major shift in the way SCDOT manages its programs and is essential to earning the public's trust through the effective deployment of resources to achieving results. SCDOT's TAMP is all-inclusive by incorporating state and federal funding together for a more robust plan for the State. The planned and actual expenditures by work type and by road type are directly tied to the planned and actual expenditures within the STIP.

The Transportation Asset Management Plan is located at:

https://www.scdot.org/performance/pdf/reports/TAMP.pdf#search=TAMP.





STIP Purpose

The STIP identifies all transportation programs and projects that are funded with federal funding, as well as other significant projects funded by the state or local governments, including the State Transportation Infrastructure Bank and local option sales tax programs. The STIP is a project scheduling and funding program document; it is not a plan. The federally funded projects listed in the STIP evolve from SCDOT planning processes, TAMP, MTP, and MPO and COG long-range plans. All projects listed in the STIP have been evaluated for consistency with state and federal law. The STIP must be consistent with projects listed in the MPO and COG TIPs.

The STIP only includes projects for which there is committed funding available, and therefore, is financially constrained. Projects listed in the STIP may include highway and bridge construction or repairs, transit service improvements and capital purchases, safety projects, and operational improvements, such as Intelligent Traffic Systems (ITS), incident management, or traffic signal system projects. The funding for these projects is primarily federal funding, with the required state matching funds and in many cases the federal funding is only eligible for specific categories of improvements. For example, National Highway Performance Program (NHPP) funds are designated for the National Highway System (NHS) or Federal Safety Funds can only be used for eligible safety activities. The various Federal programs and State categories of projects are the building blocks of the STIP.

The SCDOT is governed by the SCDOT Commission, which is comprised of nine members and serves as a general policy- making body for the various functions

and purposes as prescribed by law. The Governor is given the authority to make all 9 appointments to the SCDOT Commission. The appointments must then be screened by legislative delegations based on Congressional Districts and then go before the Joint Transportation Review Committee. In addition, the legislation gives the commission the authority to hire the SCDOT Secretary. By approving the STIP, the SCDOT Commission allocates appropriated federal funding to various state categories and specific projects. When preparing the STIP, SCDOT consults and coordinates with MPOs and COGs, transportation interest groups, other affected local jurisdictions, and all of the consultation parties listed in the public participation plan. Projects are approved and scheduled in consideration of their purpose and need, Act 114 priority ranking, available funding, and status.

Projects are initially placed in the STIP with cost and scheduling information based on planning level analysis. As the project is developed, the project scope, termini, cost estimate, and schedule may be modified as the project matures, or the project may be removed completely if it is no longer deemed feasible. Depending on the project sponsor and location, these changes may be subject to approval of the MPO, COG, SCDOT Commission, FHWA, and FTA. Projects may also be modified as a result of input received during the public review process. Funding forecasts related to transit services that appear in the STIP and the MPO TIP is developed cooperatively by the MPO, the local transit operator and the SCDOT Office of Public Transit.

The document and process of developing the STIP is intended to meet the requirements established by the Moving Ahead for Progress in the 21st Century (MAP-21) and furthered by the Fixing America's Surface Transportation Act (FAST Act). MAP-21 was enacted July 6, 2012, and the FAST Act was enacted December 4, 2015. Both provide federal funds for transportation projects. The STIP was developed in accordance with the current rules and regulations outlined in 23 CFR Part 450, Subpart B –Statewide Transportation Planning and Programming. In addition, the project selection and prioritization process used to develop the STIP was completed in accordance with South Carolina General Assembly Act 114 enacted on June 2007.

The STIP is the project planning budget document that unifies and reflects the SCDOT's strategic plan with state legislative requirements of Act 114 and the performance and asset management based decision-making federally mandated by MAP-21 and the FAST Act. In October 2020 Congress approved an extension of the FAST ACT funding and provisions from FY2020 for FY2021 including contract authority formula apportionments to states.

<u>Act 114</u>

In June 2007, state legislation was passed in South Carolina to restructure and reform SCDOT. Among the numerous provisions, Section 57-1-370 addresses the STIP development in an effect to establish a consistent process for identifying highway improvement projects. Subsection (B) (8) of this section states, "the commission shall establish a priority list of projects to the extent permitted by federal laws or regulations, taking into consideration at least the following criteria:



- (1) financial viability including a life cycle analysis of estimated maintenance and repair costs over the expected life of the project;
- (2) public safety;
- (3) potential for economic development;
- (4) traffic volume and congestion;
- (5) truck traffic;
- (6) the pavement quality index;
- (7) environmental impact;
- (8) alternative transportation solutions;
- (9) consistency with local land use plans.

The SCDOT Commission ensures that priorities from each plan consider the nine criteria prior to solicitation for public comment. Information on the Act 114 priority project ranking process Engineering Directives 60-65 and 68-72 can be found here:

http://info2.scdot.org/ED2/Pages/engineering_directives_work.aspx

Performance Management

Following the provisions in the United States 2012 and 2015 surface transportation bills - Moving Ahead for Progress in the 21st Century Act (MAP-21) and Fixing America's Surface Transport (FAST) Act, respectively - the SCDOT has developed this risk-based Transportation Asset Management Plan (TAMP) to guide highway transportation investment decision making.

In 2015, the FAST Act was signed into law. The FAST Act funds surface transportation programs—including, but not limited to, Federal-aid highways—for fiscal years (FY) 2016 through 2020. It was the first long-term surface transportation authorization bill enacted in a decade that provides long-term funding certainty for surface transportation.

The MAP-21, enacted in 2012, included provisions to make the Federal surface transportation more streamlined, performance-based, and multimodal, and to address challenges facing the U.S. transportation system. Map-21 created 7 goal areas and 17 performance measures associated with improving safety, maintaining infrastructure condition, reducing traffic congestion, improving efficiency of the system and freight movement, protecting the environment, and reducing delays in project delivery. The FAST Act builds on the changes made by MAP-21. A detailed description of the goal areas, are described in Table 4.

MAP-21 created the first performance-based framework for state DOTs and MPOs. States are required to set performance targets and report their progress toward national performance goals. SCDOT is working to meet these federal requirements by incorporating performance management into the agency's business practices. The is demonstrated through the following coordination efforts consistent with § 450.200:

- Coordination with the State's 21 MPOs and COGs to adopt the targets set by the State or adoption of their own performance targets, into their respective Long Range Transportation Plans (LRTP) within 180 days of the setting of targets by the State;
- Coordination with the MPOs and COGs to incorporate planning processes and Performance Management into the LRTP, including project selection procedures for inclusion in the TIP.
- Coordination with the MPOs and COGs to incorporate Performance Management into the TIP Narrative and ensure that the TIP Narrative is amended from time to time as new projects are added to the TIP and later placed in the STIP.

The SCDOT anticipates to the maximum extent practicable, that the planned investments towards PM-1 Safety projects (all identified safety projects on all statewide public roads), PM-2 Infrastructure Condition of Pavement and Bridge projects on the NHS, and PM-3 System Performance projects on the NHS and CMAQ (as applicable), upon implementation, will have positive impacts towards the 2021-2027 STIP achieving statewide performance targets. See Table 7 for investment plans to achieve the targets.

In relation to Performance Measure 1 (PM-1), the SCDOT is making measureable and positive progress by implementing the strategic priorities in the TAMP that are key to aligning with SCDOT's internal and external efforts towards achievable results, safety projects, and operational improvements, such as Intelligent Traffic Systems (ITS), incident management, or traffic signal system projects. The TAMP includes 10 year targets that align with the federal safety performance measures: number and rate of traffic deaths, number and rate of serious injuries, and the number of nonmotorized deaths and serious injuries combined. The Traffic Safety Office's annual investment plan aligns with the safety performance measures to reduce deaths and serious injuries. Furthermore, the Traffic Safety Office uses a data informed approach to identify locations with the greatest potential to reduce traffic deaths and serious injuries in an effort to meet the targets established. MPOs are also required by federal legislation to establish safety performance targets. An MPO can either adopt the state's targets or set targets for their own study area, or a combination of the two options.

The SCDOT Traffic Engineering Safety Office initiates approximately 33 projects annually, ranging from Intersection Improvements to Corridor projects, projects under the Rural Road Safety Program, and rumble strip installation at the District Office level. The Safety Office also conducts approximately 10 Road Safety Audits annually at locations identified as having a having a higher rate of pedestrian or bicycle involved collisions.

The Safety Office provides support to the MPOs and COGs for safety project identification and development. Additionally, MPOs or COGs might consult the Safety Office when developing their transportation plans. The Safety Office provides data used to rank projects and assists with incorporating overlapping Safety Office Projects."

In relation to Performance Measure 2 (PM-2), the SCDOT will make measureable and positive progress by implementing the strategic priorities in the TAMP that are key to aligning with SCDOT's internal and external efforts towards achievable results. Widening projects for Interstates I-85/385, I-26/526, I-26/I-20, and rural sections of I-95 and I-26 are moving forward. In addition to widening projects,

there are preservation and rehabilitation projects that will be under construction to make progress towards target achievement for pavements and bridges for all NHS, FA Secondary and Non-FA Secondary. Each year a plan is developed to address pavement on all of these types of roadways. The SCDOT Maintenance Office awards contracts for paving based off of this plan. SCDOT Bridge Maintenance keeps a running list of bridges that need addressing. Their bridges are split between the SCDOT District Engineering offices and Preconstruction to address as needed. Bridge replacement projects on I-20 over Wateree Swamp, Wateree River, and South Edisto, I-95 over Bagshaw Swamp and US 1 over I-20 are some of the significant projects expected to be completed.

In relation to Performance Measure 3 (PM-3), SCDOT understands that reliable transportation with minimum congestion is the backbone of a robust and thriving economy. Interstate capacity widening projects on I-85, I-26, and I-20 are currently under construction and have been major pinch points in the movements of goods and people in our state. More pinch points exist that affect the freight network

Goal Area	Purpose	Performance Measure
Goal Area	PM-1 Performance Me	
Safety	To achieve a significant reduction in traffic fatalities and serious injuries on all public roads.	 Number of Fatalities Fatality Rate (per 100 Million VMT) Number of Serious Injuries Serious Injury Rate (per 100 Million VMT) Number of Non-Motorized Fatalities and Serious Injuries
	PM-2 Performance Me	asures
Infrastructure Condition	To maintain the highway infrastructure asset system in a state of good repair for all National Highway System (NHS) Pavements and Bridges To maintain the transit asset system in a state of good repair for all SCDOT titled transit vehicles	 Interstate Pavements in Good Condition Interstate Pavements in Poor Condition Non-Interstate NHS in Good Condition Non-Interstate NHS in Poor Condition NHS Bridges in Good Condition NHS Bridges in Poor Condition Number of SCDOT titled public transit vehicles operating past their useful life
	PM-3 Performance Me	asures
Congestion Reduction	To achieve a significant reduction in congestion on the NHS To maintain a consistent level of statewide public transit ridership	 Annual Hours of Peak-Hour Excessive Delay (PHED) Per Capita Non-Single Occupancy Vehicle (Non-SOV) Travel Total Statewide number of annual passenger trips reported by public transit providers
System Reliability	To improve the efficiency of the surface transportation system on the NHS	 Interstate Highway Reliable Person-Miles Traveled Non-Interstate NHS Reliable Person-Miles Traveled
Freight Movement and Economic Vitality	To improve the national freight network, strengthen the ability of rural communities to access national and international trade markets, and support regional economic development	Interstate Highway Truck Travel Time Reliability (TTTR) Index
Environmental Sustainability	To enhance the performance of the transportation system while protecting and enhancing the natural environment.	Emission Reductions for NOx through CMAQ Projects (RFATS MPO Only)
Reduced Project Delivery Delays	To reduce project costs, promote jobs and the economy, and expedite the movement of people and goods by accelerating project completion through eliminating delays in the project development and delivery process, including reducing regulatory burdens and improving agencies' work practices	No Required Performance Measures

Table 4: List of Federal Transportation National Goal Areas, Purpose,and Performance Measure

and will be addressed in the coming years. Significant projects addressing freight reliability and mobility are sections of I-95 and I-26 in the LowCountry, the I-95 and I-26 interchange, and freight bottlenecks such as the US378 and I-20 interchange and the I-526 and I-26 interchange as well as portions of heavy congestion on I-526.

The PM-1, PM-2, and PM-3 performance measure have a 4 year performance cycle with some items requiring mid-point or 2 year performance cycles. New performance measures are reported every 4 years with the opportunity to revise the performance measures every 2 years. The first mid-point report was completed and reviewed by FHWA in 2020.

At this time the TAMP addresses pavement, bridges, and safety on the NHS network. Pavement funding allocations are broken down into the four categories as described in Table 2: Interstate, Primary, FA Secondary and Non-FA Secondary. Bridge funding allocations have three categories as described in Table 3: NHS, FA Secondary, and Off System. Each category is further broken down into Preservation, Rehabilitation, and Reconstruction.

The Traffic Safety Office's annual investment plan aligns with the safety performance measures to reduce deaths and serious injuries. The Traffic Safety Office uses a data informed approach to identify locations with the greatest potential to reduce traffic deaths and serious injuries in an effort to meet the targets established.

Transportation Partners

Metropolitan Planning Organizations

Federal transportation laws require the establishment of a Metropolitan Planning Organization (MPO) in every urbanized area of the United States as determined during the decennial census with a population over 50,000. Urban areas with populations over 200,000 are called Transportation Management Areas (TMA). In South Carolina, there are 11 (eleven) MPO's, of which 6 (six) are considered TMA's. The MPO's were created in order to ensure that existing and future expenditures for transportation projects and programs were based on a comprehensive, cooperative, and continuing (3-C) planning process. The role of the MPO includes: establishing a local forum for transportation decision making; evaluating transportation alternatives; developing and updating a Transportation Improvement Program (TIP); and getting the public involved as early as possible. TMA's have a stronger voice in setting priorities for implementing projects listed in the transportation improvement program and are responsible for additional planning products. The planning processes in MPOs and TMAs also must be certified by the Secretary of DOT as being in compliance with federal requirements. Table 7 has a list of TMAs. Table 8 has a list of all MPOs with corresponding areas.

MPOs are also required by federal legislation to establish safety (PM-1) and system performance (PM-2) targets. An MPO can either adopt the state's targets or set targets for their own study area, or a combination of the two options.



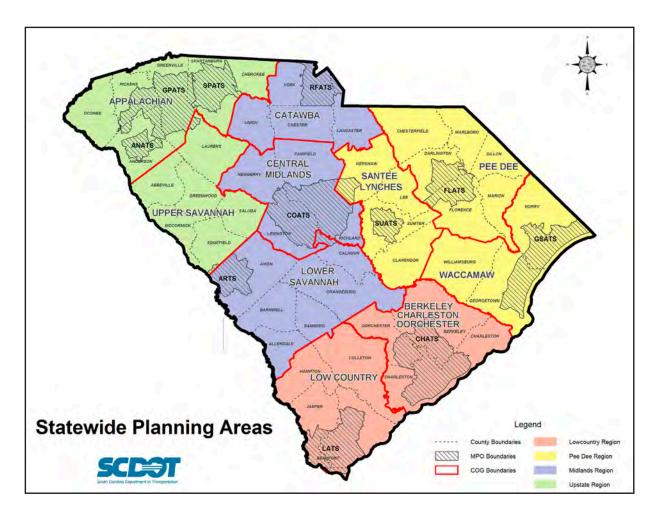
Table 7: List of TMAs in South Carolina

Transportation Management Area
Augusta Regional Transportation Study (ARTS)
Charleston Area Transportation Study (CHATS)
Greenville-Pickens Area Transportation Study (GPATS)
Columbia Area Transportation Study (COATS)
Grand Strand Area Transportation Study (GSATS)
Rock Hill-Fort Mill Area Transportation Study (RFATS)

Table 8: List of South Carolina Metropolitan Planning Organizations (MPO)

Metropolitan Planning Organization	Area Represented
Anderson Area Transportation Study (ANATS)	Representing portions of Anderson County and located within the Appalachian COG.
Augusta Regional Transportation Study (ARTS-TMA)	Representing portions of Aiken County (multi-state including Augusta, GA) and located within the Lower and Upper Savannah COGs.
Charleston Area Transportation Study (CHATS-TMA)	Representing portions of Berkeley, Charleston, and Dorchester Counties and located within the Berkeley, Charleston, and Dorchester COG.
Columbia Area Transportation Study (COATS-TMA)	Representing portions of Calhoun, Lexington, Richland, and Kershaw Counties and located within the boundaries of the Central Midlands, Santee-Lynches and Lower Savannah COGs.
Florence Area Transportation Study (FLATS)	Representing portions of Darlington and Florence Counties and located within the Pee-Dee COG.
Greenville-Pickens Area Transportation Study (GPATS- TMA)	Representing portions of Anderson, Greenville, Pickens, and Spartanburg Counties and located within the Appalachian and Upper Savannah COGs.
Grand Strand Area Transportation Study (GSATS-TMA)	Representing portions of Georgetown and Horry Counties (multi-state including Brunswick County, NC) and located within the Waccamaw Regional Planning and Development Council.
Low-Country Area Transportation Study (LATS)	Representing portions of Beaufort and Jasper Counties and located within the Lowcountry COG.
Rock Hill-Fort Mill Area Transportation Study (RFATS- TMA)	Representing portions of Lancaster and York Counties and located within the Catawba Regional COG.
Spartanburg Area Transportation Study (SPATS)	Representing portions of Spartanburg County and located within the Appalachian COG.
Sumter Area Transportation Study (SUATS)	Representing portions of Sumter County and located within the Santee-Lynches COG.





Council of Governments

There are 10 (ten) Councils of Governments (COGs) in South Carolina that assist SCDOT in transportation planning for areas outside of designated MPOs. COGs serve county and municipal governments from a regional perspective and of a wide variety of planning, economic development and social service coordination. Each COG produces a regional long- range transportation plan and a rural Transportation Improvement Program (TIP).

Coordination between SCDOT and MPO/COGs

The SCDOT coordinates with each MPO and COG to facilitate an ongoing transportation planning process that defined both urban and regional transportation priorities. Projects that originate from the MPO and COG Transportation Improvement Programs (TIPs) are reflected in the county and region tables. Table's 8 and 9 reference the list of MPO's and COG's . TIP projects from categories, such as Transportation Alternatives Program (TAP) are reflected in the STIP as consolidated/lump sum entries for individual listing of these projects you would need to reference the respective area's TIP.

Municipal, county, and other local units of government should discuss development of projects for consideration on state roads with the regional planning staff associated with their MPO or COG partner agency.

A summary of the STIP Public Participation Process can be found here:

https://www.scdot.org/inside/pdf/planning/public_participation_plan.pdf?v=4

Each MPO must have an adopted public involvement plan that specific to the method and process to receive public comment on TIPs, Unified Planning Work Program, and Long Range Transportation Plans. COGS conduct public involvement on behalf of the SCDOT for the STIP. The public comment period for the STIP is 21 days from the opening of the comment period.

Council of Government	Area Represented
Appalachian Council of Governments (ACOG)	Representing Anderson, Cherokee, Greenville, Pickens, Oconee, and Spartanburg Counties.
BCD Council of Governments (BCDCOG)	Representing Berkeley, Charleston, and Dorchester Counties.
Catawba Regional Council of Governments	Representing Chester, Lancaster, Union, and York Counties.
Central Midlands Council of Governments (CMCOG)	Representing Fairfield, Lexington, Newberry, and Richland Counties.
Lowcountry Council of Governments (LATS)	Representing Beaufort, Colleton, Hampton, Jasper Counties.
Lower Savannah Council of Governments (LSCOG)	Representing Aiken, Allendale, Bamberg, Barnwell, Calhoun, and Orangeburg Counties.
Pee Dee Council of Governments	Representing Chesterfield, Darlington, Dillon, Florence, Marion, and Marlboro Counties.
Santee-Lynches Council of Governments (SLCOG)	Representing Clarendon, Kershaw, Lee, and Sumter Counties.
Upper Savannah Council of Governments (USCOG)	Representing Abbeville, Edgefield, Greenwood, Laurens, McCormick, and Saluda Counties.
Waccamaw Regional Planning and Development Council	Representing Georgetown, Horry, and Williamsburg Counties.
Sumter Area Transportation Study (SUATS)	Representing portions of Sumter County and located within the Santee-Lynches COG.

Table 9: List of South Carolina Council of Governments (COG)

STIP Development Process

The STIP is a financially constrained program. A financially constrained program indicates the total cost of the projects cannot exceed available funds. Establishing a budget is the first step in achieving a financially constrained STIP. The budget is based on the annual appropriations approved by Congress. Federal appropriation amounts are provided for the following categories – National Highway Performance Program (NHPP), Surface Transportation Program Block Grant (STPBG), Safety (HSIP), Railway-Highway Crossing Program, Congestion Mitigation/Air Quality (CMAQ), Transportation Alternatives Program (TAP), Federal Transit Administration (FTA) programs, and Planning (SPR/PL). Additional federal funding may also be received through discretionary programs, or other programs not included in the core federal-aid appropriation, such as the Federal Lands Access Program and Appalachian Regional Commission (ARC).

After receiving the federal appropriations and based on eligibility, the federal programs are translated into state defined categories to emphasize system priorities, such as Bridge Replacement, Pavement and Reconstruction, and System Upgrade. The federal mass transit appropriations are administered as defined by FTA. The Regional Production Groups (RPGs), Division of Intermodal and Freight Program, Finance Office, and Planning Office at SCDOT work together to evaluate existing programs and project status. During this time, SCDOT is also coordinating with MPOs and COGs to evaluate their programs. Existing projects, schedules and budgets are updated to determine the level of funding necessary to complete the projects. SCDOT complies with federal year of expenditure requirements for project estimates by including contingency costs that account for inflationary changes, as well as completing routine review and updates of anticipated costs. Contracts that are less than \$20 million have a contingency rate of 3%. Contracts greater than \$20 million have a contingency rate of 5%. Based on available funding, new projects are also programmed in the STIP. Candidate projects originate from planning processes and long-range plans and are prioritized consistent with Act 114 criteria. MPO and COG projects originate this way. Statewide projects originate off of Act 114 priority lists generated by the department on a routine basis. These projects are "consistent" with the statewide plan and are evaluated against performance targets prior to programming. Projects are also selected based upon their ability to satisfy performance and asset management targets consistent with Map-21 and the FAST Act.

<u> ACT 40 - Infrastructure Maintenance Trust Fund (IMTF)</u>

Act40 became effective July 1, 2017, and established the Infrastructure Maintenance Trust Fund (IMTF) The IMTF is a fee and gas tax that is exclusively directed towards repairing, maintaining, and improving South Carolina's existing roads and bridges. The 10 Year Spending plan illustrated in Figure 7 is a graduated Gas Tax that increases by \$0.02 a gallon each year (2018-2023) where it reaches its maximum of \$0.12 a gallon in 2023. This plan coincides directly with the investment strategies provided for in the TAMP.



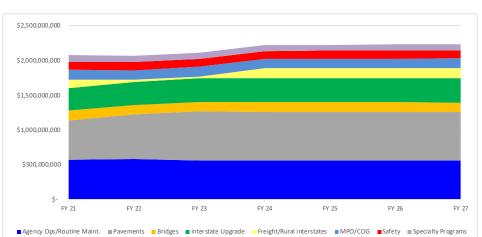


Figure 7: South Carolina 10-Year Transportation Program Investment Plan

	Year 4	Year 5	Year 6	Year 7	Year 8	Year 9	Year 10
Category	FY 21	FY 22	FY 23	FY 24	FY 25	FY 26	FY 27
Agency Ops/Routine Maint.	\$567,597,386	\$580,047,386	\$559,491,886	\$558,930,831	\$558,364,165	\$557,791,833	\$557,213,778
Pavements	\$562,000,000	\$642,000,000	\$702,000,000	\$702,000,000	\$702,000,000	\$702,000,000	\$702,000,000
Bridges	\$145,004,330	\$135,004,330	\$135,004,330	\$135,004,330	\$135,004,330	\$135,004,330	\$135,004,330
Interstate Upgrade	\$324,255,335	\$332,555,315	\$341,728,861	\$342,428,861	\$344,978,861	\$348,028,861	\$349,878,861
Freight/Rural Interstates	\$125,494,119	\$31,106,119	\$31,106,119	\$144,306,118	\$144,306,118	\$144,306,118	\$144,306,118
MPO/COG	\$138,000,001	\$138,000,001	\$138,000,001	\$138,000,001	\$138,000,001	\$138,000,001	\$138,000,001
Safety	\$115,597,172	\$115,597,172	\$115,597,172	\$115,597,172	\$115,597,172	\$115,597,172	\$115,597,172
Specialty Programs	\$94,538,571	\$86,739,803	\$85,278,766	\$86,875,013	\$86,646,893	\$86,913,891	\$86,659,391

Budgeting

Performance-based investment decision making is a strategic approach SCDOT uses to link department goals, objectives, and risks in allocating resources effectively. Performance-based resource allocation is effective with the use of well-defined performance measures and the establishment of practical and achievable performance targets. Performance targets are vital elements in the SCDOT's performance and risk-based asset management program. SCDOT uses 10-year projected performance condition targets as benchmarks in evaluating progress made from baseline performance after the implementation of an investment strategy. These targets are used to assess the effectiveness of selected investment strategies. The use of targets in performance management allows for accountability to decision makers and the general public by communicating the effectiveness of investment actions.

SCDOT's goal in allocating asset management resources is to develop investment strategies that optimize system performance with the existing and future budget allocations. Achieving this goal requires SCDOT to investigate different investment scenarios and recommend target-achieving strategies or options that minimize the Department's risks at the lowest practical cost. The Department develops potential investment scenarios for a ten-year projected performance condition (aspirational), and reports on shortfalls between current and aspirational performance goals.

⁵ SCDOT Transportation Asset Management Plan (TAMP)



SCDOT considers tradeoff analysis as an important component in selecting investment strategies. The tradeoff analysis component enables SCDOT to evaluate the effectiveness of each strategy on the performance of the system and the cost involved in foregoing other investment strategies. This is done by presenting various alternative funding scenarios for consideration. These strategies are further shaped by performance targets, which consider national and agency goals, funding constraints, and risk profile.

MAP-21 and the FAST Act has given State Departments of Transportation (DOTs) the flexibility to establish their own targets in collaboration with local transportation planning agencies. Based on this flexibility, SCDOT has established two types of performance targets to guide asset management programs: aspirational scenarios and fiscally constrained targets based on SCDOT's current resources. These targets are established to assess system performance over a selected timeframe defined by the asset management plan. Consequently, the targets remain dynamic and may evolve in-between reporting or reviewing time horizons. The Department establishes these performance targets considering both long- and short-term goals administered under the transportation asset management plan.

The SCDOT's performance targets are currently based on department-specific traditional performance measures that may not align with national metrics. For instance, pavements performance targets are based on Pavement Quality Index (PQI), and bridges are based on the NBI scale. SCDOT will continue to utilize these measures and targets to track system performance.

Factors like functionality, traffic and connectivity lead to evaluation criteria, such as Vehicle Miles Traveled (VMT), lane miles, significance to the freight network, and priority in the MTP. These factors coupled with performance targets for percent good and percent poor of the system drive investment decisions. Budget constraints for each system are derived from performance targets for percent good and percent poor within the 10-year projected performance condition. These budget constraints help define the budget targets for the program categories of the fiscally-constrained STIP.



State Budget Development

SCDOT receives funding from both the Federal Government and the State in financing eligible transportation programs. Each fund category has restrictions, and the governing authority of the Department over these funds varies accordingly. There is a total of six fund buckets with various revenue sources that serve as the financial backbone of the Department. The Table 9 below shows the categories of funding buckets with the respective revenue sources, governing body, and associated restrictions.

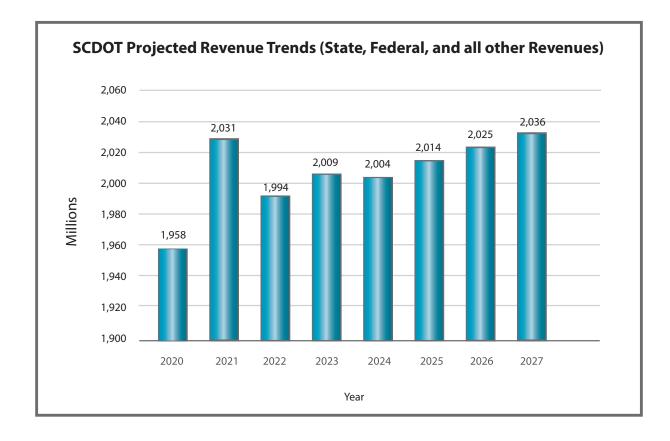
Funds and Corresponding Revenue Sources

Table 9 below provides the list of revenue sources providing funding towards the STIP.

Fund	Revenue	Governing Body
Federal Highway Fund	Motor fuel tax (gasoline, gasohol, diesel, and other) and other highway-related taxes	SCDOT Commission and Secretary of Transportation
State Highway Fund	Gasoline user fee, diesel user fee, tolls, interest, and	SCDOT Commission and Secretary of Transportation
Infrastructure Maintenance Trust Fund	\$0.02 graduated gas tax through 2023 (Max \$0.12), Fees from DMV	SCDOT Commission and Secretary of Transportation
South Carolina Transportation Infrastructure Bank*	Truck registration, auto registration fees, electric power tax, gasoline user fee, diesel user fee, ACT 98 and interest	SCTIB Board
Non-federal Aid Highway Fund	Drivers' License fees and penalties, electric power tax, gasoline user fee, diesel user fee, ACT 98 and inspection fee on petroleum products	SCDOT Commission and Secretary of Transportation
State Portion of C-fund	Gasoline user fee and transfers from the STIP	County Transportation Commission (CTC,SCDOT (Custodial authority)
General Fund	Port Access roads, ACT 98-State Infrastructure Bank	SC Legislature

Table 9: Funding Sources

Similar to all state departments, agencies, and organizations, SCDOT is required by law to prepare and submit an appropriations budget to the South Carolina Department of Administration (SCDOA), by October of each year, for it to be included in the governor's executive budget. The purpose of the yearly budget is to estimate the Department's expected expenditures and revenues for the subsequent SFY. The SCDOT Commission is responsible for approving the appropriation budget before its submission to the SCDOA. The SFY 2020-2027 budget breakdown below shows \$2.0 billion as estimated total department revenues (from all sources: federal, general, and other funds).



Consequent to the legislature's approval of the executive budget, it becomes the appropriation act for the given SFY. Accordingly, SCDOT cannot expend more than the specified amounts in the statute. Hence, the Department's appropriation and operating budgets must balance. The operating budget includes two forecast years of operating budgetary requirements that inform the development of the appropriation budget. The operating budget is the blueprint for the Department's resource allocation process for the forthcoming SFY, and it is developed using estimated federal and state revenue for the next SFY. The STIP includes information about federally-funded projects, including projects of regional significance regardless of funding source, for the 2021-2027 time frame.





Funding Programs

Pavement Program – Funding for resurfacing and other maintenance activities, interstate and interchange reconstruction, ramp modifications, and mainline widening, as well as Intelligent Transportation System (ITS) technology that provides the traveling public advanced notification of travel conditions and options for alternative routing. Interstate Program funds typically require a 10% or 20% match depending on the project type. Funding for resurfacing of Primary Routes (US and SC) and state secondary routes are eligible for federal funding. Funding is divided between three categories of improvements including reconstruction, rehabilitation and preservation. Pavement and Reconstruction funds typically require a 20% match.

Bridge Program – Funding for projects that address structurally deficient or functionally obsolete bridges on the federal-aid system, with a portion of the funding required for use on bridges typically not eligible for federal funding (off-system). Bridge Program funds typically require a 20% match.

Upgrades Program - This program consists of the Interstate Upgrade Program, which is a state managed program for the Interstate System, and Rural and Urban System Upgrade Program (Guideshare), which is funding made available by the SCDOT Commission to address MPO and COG priorities, such as intersections, road widening, and new road construction. System Upgrade funding typically require a 20% match.

Freight Program - The National Highway Freight Program (NHFP) provides funding to improve the efficient movement of freight on the National Highway Freight Network (NHFN). Funds must be identified in a freight investment plan included in the Statewide Freight Plan, and SCDOT may use not more than 10% of the total NHFP apportionment each year for freight intermodal or freight rail projects.

Safety Program – Funding for projects in locations that have a statistically higher than average collision rate and/or severity rate that considers fatalities, injuries, and property damage. The Safety Program is comprised of the following categories:

- Intersection Improvements Realignments, turn lanes, signalization
- Corridor Improvements Spot improvements along segments of roadway
- Low Cost Intersection Improvements Fluorescent signing, reflective sign post panels, additional signage, oversize stop signs, and remarking/re- striping
- Railroad Improvements Safety enhancements to rail crossings
- Interstate Safety Improvements Resurfacing (open-graded friction course), extending an acceleration/deceleration lanes, clearing, and signing and marking improvements

Congestion Mitigation and Air Quality (CMAQ) – Funding for projects that demonstrate reductions in ozone and particulate matter pollutants. Funding is used for projects within EPA designated non-attainment or maintenance areas, as well as incident response services. State Highway Emergency Program (SHEP) is the incident response services provided in Beaufort, Charleston, Columbia, Florence, Grand Strand/ Myrtle Beach, Rock Hill, and Greenville/Spartanburg urban areas. Incident responders make minor repairs to disabled vehicles, assist with traffic control and incident management, and provide first aid until emergency medical service arrives. CMAQ funds typically require a 20% match.

Transportation Alternatives Program (TAP) – Funding for bike and pedestrian projects selected by Transportation Management Areas (TMAs) in the urbanized areas over 200,000 in population and by the SCDOT Commission for non-TMA areas. Transportation Alternatives funds typically require a 20% match. The Recreational Trails Program (RTP) funding is also included. It is used to develop and maintain recreational trails and trail- related facilities for both non-motorized and motorized recreational trail uses. The RTP funds come from the Federal Highway Trust Fund, and represent a portion of the motor fuel excise tax collected from non-highway recreational fuel use. The RTP is administered by the South Carolina Parks Recreation and Tourism.

RR Crossings - Designed to identify deficient rail-highway grade crossings and upgrade warning devices when warranted. In order to maximize benefits the Department places all the public crossings in the state on a priority list for upgrades. Various factors are considered in this process such as train speed, train and traffic volumes, existing warning at the crossing, number of tracks, crossing alignment, sight distance, and school bus activity and accident history.

Planning Program - Metro Planning/State Planning & Research (SPR)- Funding for Metropolitan Planning Organizations (MPOs) and SCDOT for eligible planning related projects and activities.

State Infrastructure Bank (SIB) Payment – Provides state funding for significant transportation projects. The State Infrastructure Bank was establish by the South Carolina General Assembly in 1997 to select and assist in financing major qualified projects by providing loans and other financial assistance.



Preventative Maintenance & Operations - Consists of asset management contracts, bridge inspections, bridge preventative maintenance and repair, guardrail and cable rail, signals, signing and marking, and the incident responder program.

Federal Transit Administration (FTA) Mass Transit funding program references are identified in the STIP for each project:

Section 5305(d): Metropolitan Planning Program Flexed to combine with FHWA/PL program - planning

Section 5305(e): State Planning and Research Program (20% match planning)

Section 5307: Urbanized Area Formula Program (20% match capital, 50% match operating)

<u>Section 5310:</u> Enhanced Mobility of Seniors and Individuals with Disabilities Program (20% match – capital, 50% match operating)

Section 5311: Formula Grants for Rural Areas Program (20% match administrative & capital, 50% match operating)

Section 5311(b)(3): Rural Transit Assistance Program (no match required, statewide training & technical assistance only)

Section 5311(c)(2): Appalachian Development Public Transportation Assistance Program (20% match administrative & capital, 50% match operating for FTA-identified Appalachian Regions)

Section 5339: Bus and Bus Facilities Formula Program (20% match – capital only)

STIP Terms

3C Planning Process (Continuing, Comprehensive, and Cooperative)

A transportation planning process, which makes the area eligible to receive federal highway and transit funding, includes two major required products – a regional transportation plan, with at least a 20-year planning horizon, and a transportation improvement program, a shorter-term schedule of active projects.

Federal Highway Administration (FHWA)

The agency of the USDOT that administers the federal program of financial assistance to state departments of transportation. The Eastern Federal Lands Division (EFLHD) develops transportation projects within Federal Lands. The website, https://flh. fhwa.dot.gov/ programs/flap/sc/, references projects that have been identified by the EFLHD.

Federal Transit Administration (FTA)

The agency of the USDOT that administers financial assistance to public transit.

Intelligent Transportation Systems (ITS)

Technology to better manage traffic and transit resources, increase the capacity capabilities of existing highways and enhance safety.

Moving Ahead for Progress in the 21st Century (MAP-21)

Provides federal funds for surface transportation programs nationally at over \$105 billion for fiscal years (FY) 2013 and 2014. MAP-21 was enacted in 2005.

Fixing America's Surface Transportation Act (FAST Act)

Provides federal funds for surface transportation programs nationally at over \$305 Billion for fiscal years (FY) 2016 through 2020. The FAST Act was the first federal law in over a decade to provide long-term funding certainty for surface transportation infrastructure planning and investment. Congress has granted an extension of the FAST ACT funding and provisions from FY2020 to all of FY2021, including contract authority formula apportionments to states.

National Highway System (NHS)

Created by federal transportation legislation in 1991 (ISTEA) the "National Highway System" consisting of the interstate highway system and other primary highways. The NHS funding category has been established to support improvement projects on the network.

State Implementation Program (SIP)

A plan produced by the state environmental agency and mandated by the Clean Air Act to monitor, control, maintain, and enforce compliance with the national air quality standards. The SIP provide air quality thresholds that must be considered during the long-range transportation planning process for non-attainment areas.

Transportation Improvement Program (TIP)

A document prepared by a metropolitan planning organization that lists federally funded projects and other projects of regional significance within their planning area over a minimum of four years.

Transportation Management Areas (TMA)

Urbanized areas with a population over 200,000 (as determined by the latest decennial census)

STIP Interpretation

Readers will note that project information is shown by county location. To assist readers with interpreting the project information tables, a key is provided below. The key defines several terms used frequently throughout the STIP. It should also be noted that the amounts shown in this document represent funding in thousands.

<u>Rank</u>

T I P

Project rankings are based on the respective category/program. The following abbreviations are used to distinguish project priorities by Phase of Work, COG/MPO, Program Category and Federal Program:

STIP Acronyms

Phase of Work Definitions:

- P: Engineering design and environmental analysis
- R: Right-of-Way acquisition
- C: Construction
- AD: Administration

- CA: Capital
- FC: Transit Facility Construction
- VA: Transit Vehicle Acquisition
- PS: Transit Purchase of Service
- **OP:** Operations

<u>COGs</u>

<u>MPOs</u>

ARTS:

Appalachian
Berkeley Charleston Dorchester
Catawba
Central Midlands
Lowcountry
Lower Savannah
Pee Dee
Santee Lynches
Upper Savannah
Waccamaw

Program Category:

Bridge CMAQ Federal Lands Freight Interstate Pavement & Reconstruction Planning RR Crossing Safety System Upgrade SIB TA CHATS: Charleston Council of Governments
COATS: Central Midlands Council of Government
FLATS: Florence County Planning Department
GPATS: Greenville County Planning Commission
GSATS: Waccamaw Planning & Development Council
LATS: Lowcountry Planning Department
RFATS: Rock Hill Planning Department
Spartanburg County Planning Department
SUATS: Sumter County Planning Department

ANATS: Anderson County Planning & Development

Aiken County Planning & Development

Federal Program:

	NHPP - National Highway Performance Program						
	STBGP - Surface Transportation Block Gant Program						
ds	CMAQ - Congestion Mitigation and Air Quality Program						
	SPR - State Planning and Research Program						
Reconstruction	PL - Metropolitan Planning Program						
	Program Safety - Safety						
5	TA - Transportation Alternatives Program						

STIP Amendments and Corrections

The STIP is a living document and requires modifications as project information changes. Modifications are defined as Amendments and Corrections:

Amendments

STIP amendments are major updates that require public participation, SCDOT Commission approval, re-demonstration of fiscal constraint or conformity determination (for non-exempt projects in non-attainment or maintenance areas). List of defined amendments:

- Addition or deletion of a federal project
- Inclusion of a new phase of work receiving federal funds
- Major change in project cost, shifting a phase of work, design concept, or scope

<u>Corrections</u>

STIP corrections are minor updates that do not require public participation or SCDOT Commission approval, does not require re-demonstration of fiscal constraint, or conformity determination (in non-attainment or maintenance areas). List here as above from directive:

- Minor changes to project phase or cost;
- Minor changes to funding sources of previously included projects
- Shifting of schedules by phase of work within the STIP Window

The coordination process provides details categorizing project modification and changes to the STIP. The administrative and coordination process is described here:

STIP Approvals & Amendments

https://www.scdot.org/inside/pdf/Planning/STIP_ProcessDirective.pdf

<section-header><section-header><section-header><section-header><section-header><section-header><section-header><section-header><section-header><section-header><section-header><section-header><section-header><section-header><section-header>

STIP Fiscal Constraint

SCDOT uses AC as a highway financing tool that allows projects to be built earlier than they would under normal federal funding constraints.

The SCDOT has developed two methods for utilization of AC in the STIP: Financial AC and Project AC. Financial AC is used as a highway financing tool enabling programming levels to exceed the federal apportionment budget. The additional programming capacity is important to balance the variability in project delivery that can routinely occur during all phases of project development, with a sufficient number and value of projects to efficiently meet the federal obligation limitation requirements on an annual basis. Financial AC represents the commitment of state funds to satisfy the programming levels exceeding available federal funding in a given year. An authorization as AC allows for a project to be undertaken with state or local funds, while maintaining eligibility to convert the project to federal aid in the future. In addition, Financial AC is used to demonstrate fiscal constraint, which reflects the ability to adequately fund and deliver the Federal-Aid Program in South Carolina.

Financial AC represents a large group of projects with many variables and for this reason they are shown as an aggregate estimate of both the AC incurred and converted for each fiscal year. Financial AC is shown in conjunction with the STIP Highway Summary Table. As an example in the table below, in the fiscal years that the total planned value of projects exceeds the total apportioned budget, Financial AC is used as the delta. A subsequent AC Conversion reflects the conversion of state funds to federal funds over a three year schedule. The converted AC and the total planned value are considered the total financial commitment for the fiscal year. The use of Financial AC translates to a zero balance and overall fiscal constraint of the STIP.

Total Apportioned	\$764,843	\$761,200	\$764,743	\$764,743	\$764,743	\$764,743
Total Planned	\$869,326	\$919,043	\$1,028,623	\$828,906	\$782,797	\$785,503
Advanced Construction Conversion				\$8,069	\$32,147	\$48,880
Advanced Construction			\$24,208	\$72,232	\$50,201	\$69,640
Balance	\$250,417	\$180,776	\$0	\$0	\$0	\$0

Project AC is used for larger projects and is typically associated with the construction phase. Project AC is shown in the STIP for individual projects with phases of work equal to or greater than \$50 million. Project AC allows for an efficient use of federal obligation limitation on larger projects by metering the use of federal funds as the project incurs expenditures.

As an example in the table below, a STIP entry for Project AC references the source of budget for the phase of work as AC, in addition to a nominal federal obligation in the first year to correspond with anticipated expenditures as the project begins. The conversion of Project AC to federal funds is done equally over three years to again correspond with a schedule of anticipated expenditures. Project AC is noted on and individual project basis within the STIP. The converted Project AC amounts are included in the sum of the planned value to capture the cost of the project, see example in table below. A summary of all Project AC and Project AC Conversions is also shown in conjunction with the STIP Highway Summary Table.

Example of Project AC

Phases	Program Category	Program	Fund	ACC	2021	2022	2023	2024	2025
Preliminary Engineering	Bridges	Interstate/NHS	*NHP		0	0	0		
Construction	Bridges	Interstate/NHS	AC		128,952,160	0	0	0	
Construction	Bridges	Interstate/NHS	*NHP	Ø	0	42,984,053	42,984,053	42,984,053	0
Construction	Bridges	Interstate/NHS	*NHP		10,000,000	0	0	0	

Project Interpretation

Readers will note that project information is interpreting the project information tables, a key is provided below. The key defines several terms used frequently throughout the STIP. It should also be noted that the amounts shown in this document represent funding in thousands.

			County P	rojects Su		eport – 0 21-2027	eorgeto	wn Coun	Y.			
E .			Andrews	s Bypass / (P		ject: S 521 Norti	h of Andrew	vs to SC 41				
Rank	COG/MPO	Program Category	Program	Federal Program	FY 2021 Planned	FY 2022 Planned	FY 2023 Planned	FY 2024 Planned	FY 2025 Planned	FY 2026 Planned	FY 2027 Planned	STIP Cost (2021- 2027)
		System Upgrade – Rural	Waccamaw	AC		\$24,000 CON		10				\$24,000
2013-1 W	Waccamaw	System Upgrade – Rural	Waccamaw	STBGP		\$12,000 CON	\$12,000 CON (ACC)	\$12,000 CON (ACC)				\$36,000
						ject: ver Road						
-		Program	10.0.1	Federal	FY 2021	FY 2022	FY 2023	FY 2024	FY 2025	FY 2026	FY 2027	STIP Cost
Rank	COG/MPO	Category	Program	Program	Planned	Planned	Planned	Planned	Planned	Planned	Planned	(2021- 2027)
2013-27	GSATS	System Upgrade – Urban	GSATS	STBGP	\$450 RW				\$4,100 CON			\$4,550
6				Geor	Pro getown Cor	ject: unty Pavem	ents*					- 1
Rank	COG/MPO	Program Category	Program	Federal Program	FY 2021 Planned	FY 2022 Planned	FY 2023 Planned	FY 2024 Planned	FY 2025 Planned	FY 2026 Planned	FY 2027 Planned	STIP Cost (2021- 2027)
		Pavements	FA Secondaries	SEP	\$1,553 CON	\$2,174 CON	\$2,174 CON	\$2,174 CON	\$2,174 CON	\$2,174 CON	\$2,174 CON	\$14,597
	Waccamaw	Pavements	Non-FA Secondaries	MTN	\$779 CON	\$779 CON	\$779 CON	\$779 CON	\$779 CON	\$779 CON	\$779 CON	\$5,453
	/ GSATS	Pavements	Non-FA Secondaries	SFP	\$552 CON	\$552 CON	\$552 CON	\$552 CON	\$552 CON	\$552 CON	\$552 CON	\$3,864
	h-e-f	Pavements	Non-NHS Primary	SFP	\$1,797 CON	\$2,310 CON	\$3,080 CON	\$3,080 CON	\$3,080 CON	\$3,080 CON	\$3,080 CON	\$19,507
				Riverw	Pro bod Drive &	ject: Old Kings I	Highway	-			_	
Rank	COG/MPO	Program Category	Program	Federal Program	FY 2021 Planned	FY 2022 Planned	FY 2023 Planned	FY 2024 Planned	FY 2025 Planned	FY 2026 Planned	FY 2027 Planned	STIP Cost (2021- 2027)
121	GSATS	System Upgrade – Urban	GSATS	STBGP	\$325 RW		\$4,000 CON					\$4,325
		X 64 -	ahawk Street) B	ridge Replac		ject: Tributary (to Boser Sw	amp in Ger	reetown	ounty		-
Rank	COG/MPO	Program Category	Program	Federal Program	FY 2021 Planned	FY 2022 Planned	FY 2023 Planned	FY 2024 Planned	FY 2025 Planned	FY 2026 Planned	FY 2027 Planned	STIP Cost (2021- 2027)
2014-1	Waccamaw	Bridges	Off-System	STBGP	\$965			1.000				\$965

Project: Identifies the improvement with a project name and description Rank: Project priority based on Program Category COG/MPO: Identifies what study boundary the improvement is located. MPO's are located in the urban portions of the state while COG regions encompass the regions outside MPO boundaries

MPO boundaries Program Category: Identifies the state program to develop/complete the project Program: Identifies the sub-cotegory program describing the nature or the region of the work to be completed Federal Program: Identifies the federal program to develop/complete the project FY 2021 – FY 2027 Planned: Identifies the fiscal year phones of work planned. Cost are shown in 1,000's (including local and federal) STIP Cost: Identifies the total (federal portion plus match) amount of funds in the 7-year STIP



South Carolina Department of Transportation 955 Park Street, P.O. Box 191 Columbia, SC 29201

Statewide Transportation Improvement Program Fiscal Years 2021 - 2027

11/10/2020 6:13 PM Page 1 of 2

Highway Funding Summary STIP 2021-2027

Chapman				2021		2022		2023		2024		2025		2026		2027		Totals	
Image Image <t< th=""><th>Program Category</th><th>Funding Category</th><th>Apportioned</th><th></th><th>Apportioned</th><th>Planned</th><th></th><th></th><th>Apportioned</th><th></th><th></th><th></th><th></th><th></th><th>Apportioned</th><th>Planned</th><th>Apportioned</th><th>Planned</th><th>Difference</th></t<>	Program Category	Funding Category	Apportioned		Apportioned	Planned			Apportioned						Apportioned	Planned	Apportioned	Planned	Difference
Image Image <t< th=""><th>Bridges</th><th>NHP</th><th></th><th>119,677</th><th></th><th>161,595</th><th></th><th>207,123</th><th></th><th>166,065</th><th></th><th>93,196</th><th></th><th></th><th></th><th></th><th></th><th>747,656</th><th></th></t<>	Bridges	NHP		119,677		161,595		207,123		166,065		93,196						747,656	
<table-container> Image <t< th=""><th></th><th>SFP</th><th></th><th></th><th></th><th>17,609</th><th></th><th></th><th></th><th></th><th></th><th></th><th></th><th></th><th></th><th></th><th></th><th>17,609</th><th></th></t<></table-container>		SFP				17,609												17,609	
Chapman		STBGP		101,001		48,134		64,557		68,710		28,055		17,800				328,257	
Image: state			145,004	220,678	135,004	227,338	135,004	271,680	135,004	234,775	135,004	121,251	135,004	17,800	135,004		955,028	1,093,522	-138,494
<table-container> Image <t< th=""><th>C Program</th><th>стс</th><th></th><th>1,705</th><th></th><th>300</th><th></th><th></th><th></th><th></th><th></th><th></th><th></th><th></th><th></th><th></th><th></th><th>2,005</th><th></th></t<></table-container>	C Program	стс		1,705		300												2,005	
And And <th></th> <th>OAF</th> <th></th> <th>247</th> <th></th> <th>247</th> <th></th>		OAF		247														247	
Image: state of the			1,952	1,952	300	300											2,252	2,252	0
Image Image <th< th=""><th>CMAQ</th><th>CAQ</th><th></th><th>21,983</th><th></th><th>9,950</th><th></th><th></th><th></th><th></th><th></th><th></th><th></th><th></th><th></th><th></th><th></th><th>31,933</th><th></th></th<>	CMAQ	CAQ		21,983		9,950												31,933	
13.00 13.00 <th< th=""><th></th><th></th><th>12,558</th><th>21,983</th><th>12,558</th><th>9,950</th><th>12,558</th><th></th><th>12,558</th><th></th><th>12,558</th><th></th><th>12,558</th><th></th><th>12,558</th><th></th><th>87,906</th><th>31,933</th><th>55,973</th></th<>			12,558	21,983	12,558	9,950	12,558		12,558		12,558		12,558		12,558		87,906	31,933	55,973
Parenerise MTM Idd Mdd	Enhancement	ENH		13,821		425												14,246	
Implementation Impleme			13,820	13,821	425	425											14,245	14,246	-1
FP A	Pavements	MTN		48,000		48,000		48,000		48,000		48,000		48,000		48,000		336,000	
Image: state		NHP		296,045		150,000		150,000		150,000		150,000		150,000		150,000		1,196,045	
Planing Planing <t< th=""><th></th><th>SFP</th><th></th><th>366,200</th><th></th><th>444,000</th><th></th><th>504,000</th><th></th><th>504,000</th><th></th><th>504,000</th><th></th><th>504,000</th><th></th><th>504,000</th><th></th><th>3,330,200</th><th></th></t<>		SFP		366,200		444,000		504,000		504,000		504,000		504,000		504,000		3,330,200	
And And <th></th> <th></th> <th>562,000</th> <th>710,245</th> <th>642,000</th> <th>642,000</th> <th>702,000</th> <th>4,714,000</th> <th>4,862,245</th> <th>-148,245</th>			562,000	710,245	642,000	642,000	702,000	702,000	702,000	702,000	702,000	702,000	702,000	702,000	702,000	702,000	4,714,000	4,862,245	-148,245
Image Image <t< th=""><th>Planning</th><th>PL</th><th></th><th>4,247</th><th></th><th>4,247</th><th></th><th>4,247</th><th></th><th>4,247</th><th></th><th>4,247</th><th></th><th>4,247</th><th></th><th>4,247</th><th></th><th>29,729</th><th></th></t<>	Planning	PL		4,247		4,247		4,247		4,247		4,247		4,247		4,247		29,729	
Prevention Normal and anti-antical bias Normal and antical bias Normal antical bias <th></th> <th>SPR</th> <th></th> <th>17,098</th> <th></th> <th>119,686</th> <th></th>		SPR		17,098		17,098		17,098		17,098		17,098		17,098		17,098		119,686	
Name Image Image <thi< th=""><th></th><th></th><th>21,345</th><th>21,345</th><th>21,345</th><th>21,345</th><th>21,345</th><th>21,345</th><th>21,345</th><th>21,345</th><th>21,345</th><th>21,345</th><th>21,345</th><th>21,345</th><th>21,345</th><th>21,345</th><th>149,415</th><th>149,415</th><th>0</th></thi<>			21,345	21,345	21,345	21,345	21,345	21,345	21,345	21,345	21,345	21,345	21,345	21,345	21,345	21,345	149,415	149,415	0
Operations567,597567,597560,047580,047559,492559,492558,931558,931558,940557,920557,720557,721557,214537,2143,939,4373,939,4370SafetyHSP050,037052,03700 <th></th> <th>STF</th> <th></th> <th>567,597</th> <th></th> <th>580,047</th> <th></th> <th>559,492</th> <th></th> <th>558,931</th> <th></th> <th>558,364</th> <th></th> <th>557,792</th> <th></th> <th>557,214</th> <th></th> <th>3,939,437</th> <th></th>		STF		567,597		580,047		559,492		558,931		558,364		557,792		557,214		3,939,437	
APP APP <th></th> <th></th> <th>567,597</th> <th>567,597</th> <th>580,047</th> <th>580,047</th> <th>559,492</th> <th>559,492</th> <th>558,931</th> <th>558,931</th> <th>558,364</th> <th>558,364</th> <th>557,792</th> <th>557,792</th> <th>557,214</th> <th>557,214</th> <th>3,939,437</th> <th>3,939,437</th> <th>0</th>			567,597	567,597	580,047	580,047	559,492	559,492	558,931	558,931	558,364	558,364	557,792	557,792	557,214	557,214	3,939,437	3,939,437	0
And And <th>Safety</th> <th>HSP</th> <th></th> <th>50,937</th> <th></th> <th>52,500</th> <th></th> <th>23,050</th> <th></th> <th></th> <th></th> <th></th> <th></th> <th></th> <th></th> <th></th> <th></th> <th>126,487</th> <th></th>	Safety	HSP		50,937		52,500		23,050										126,487	
NHP 332,555 41,664 41,674 41,771 42,038 42,038 41,784 41,784 299,522		RHP		4,764		4,764		4,764		4,764		4,764		4,764		4,648		33,232	
SIB Payments NHP 49,663 49,663 41,864 41,064 40,403 41,999 41,999 41,771 42,038 41,784 41,784 299,522<		SFP		50,000		50,000		50,000		50,000		50,000		50,000		50,000		350,000	
System Upgrade Interstate 449,663 49,663 41,864 41,864 40,403 41,999 41,999 41,771 42,038 42,038 41,784 41,784 299,522 299,523 299,523 299,523 299,523 299,523 299,523 299,523 299,523 299,523 299,523			115,597	105,701	115,597	107,264	115,597	77,814	115,597	54,764	115,597	54,764	115,597	54,764	115,597	54,648	809,179	509,719	299,460
System Upgrade Interstate NHP 332,555 224,914 318,41 427,41 406,050 511,491 473,609 2,694,443 STF Image: Structure Interstate Image: St	SIB Payments	NHP		49,663		41,864		40,403		41,999		41,771		42,038		41,784		299,522	
Interstate Image: Constraint of the constrai			49,663	49,663	41,864	41,864	40,403	40,403	41,999	41,999	41,771	41,771	42,038	42,038	41,784	41,784	299,522	299,522	0
STF 8,600 8,600 11,225 2,357 8,600 11,225 11,225 2,357 11,225		NHP		332,555		224,914		318,414		427,410		406,050		511,491		473,609		2,694,443	
		STF						8,600		8,600								17,200	
418,643 343,780 332,555 227,271 341,729 327,014 455,629 436,010 458,179 406,050 461,229 511,491 463,079 473,609 2,931,043 2,725,225 205,818		Debt Service		11,225		2,357												13,582	
			418,643	343,780	332,555	227,271	341,729	327,014	455,629	436,010	458,179	406,050	461,229	511,491	463,079	473,609	2,931,043	2,725,225	205,818



Dollar amounts are reported in 1000's.

Highway Funding Summary STIP 2021-2027

														5 2027				
Program Category		Apportioned															Planned	
System Upgrade - Rural	STBGP		28,527		56,614		21,639		29,834		8,886		10,395		3,188		159,083	
	Debt Service		8,990		3,438												12,428	
		45,007	37,517	45,007	60,052	45,007	21,639	45,007	29,834	45,007	8,886	45,007	10,395	45,007	3,188	315,049	171,511	143,538
System Upgrade - Urban	NHP				3,000												3,000	
	STBGP		130,115		69,321		93,741		57,672		29,355		13,250		85,150		478,604	
	Debt Service		15,219		4,462												19,681	
		92,993	145,334	92,993	76,783	92,993	93,741	92,993	57,672	92,993	29,355	92,993	13,250	92,993	85,150	650,951	501,285	149,666
Transportation Alternatives	ТАР		10,972		10,972		11,472		10,972		10,972		10,972		10,972		77,304	
		10,972	10,972	10,972	10,972	10,972	11,472	10,972	10,972	10,972	10,972	10,972	10,972	10,972	10,972	76,804	77,304	-500
Highway Subtotal		2,088,257	2,250,588	2,061,773	2,005,611	2,108,206	2,126,600	2,223,141	2,148,302	2,224,896	1,954,758	2,227,641	1,941,847	2,228,659	1,949,910	15,162,573	14,377,616	784,957

Beginning Year Unobligated Balance	356,205*	193,874	250,036	231,642	306,481	576,619	862,413
Total Apportioned	2,088,257	2,061,773	2,108,206	2,223,141	2,224,896	2,227,641	2,228,659
Total Planned	2,250,588	2,005,611	2,126,600	2,148,302	1,954,758	1,941,847	1,949,910
Advanced Construction Conversion							
Advanced Constuction							
Balance	193,874	250,036	231,642	306,481	576,619	862,413	1,141,162

* Adjusted to reflect Federal Management Information System (FMIS) unobligated balance

i moj anoviĝated balance													
Project AC	370,808	102,262	156,947	368,647	774,863		714,500						
Project AC Conversion	404,376	252,369	385,865	473,259	420,792	527,108	463,559						



Dollar amounts are reported in 1000's.

11/10/2020 6:13 PM Page 2 of 2

Bridges Program Summary STIP 2021-2027

Program	2021 Planned	2022 Planned	2023 Planned	2024 Planned	2025 Planned	2026 Planned	2027 Planned	STIP Cost (2021-2027)	Remaining Cost (2028+)
FA Non-NHS	\$55,091	\$12,224	\$40,479	\$20,598	\$6,400			\$134,792	\$0
Interstate/NHS	\$119,677 \$128,952 (AC)	\$179,204	\$207,123	\$166,065	\$93,196			\$765,266	so
Off-System	\$45,910	\$35,910	\$24,078	\$48,112	\$21,655	\$17,800		\$193,465	\$1,500
Bridges Subtotal	\$220,678	\$227,339	\$271,681	\$234,774	\$121,251	\$17,800	\$0	\$1,093,523	\$1,500

	2021	2022	2023	2024	2025	2026	2027	STIP Cost (2021-2027)	Remaining Cost (2028+)
Total Apportioned (+)	\$145,004	\$135,004	\$135,004	\$135,004	\$135,004	\$135,004	\$135,004	\$955,028	
Total Planned (-)	\$220,678	\$227,338	\$271,680	\$234,775	\$121,251	\$17,800		\$1,093,522	\$1,500
Difference	(\$75,674)	(\$92,334)	(\$136,676)	(\$99,771)	\$13,753	\$117,204	\$135,004	(\$138,494)	(\$1,500)

Total Planned Breakdown

Planned Projects	\$204,004	\$167,680	\$212,022	\$191,791	\$121,251	\$17,800	\$914,549	\$1,500
Planned Project AC	\$128,952						\$128,952	
Planned Project AC Conversion	\$16,674	\$59,658	\$59,658	\$42,984			\$178,974	



Dollar amounts are reported in 1000's.

CMAQ Program Summary STIP 2021-2027

Program	2021 Planned	2022 Planned	2023 Planned	2024 Planned	2025 Planned	2026 Planned	2027 Planned	STIP Cost (2021-2027)
Mandatory	\$12,033							\$12,033
Non-Mandatory	\$9,950	\$9,950						\$19,900
CMAQ Subtotal	\$21,983	\$9,950	\$0	\$0	\$0	\$0	\$0	\$31,933

	2021	2022	2023	2024	2025	2026	2027	STIP Cost (2021-2027)
Total Apportioned (+)	\$12,558	\$12,558	\$12,558	\$12,558	\$12,558	\$12,558	\$12,558	\$87,906
Total Planned (-)	\$21,983	\$9,950						\$31,933
Difference	(\$9,425)	\$2,608	\$12,558	\$12,558	\$12,558	\$12,558	\$12,558	\$55,973

Total Planned Breakdown

Planned Projects	\$21,983	\$9,950			\$31,933
Planned Project AC					
Planned Project AC Conversion					



Dollar amounts are reported in 1000's.

11/10/2020 6:13 PM Page 1 of 5

		2021									
				Total Planned	i						
Program	Balance	Apportioned	Planned	Debt Service	Advancement	Payback					
Appalachian	\$21,296	\$7,579	\$6,050	\$1,765							
BCD	\$3,434	\$2,181									
Catawba	\$2,909	\$4,903	\$5,257	\$1,521		\$731					
Central Midlands	\$18,368	\$2,884	\$7,500								
Lowcountry	\$0	\$2,688		\$112		\$2,576					
Lower Savannah	\$12,320	\$5,489	\$6,270	\$1,453		\$4,036					
Pee Dee	\$5,853	\$6,622	\$500	\$1,437							
Santee Lynches	\$11,844	\$3,209	\$2,500	\$583							
Upper Savannah	\$0	\$6,263		\$1,524		\$4,739					
Waccamaw	\$20,887	\$3,188	\$450	\$597							
System Upgrade - Rural Subtotal	\$96,911	\$45,006	\$28,527	\$8,992		\$12,082					



11/10/2020 6:13 PM Page 2 of 5

				2022				2023					
				Total Planned	i				Total Planned				
Program	Balance	Apportioned	Planned	Debt Service	Advancement	Payback	Balance	Apportioned	Planned	Debt Service	Advancement	Payback	
Appalachian	\$21,060	\$7,579	\$24,200				\$4,439	\$7,579	\$4,700				
BCD	\$5,615	\$2,181	\$6,459				\$1,337	\$2,181	\$939				
Catawba	\$303	\$4,903	\$4,105	\$575			\$526	\$4,903					
Central Midlands	\$13,752	\$2,884					\$16,636	\$2,884					
Lowcountry	\$0	\$2,688		\$42		\$2,646	\$0	\$2,688				\$459	
Lower Savannah	\$6,050	\$5,489	\$1,150	\$770		\$2,273	\$7,346	\$5,489	\$4,000				
Pee Dee	\$10,538	\$6,622	\$6,800	\$267			\$10,093	\$6,622					
Santee Lynches	\$11,970	\$3,209	\$1,400	\$513	\$2,670		\$15,936	\$3,209					
Upper Savannah	\$0	\$6,263		\$832		\$5,431	\$0	\$6,263				\$3,781	
Waccamaw	\$23,028	\$3,188	\$12,500 \$24,000 (AC)	\$439			\$13,277	\$3,188	\$12,000				
System Upgrade - Rural Subtotal	\$92,316	\$45,006	\$56,614	\$3,438	\$2,670	\$10,350	\$69,590	\$45,006	\$21,639			\$4,240	



11/10/2020 6:13 PM Page 3 of 5


				2024						2025		
				Total Planne	d				Total Planned		i	
Program	Balance	Apportioned	Planned	Debt Service	Advancement	Payback	Balance	Apportioned	Planned	Debt Service	Advancement	Payback
Appalachian	\$7,318	\$7,579					\$14,897	\$7,579				
BCD	\$2,579	\$2,181	\$1,932				\$2,828	\$2,181	\$1,719			
Catawba	\$5,429	\$4,903					\$10,332	\$4,903				
Central Midlands	\$19,520	\$2,884					\$22,404	\$2,884				
Lowcountry	\$2,229	\$2,688					\$4,917	\$2,688				
Lower Savannah	\$8,835	\$5,489	\$8,735				\$5,589	\$5,489				
Pee Dee	\$16,715	\$6,622					\$23,337	\$6,622				
Santee Lynches	\$19,145	\$3,209	\$7,167 \$14,334 (AC)				\$15,187	\$3,209	\$7,167			
Upper Savannah	\$2,482	\$6,263					\$8,745	\$6,263				
Waccamaw	\$4,465	\$3,188	\$12,000		\$4,347		so	\$3,188				
System Upgrade - Rural Subtotal	\$88,717	\$45,006	\$29,834		\$4,347		\$108,236	\$45,006	\$8,886			



System Upgrade - Rural Program Summary
STIP 2021-2027

11/10/2020 6:13 PM Page 4 of 5

				2026						2027			
				Total Planned	I					Total Planned	I		
Program	Balance	Apportioned	Planned	Debt Service	Advancement	Payback	Balance	Apportioned	Planned	Debt Service	Advancement	Payback	Balance
Appalachian	\$22,476	\$7,579					\$30,055	\$7,579					\$37,634
BCD	\$3,290	\$2,181	\$3,228				\$2,243	\$2,181	\$3,188				\$1,236
Catawba	\$15,235	\$4,903					\$20,138	\$4,903					\$25,041
Central Midlands	\$25,288	\$2,884					\$28,172	\$2,884					\$31,056
Lowcountry	\$7,605	\$2,688					\$10,293	\$2,688					\$12,981
Lower Savannah	\$11,078	\$5,489					\$16,567	\$5,489					\$22,056
Pee Dee	\$29,959	\$6,622					\$36,581	\$6,622					\$43,203
Santee Lynches	\$11,229	\$3,209	\$7,167				\$7,271	\$3,209					\$10,480
Upper Savannah	\$15,008	\$6,263					\$21,271	\$6,263					\$27,534
Waccamaw	\$3,188	\$3,188				\$1,159	\$5,217	\$3,188				\$3,188	\$5,217
System Upgrade - Rural Subtotal	\$144,356	\$45,006	\$10,395			\$1,159	\$177,808	\$45,006	\$3,188			\$3,188	\$216,438



	2021	2022	2023	2024	2025	2026	2027
Beginning Year Unobligated Balance (+)	\$96,911	\$92,316	\$69,590	\$88,717	\$108,236	\$144,356	\$177,808
Total Apportioned (+)	\$45,006	\$45,006	\$45,006	\$45,006	\$45,006	\$45,006	\$45,006
Total Planned (-)	\$28,527	\$56,614	\$21,639	\$29,834	\$8,886	\$10,395	\$3,188
Total Debt Service(-)	\$8,992	\$3,438					
Total Advancement(+)		\$2,670		\$4,347			
Total Payback (-)	\$12,082	\$10,350	\$4,240			\$1,159	\$3,188
Difference	\$92,316	\$69,590	\$88,717	\$108,236	\$144,356	\$177,808	\$216,438
Total Planned Breakdown							
Planned Projects	\$25,027	\$50,285	\$9,639	\$10,667	\$1,719	\$3,228	\$3,188
Planned Project AC		\$24,000		\$14,334			
Planned Project AC Conversion	\$3,500	\$6,329	\$12,000	\$19,167	\$7,167	\$7,167	

Pending Changes Submitted Changes Approved Changes

Dollar amounts are reported in 1000's.

C Program Program Summary STIP 2021-2027

2021 2022 2023 2024 2025 2026 2027 STIP Cost Program Planned Planned Planned Planned Planned Planned Planned (2021-2027) C Program \$1,952 \$300 \$2,252 \$0 \$0 \$0 \$0 C Program Subtotal \$1,952 \$300 \$0 \$2,252

	2021	2022	2023	2024	2025	2026	2027	STIP Cost (2021-2027)
Total Apportioned (+)	\$1,952	\$300						\$2,252
Total Planned (-)	\$1,952	\$300						\$2,252
Difference	\$0	\$0						\$0

Total Planned Breakdown

Planned Projects	\$1,952	\$300			\$2,252
Planned Project AC					
Planned Project AC Conversion					



Dollar amounts are reported in 1000's.

Enhancement Program Summary STIP 2021-2027

2021 2022 2023 2024 2025 2026 2027 STIP Cost Program Planned Planned Planned Planned Planned Planned (2021-2027) Planned Bicycle & Pedestrian \$425 \$425 MPO \$13,771 \$13,771 Rural \$50 \$50 \$13,821 \$425 \$0 \$0 \$0 \$0 \$0 Enhancement Subtotal \$14,246

	2021	2022	2023	2024	2025	2026	2027	STIP Cost (2021-2027)
Total Apportioned (+)	\$13,820	\$425						\$14,245
Total Planned (-)	\$13,821	\$425						\$14,246
Difference	(\$1)	\$0						(\$1)

Total Planned Breakdown

Planned Projects	\$13,821	\$425			\$14,246
Planned Project AC					
Planned Project AC Conversion					



Dollar amounts are reported in 1000's.

Federal Lands Program Summary STIP 2021-2027

2021 2022 2023 2024 2025 2026 2027 STIP Cost Program Planned Planned Planned Planned Planned (2021-2027) Planned Planned Federal Lands \$956 \$956 \$956 \$0 \$0 \$0 \$0 \$0 \$0 \$956 Federal Lands Subtotal

	2021	2022	2023	2024	2025	2026	2027	STIP Cost (2021-2027)
Total Apportioned (+)								
Total Planned (-)	\$956							\$956
Difference	(\$956)							(\$956)

Total Planned Breakdown

Planned Projects	\$956				\$956
Planned Project AC					
Planned Project AC Conversion					



Dollar amounts are reported in 1000's.

Local Program Summary STIP 2021-2027

2022 2023 2024 2026 STIP Cost 2021 2025 2027 Program (2021-2027) Planned Planned Planned Planned Planned Planned Planned Beaufort Sales Tax \$204,880 \$204,880 City of Rock Hill \$1,000 \$1,000 стс \$1,828 \$9 \$1,837 Dorchester Sales Tax \$2,193 \$2,193 Horry Sales Tax \$45,000 \$171,300 \$11,400 \$69,100 \$160,000 \$456,800 Local \$79,358 \$68,705 \$67,260 \$215,323 Panthers, LLC \$8,000 \$8,000 **Richland Sales Tax** \$4,000 \$4,000 State Commerce \$21,500 \$21,500 Sumter Sales Tax \$684 \$684 \$1,368 Local Subtotal \$161,370 \$242,891 \$78,660 \$273,980 \$160,000 \$0 \$0 \$916,901

	2021	2022	2023	2024	2025	2026	2027	STIP Cost (2021-2027)
Total Apportioned (+)								
Total Planned (-)	\$161,370	\$242,891	\$78,660	\$273,980	\$160,000			\$916,901
Difference	(\$161,370)	(\$242,891)	(\$78,660)	(\$273,980)	(\$160,000)			(\$916,901)

Total Planned Breakdown

Planned Projects	\$161,370	\$242,891	\$78,660	\$273,980	\$160,000		\$916,901
Planned Project AC							
Planned Project AC Conversion							



Dollar amounts are reported in 1000's.

11/10/2020 6:14 PM Page 1 of 5

				2021		
				Total Planned	1	
Program	Balance	Apportioned	Planned	Debt Service	Advancement	Payback
ANATS	\$5,775	\$2,815	\$7,675	\$640		\$902
ARTS	\$20,200	\$3,594	\$21,450			\$2,344
CHATS	\$38,959	\$19,026	\$35,255 \$24,000 (AC)	\$3,990		
COATS	\$37,129	\$19,200	\$21,482 \$29,564 (AC)	\$3,404		
FLATS	\$0	\$3,107	\$125	\$708		\$937
GPATS	\$14,915	\$18,078	\$11,290	\$2,407		
GSATS	\$5,221	\$7,600	\$3,725			
LATS	\$7,310	\$4,625		\$1,007	\$2,819	
RFATS	\$15,711	\$6,035	\$10,343	\$845		
SPATS	\$14,731	\$6,376	\$18,770	\$1,479	\$3,417	
SUATS	\$3,293	\$2,536		\$740		
System Upgrade - Urban Subtotal	\$163,244	\$92,992	\$130,115	\$15,220	\$6,236	\$4,183



11/10/2020 6:14 PM Page 2 of 5

				2022						2023		
				Total Planned	i					Total Planner	t	
Program	Balance	Apportioned	Planned	Debt Service	Advancement	Payback	Balance	Apportioned	Planned	Debt Service	Advancement	Payback
ANATS	(\$627)	\$2,815	\$2,850				(\$662)	\$2,815				
ARTS	\$0	\$3,594				\$2,930	\$664	\$3,594				
CHATS	\$18,740	\$19,026	\$14,256	\$922			\$22,588	\$19,026	\$29,154			
COATS	\$31,443	\$19,200	\$30,957 \$24,525 (AC)	\$1,284			\$18,402	\$19,200	\$22,957			
FLATS	\$1,337	\$3,107		\$477		\$4,092	(\$125)	\$3,107				\$3,107
GPATS	\$19,296	\$18,078	\$11,200 \$28,350 (AC)	\$420			\$25,754	\$18,078	\$15,950 \$10,000 (AC)			
GSATS	\$9,096	\$7,600	\$8,738 \$7,500 (AC)				\$7,958	\$7,600	\$11,500			
LATS	\$13,747	\$4,625		\$378		\$2,819	\$15,175	\$4,625				
RFATS	\$10,558	\$6,035	\$17,887 (AC)	\$180			\$16,413	\$6,035	\$12,000			
SPATS	\$4,275	\$6,376	\$4,320	\$519		\$2,107	\$3,705	\$6,376	\$2,180			
SUATS	\$5,089	\$2,536		\$281			\$7,344	\$2,536				
System Upgrade - Urban Subtotal	\$112,954	\$92,992	\$72,321	\$4,461		\$11,948	\$117,216	\$92,992	\$93,741			\$3,107



11/10/2020 6:14 PM Page 3 of 5

				2024						2025		
				Total Planne	i					Total Planned	i	
Program	Balance	Apportioned	Planned	Debt Service	Advancement	Payback	Balance	Apportioned	Planned	Debt Service	Advancement	Payback
ANATS	\$2,153	\$2,815	\$1,440				\$3,528	\$2,815				
ARTS	\$4,258	\$3,594					\$7,852	\$3,594				
CHATS	\$12,460	\$19,026					\$31,486	\$19,026				
COATS	\$14,645	\$19,200	\$8,175				\$25,670	\$19,200	\$8,175			
FLATS	(\$125)	\$3,107				\$2,881	\$101	\$3,107				
GPATS	\$27,882	\$18,078	\$21,350				\$24,610	\$18,078	\$12,155 \$8,500 (AC)			
GSATS	\$4,058	\$7,600					\$11,658	\$7,600	\$7,575			
LATS	\$19,800	\$4,625					\$24,425	\$4,625				
RFATS	\$10,448	\$6,035	\$17,887		\$1,404		\$0	\$6,035				\$1,404
SPATS	\$7,901	\$6,376	\$8,820				\$5,457	\$6,376	\$1,450			
SUATS	\$9,880	\$2,536					\$12,416	\$2,536				
System Upgrade - Urban Subtotal	\$113,360	\$92,992	\$57,672		\$1,404	\$2,881	\$147,203	\$92,992	\$29,355			\$1,404

Pending Changes
Submitted Changes
Approved Changes

System Upgrade - Urban Program Summary
STIP 2021-2027

11/10/2020 6:14 PM Page 4 of 5

				2026						2027			
				Total Planned	I					Total Planned	I		
Program	Balance	Apportioned	Planned	Debt Service	Advancement	Payback	Balance	Apportioned	Planned	Debt Service	Advancement	Payback	Balance
ANATS	\$6,343	\$2,815					\$9,158	\$2,815	\$1,750				\$10,223
ARTS	\$11,446	\$3,594					\$15,040	\$3,594					\$18,634
CHATS	\$50,512	\$19,026					\$69,538	\$19,026					\$88,564
COATS	\$36,695	\$19,200					\$55,895	\$19,200					\$75,095
FLATS	\$3,208	\$3,107					\$6,315	\$3,107					\$9,422
GPATS	\$30,533	\$18,078	\$8,500				\$40,111	\$18,078	\$76,000				(\$17,811)
GSATS	\$11,683	\$7,600	\$3,350				\$15,933	\$7,600					\$23,533
LATS	\$29,050	\$4,625					\$33,675	\$4,625					\$38,300
RFATS	\$4,631	\$6,035					\$10,666	\$6,035					\$16,701
SPATS	\$10,383	\$6,376	\$1,400				\$15,359	\$6,376	\$7,400				\$14,335
SUATS	\$14,952	\$2,536					\$17,488	\$2,536					\$20,024
System Upgrade - Urban Subtotal	\$209,436	\$92,992	\$13,250				\$289,178	\$92,992	\$85,150				\$297,020



	2021	2022	2023	2024	2025	2026	2027
Beginning Year Unobligated Balance (+)	\$163,244	\$112,954	\$117,216	\$113,360	\$147,203	\$209,436	\$289,178
Total Apportioned (+)	\$92,992	\$92,992	\$92,992	\$92,992	\$92,992	\$92,992	\$92,992
Total Planned (-)	\$130,115	\$72,321	\$93,741	\$57,672	\$29,355	\$13,250	\$85,150
Total Debt Service(-)	\$15,220	\$4,461					
Total Advancement(+)	\$6,236			\$1,404			
Total Payback (-)	\$4,183	\$11,948	\$3,107	\$2,881	\$1,404		
Difference	\$112,954	\$117,216	\$113,360	\$147,203	\$209,436	\$289,178	\$297,020
Total Planned Breakdown							
Planned Projects	\$99,115	\$45,539	\$32,834	\$12,160	\$11,730	\$4,750	\$85,150
Planned Project AC	\$53,564	\$78,262	\$10,000		\$8,500		
Planned Project AC Conversion	\$31,000	\$26,782	\$60,907	\$45,512	\$17,625	\$8,500	

Pending Changes Submitted Changes Approved Changes

Dollar amounts are reported in 1000's.

Other Allocated Funds Program Summary STIP 2021-2027

Program	2021 Planned	2022 Planned	2023 Planned	2024 Planned	2025 Planned	2026 Planned	2027 Planned	STIP Cost (2021-2027)
Appalachian Development	\$584	\$30	\$220					\$834
Appropriation	\$13,250	\$500		\$1,100				\$14,850
Earmark	\$8,250							\$8,250
INFRA	\$34,598							\$34,598
SAFETEA-LU	\$791	\$250		\$2,211				\$3,252
USDOT Build Grant	\$18,150							\$18,150
Other Allocated Funds Subtotal	\$75,623	\$780	\$220	\$3,311	\$0	\$0	\$0	\$79,934

	2021	2022	2023	2024	2025	2026	2027	STIP Cost (2021-2027)
Total Apportioned (+)								
Total Planned (-)	\$75,623	\$780	\$220	\$3,311				\$79,934
Difference	(\$75,623)	(\$780)	(\$220)	(\$3,311)				(\$79,934)

Total Planned Breakdown

Planned Projects	\$75,623	\$780	\$220	\$3,311		\$79,934
Planned Project AC						
Planned Project AC Conversion						



Dollar amounts are reported in 1000's.

Planning Program Summary STIP 2021-2027

Program	2021 Planned	2022 Planned	2023 Planned	2024 Planned	2025 Planned	2026 Planned	2027 Planned	STIP Cost (2021-2027)
Metro PL	\$4,247	\$4,247	\$4,247	\$4,247	\$4,247	\$4,247	\$4,247	\$29,729
Statewide SPR	\$17,098	\$17,098	\$17,098	\$17,098	\$17,098	\$17,098	\$17,098	\$119,686
Planning Subtotal	\$21,345	\$21,345	\$21,345	\$21,345	\$21,345	\$21,345	\$21,345	\$149,415

	2021	2022	2023	2024	2025	2026	2027	STIP Cost (2021-2027)
Total Apportioned (+)	\$21,345	\$21,345	\$21,345	\$21,345	\$21,345	\$21,345	\$21,345	\$149,415
Total Planned (-)	\$21,345	\$21,345	\$21,345	\$21,345	\$21,345	\$21,345	\$21,345	\$149,415
Difference	\$0	\$0	\$0	\$0	\$0	\$0	\$0	\$0

Total Planned Breakdown

Planned Projects	\$21,345	\$21,345	\$21,345	\$21,345	\$21,345	\$21,345	\$21,345	\$149,415
Planned Project AC								
Planned Project AC Conversion								



Dollar amounts are reported in 1000's.

Preventative Maintenance & Operations Program Summary STIP 2021-2027

Program	2021 Planned	2022 Planned	2023 Planned	2024 Planned	2025 Planned	2026 Planned	2027 Planned	STIP Cost (2021-2027)
Bridge Rehab	\$19,250	\$19,250	\$19,250	\$19,250	\$19,250	\$19,250	\$19,250	\$134,750
Guardrail	\$9,000	\$9,000	\$9,000	\$9,000	\$9,000	\$9,000	\$9,000	\$63,000
Operations & Maintenance	\$519,347	\$531,797	\$511,242	\$510,681	\$510,114	\$509,542	\$508,964	\$3,601,687
Signals	\$11,125	\$11,125	\$11,125	\$11,125	\$11,125	\$11,125	\$11,125	\$77,875
Signing & Marking	\$8,875	\$8,875	\$8,875	\$8,875	\$8,875	\$8,875	\$8,875	\$62,125
Preventative Maintenance & Operations Subtotal	\$567,597	\$580,047	\$559,492	\$558,931	\$558,364	\$557,792	\$557,214	\$3,939,437

	2021	2022	2023	2024	2025	2026	2027	STIP Cost (2021-2027)
Total Apportioned (+)	\$567,597	\$580,047	\$559,492	\$558,931	\$558,364	\$557,792	\$557,214	\$3,939,437
Total Planned (-)	\$567,597	\$580,047	\$559,492	\$558,931	\$558,364	\$557,792	\$557,214	\$3,939,437
Difference	\$0	\$0	\$0	\$0	\$0	\$0	\$0	\$0

Total Planned Breakdown

Planned Projects	\$567,597	\$580,047	\$559,492	\$558,931	\$558,364	\$557,792	\$557,214	\$3,939,437
Planned Project AC								
Planned Project AC Conversion								



Dollar amounts are reported in 1000's.

11/10/2020 6:14 PM Page 1 of 1

Pavements Program Summary STIP 2021-2027

Program	2021 Planned	2022 Planned	2023 Planned	2024 Planned	2025 Planned	2026 Planned	2027 Planned	STIP Cost (2021-2027)
FASecondaries	\$100,000	\$140,000	\$140,000	\$140,000	\$140,000	\$140,000	\$140,000	\$940,000
Interstates	\$296,045	\$150,000	\$150,000	\$150,000	\$150,000	\$150,000	\$150,000	\$1,196,045
Non-FA Secondaries	\$82,200	\$82,000	\$82,000	\$82,000	\$82,000	\$82,000	\$82,000	\$574,200
Non-Interstate NHS	\$90,000	\$90,000	\$90,000	\$90,000	\$90,000	\$90,000	\$90,000	\$630,000
Non-NHS Primary	\$142,000	\$180,000	\$240,000	\$240,000	\$240,000	\$240,000	\$240,000	\$1,522,000
Pavements Subtotal	\$710,245	\$642,000	\$702,000	\$702,000	\$702,000	\$702,000	\$702,000	\$4,862,245

	2021	2022	2023	2024	2025	2026	2027	STIP Cost (2021-2027)
Total Apportioned (+)	\$562,000	\$642,000	\$702,000	\$702,000	\$702,000	\$702,000	\$702,000	\$4,714,000
Total Planned (-)	\$710,245	\$642,000	\$702,000	\$702,000	\$702,000	\$702,000	\$702,000	\$4,862,245
Difference	(\$148,245)	\$0	\$0	\$0	\$0	\$0	\$0	(\$148,245)

Total Planned Breakdown

Planned Projects	\$660,245	\$642,000	\$702,000	\$702,000	\$702,000	\$702,000	\$702,000	\$4,812,245
Planned Project AC								
Planned Project AC Conversion	\$50,000							\$50,000



Safety Program Summary STIP 2021-2027

Program	2021 Planned	2022 Planned	2023 Planned	2024 Planned	2025 Planned	2026 Planned	2027 Planned	STIP Cost (2021-2027)
Railroad Hazard Elimination	\$4,764	\$4,764	\$4,764	\$4,764	\$4,764	\$4,764	\$4,648	\$33,232
Rural Road Safety	\$50,000	\$50,000	\$50,000	\$50,000	\$50,000	\$50,000	\$50,000	\$350,000
Safety Improvements	\$50,937	\$52,500	\$23,050					\$126,487
Safety Subtotal	\$105,701	\$107,264	\$77,814	\$54,764	\$54,764	\$54,764	\$54,648	\$509,719

	2021	2022	2023	2024	2025	2026	2027	STIP Cost (2021-2027)
Total Apportioned (+)	\$115,597	\$115,597	\$115,597	\$115,597	\$115,597	\$115,597	\$115,597	\$809,179
Total Planned (-)	\$105,701	\$107,264	\$77,814	\$54,764	\$54,764	\$54,764	\$54,648	\$509,719
Difference	\$9,896	\$8,333	\$37,783	\$60,833	\$60,833	\$60,833	\$60,949	\$299,460

Total Planned Breakdown

Planned Projects	\$105,701	\$107,264	\$77,814	\$54,764	\$54,764	\$54,764	\$54,648	\$509,719
Planned Project AC								
Planned Project AC Conversion								



Dollar amounts are reported in 1000's.

System Upgrade - Interstate Program Summary STIP 2021-2027

Program	2021 Planned	2022 Planned	2023 Planned	2024 Planned	2025 Planned	2026 Planned	2027 Planned	STIP Cost (2021-2027)	Remaining Cost (2028+)
Widening/New Construction	\$332,555 \$188,292 (AC)	\$224,914	\$327,014 \$146,947 (AC)	\$436,010 \$354,313 (AC)	\$406,050 \$766,363 (AC)	\$511,491	\$473,609 \$714,500 (AC)	\$2,711,643	\$1,230,404
System Upgrade - Interstate Subtotal	\$332,555	\$224,914	\$327,014	\$436,010	\$406,050	\$511,491	\$473,609	\$2,711,643	\$1,230,404

	2021	2022	2023	2024	2025	2026	2027	STIP Cost (2021-2027)	Remaining Cost (2028+)
Total Apportioned (+)	\$418,643	\$332,555	\$341,729	\$455,629	\$458,179	\$461,229	\$463,079	\$2,931,043	
Total Planned (-)	\$332,555	\$224,914	\$327,014	\$436,010	\$406,050	\$511,491	\$473,609	\$2,711,643	\$1,230,404
Total Debt Service (-)	\$11,225	\$2,357						\$13,582	
Difference	\$74,863	\$105,284	\$14,715	\$19,619	\$52,129	(\$50,262)	(\$10,530)	\$205,818	(\$1,230,404)

Total Planned Breakdown

Planned Projects	\$29,352	\$65,314	\$73,714	\$70,414	\$10,050	\$50	\$10,050	\$258,944	(\$1,229,504)
Planned Project AC	\$188,292		\$146,947	\$354,313	\$766,363		\$714,500	\$2,170,415	
Planned Project AC Conversion	\$303,203	\$159,600	\$253,300	\$365,596	\$396,000	\$511,441	\$463,559	\$2,452,699	\$1,229,954



Dollar amounts are reported in 1000's.

Transportation Alternatives Program Summary STIP 2021-2027

Program	2021 Planned	2022 Planned	2023 Planned	2024 Planned	2025 Planned	2026 Planned	2027 Planned	STIP Cost (2021-2027)
Areas <5K	\$3,313	\$3,313	\$3,313	\$3,313	\$3,313	\$3,313	\$3,313	\$23,191
Areas > 200K	\$3,822	\$3,822	\$3,822	\$3,822	\$3,822	\$3,822	\$3,822	\$26,754
Areas >5K & <200K	\$2,338	\$2,338	\$2,338	\$2,338	\$2,338	\$2,338	\$2,338	\$16,366
Enhancement			\$500					\$500
Recreational Trails	\$1,499	\$1,499	\$1,499	\$1,499	\$1,499	\$1,499	\$1,499	\$10,493
Transportation Alternatives Subtotal	\$10,972	\$10,972	\$11,472	\$10,972	\$10,972	\$10,972	\$10,972	\$77,304

	2021	2022	2023	2024	2025	2026	2027	STIP Cost (2021-2027)
Total Apportioned (+)	\$10,972	\$10,972	\$10,972	\$10,972	\$10,972	\$10,972	\$10,972	\$76,804
Total Planned (-)	\$10,972	\$10,972	\$11,472	\$10,972	\$10,972	\$10,972	\$10,972	\$77,304
Difference	\$0	\$0	(\$500)	\$0	\$0	\$0	\$0	(\$500)

Total Planned Breakdown

Planned Projects	\$10,972	\$10,972	\$11,472	\$10,972	\$10,972	\$10,972	\$10,972	\$77,304
Planned Project AC								
Planned Project AC Conversion								



Dollar amounts are reported in 1000's.

SIB Program Summary STIP 2021-2027

Program	2021 Planned	2022 Planned	2023 Planned	2024 Planned	2025 Planned	2026 Planned	2027 Planned	STIP Cost (2021-2027)
SIB	\$23,250	\$58,613	\$49,329					\$131,192
SIB Subtotal	\$23,250	\$58,613	\$49,329	\$0	\$0	\$0	\$0	\$131,192

	2021	2022	2023	2024	2025	2026	2027	STIP Cost (2021-2027)
Total Apportioned (+)	\$49,663	\$41,864	\$40,403	\$41,999	\$41,771	\$42,038	\$41,784	\$299,522
Total Planned (-)	\$23,250	\$58,613	\$49,329					\$131,192
Difference	\$26,413	(\$16,749)	(\$8,926)	\$41,999	\$41,771	\$42,038	\$41,784	\$168,330

Total Planned Breakdown

Planned Projects	\$23,250	\$58,613	\$49,329			\$131,192
Planned Project AC						
Planned Project AC Conversion						



Dollar amounts are reported in 1000's.

SIB Payments Program Summary STIP 2021-2027

Program	2021 Planned	2022 Planned	2023 Planned	2024 Planned	2025 Planned	2026 Planned	2027 Planned	STIP Cost (2021-2027)
SIB Payments	\$49,663	\$41,864	\$40,403	\$41,999	\$41,771	\$42,038	\$41,784	\$299,522
SIB Payments Subtotal	\$49,663	\$41,864	\$40,403	\$41,999	\$41,771	\$42,038	\$41,784	\$299,522

	2021	2022	2023	2023 2024		2026	2027	STIP Cost (2021-2027)
Total Apportioned (+)	\$49,663	\$41,864	\$40,403	\$41,999	\$41,771	\$42,038	\$41,784	\$299,522
Total Planned (-)	\$49,663	\$41,864	\$40,403	\$41,999	\$41,771	\$42,038	\$41,784	\$299,522
Difference	\$0	\$0	\$0	\$0	\$0	\$0	\$0	\$0

Total Planned Breakdown

Planned Projects	\$49,663	\$41,864	\$40,403	\$41,999	\$41,771	\$42,038	\$41,784	\$299,522
Planned Project AC								
Planned Project AC Conversion								



Dollar amounts are reported in 1000's.

Highway

	County	COG/MPO	2021 Planned	2022 Planned	2023 Planned	2024 Planned	2025 Planned	2026 Planned	2027 Planned	STIP Cost (2021-2027)	Remaining Cost (2028+)
FA Non-NHS											
SC 133 Bridge Replacement over Crowe Creek	Pickens	Appalachian		\$25 RW			\$6,400 CON			\$6,425	\$0
Mckelvey Rd (S-154) over Huff Creek	Greenville	Appalachian, GPATS		\$125 RW		\$4,325 CON				\$4,450	\$0
Clifton Glendale Rd (S-59) over Pacolet River	Spartanburg	Appalachian, SPATS		\$95 RW	\$6,529 CON					\$6,624	\$0
S-145 (Storm Branch Road) over Tributary to Horse Creek	Aiken	ARTS		\$25 RW		\$1,500 CON				\$1,525	\$0
SC 421 over Little Horse Creek	Aiken	ARTS		\$4,260 CON						\$4,260	\$0
Old Pond Rd. (S-1632) Bridge Replacement over Simons Creek	Charleston	BCD, CHATS	\$400 RW		\$3,600 CON					\$4,000	\$0
SC 901 Mountain Gap Road Bridge over Rocky Creek	Chester	Catawba		\$50 RW		\$5,000 CON				\$5,050	\$0
S-26 Fork Hill Rd over Little Lynches Creek	Lancaster	Catawba		\$50 RW	\$4,200 CON					\$4,250	\$0
S-90 over CSX & Southern RR	Newberry	Central Midlands	\$2,520 CON							\$2,520	\$0
SC 34 over Norfolk Southern Railroad	Newberry	Central Midlands	\$7,616 CON							\$7,616	so
Old Mt. Holly Road (S-45) Bridge Replacement over Unnamed Stream.	Berkeley	CHATS		\$1,050 RW	\$6,900 CON					\$7,950	\$0
Lorick Road S-1436 Bridge over North Branch	Richland	COATS		\$50 RW		\$4,000 CON				\$4,050	\$0
SC 555 over SCL Railroad	Richland	COATS	\$1,338 RW \$8,035 CON							\$9,373	\$0
US 76 over Lynches River	Florence	FLATS	\$14,560 CON							\$14,560	\$0
S-75 over US 29	Anderson	GPATS	\$12,400 CON							\$12,400	\$0
Pocotaligo Road (S-17) Bridge Replacement over Broadwater Creek.	Hampton	Lowcountry		\$25 RW		\$2,000 CON				\$2,025	\$0
S-41 (Senator Gasque Rd.) over Maiden Down Swamp	Marion	Pee Dee	\$100 RW	\$1,812 CON						\$1,912	\$0
S-152 (Manning Ave.) over SCL RR & Street	Sumter	SUATS		\$300 RW	\$15,850 CON					\$16,150	\$0
S-55 over Shot Pouch Branch	Sumter	SUATS		\$240 RW	\$3,400 CON					\$3,640	\$0
S-268 over Rocky Creek - Greenwood	Greenwood	Upper Savannah		\$25 RW		\$3,773 CON				\$3,798	\$0
SC 34 over Wilson Creek	Greenwood	Upper Savannah	\$7,972 CON							\$7,972	so
S-97 (Brunson Spring Rd.) over Palmetto Swamp	Horry	Waccamaw	\$50 RW	\$2,417 CON						\$2,467	\$0
S-548 over Tributary to Crabtree Swamp	Horry	Waccamaw, GSATS	\$100 RW	\$1,675 CON						\$1,775	\$0



Dollar amounts are reported in 1000's.

11/10/2020 6:14 PM Page 1 of 6

Highway

	County	COG/MPO	2021 Planned	2022 Planned	2023 Planned	2024 Planned	2025 Planned	2026 Planned	2027 Planned	STIP Cost (2021-2027)	Remaining Cost (2028+)
Interstate/NHS											
US 76 EB over Broadway Creek	Anderson	ANATS	\$50 RW		\$3,449 CON					\$3,499	\$0
US 29 over Devil Fork Creek	Anderson	Appalachian	\$3,258 CON							\$3,258	\$0
US 29 over Southern Railroad	Cherokee	Appalachian	\$25 RW	\$2,990 CON						\$3,015	\$0
US 25 NB & SB over S-119 & North Saluda River	Greenville	Appalachian		\$100 RW	\$2,520 CON					\$2,620	\$0
I-20 EB & WB over S-980 and Abandoned Railroad	Aiken	ARTS		\$245 RW		\$20,289 CON				\$20,534	\$0
I-20 WB Bridge over SC 19	Aiken	ARTS		\$181 RW		\$14,996 CON				\$15,177	\$0
I-20 WB Bridge Replacement over Abandoned RR	Aiken	ARTS		\$117 RW		\$9,703 CON				\$9,821	\$0
US 1 over Horse Creek	Aiken	ARTS		\$500 RW	\$14,160 CON					\$14,660	\$0
US 1 over Shaws Creek	Aiken	ARTS		\$200 RW	\$11,431 CON					\$11,631	\$0
SC 72 Bridge Replacement over Bear Creek	Chester	Catawba	\$166 RW				\$5,141 CON			\$5,306	\$0
SC 72 Bridge Replacement Over South Fork Creek	Chester	Catawba	\$134 RW				\$4,177 CON			\$4,311	\$0
SC 9 over Gills Creek	Lancaster	Catawba	\$321 RW				\$5,624 CON			\$5,945	\$0
SC 9 over Wildcat Creek	Lancaster	Catawba	\$279 RW				\$13,047 CON			\$13,326	\$0
SC 72 Bridge Replacement Over Tyger River	Union	Catawba	\$300 RW				\$13,681 CON			\$13,981	\$0
SC 72 Bridge over CSX Railroad	Newberry	Central Midlands	\$1,000 RW	\$11,529 CON						\$12,529	\$0
US 601 Bridge Replacement over Colonels Creek	Richland	Central Midlands	\$494 RW	\$8,576 CON						\$9,070	\$0
US 76 over US 601	Richland	Central Midlands	\$556 RW	\$9,648 CON						\$10,203	\$0
US 1 at SCL Railroad (No. 1)	Kershaw	COATS		\$10,316 CON						\$10,316	\$0
I-26 over SC 302	Lexington	COATS	\$16,674 CON (ACC)	\$16,674 CON (ACC)	\$16,674 CON (ACC)					\$50,021	\$0
I-26 over Southern Railway and I-26 over US 1	Lexington	COATS	\$128,952 CON (AC) \$10,000 CON	\$42,984 CON (ACC)	\$42,984 CON (ACC)	\$42,984 CON (ACC)				\$138,952	\$0
US 21 over Congaree Creek	Lexington	COATS	\$50 RW	\$6,750 CON						\$6,800	\$0
US 378 over Twelve Mile Creek	Lexington	COATS	\$11,785 CON							\$11,785	\$0
I-126 Bridge Replacement over SCL Railroad	Richland	COATS		\$2,000 RW	\$33,929 CON					\$35,929	\$0
US 1 over S.C.L. Railroad	Richland	COATS	\$13,320 CON							\$13,320	\$0
US 176 Bridge Replacement over SCL Railroad	Richland	COATS		\$500 RW	\$11,659 CON					\$12,159	\$0
US 21 over Southern & SCL RR (Blossom St Bridge)	Richland	COATS		\$7,500 RW	\$34,717 CON					\$42,217	\$0



Dollar amounts are reported in 1000's.

11/10/2020 6:14 PM Page 2 of 6

Highway

2021 2022 2023 2024 2025 2026 2027 STIP Cost Remaining Cost County COG/MPO Planned Planned Planned Planned Planned Planned Planned (2021-2027) (2028+) US 278 Corridor Improvements Beaufort LATS \$500 RW \$35,120 CON \$35,620 \$0 I-95 Bridge Replacements over SC 46 Jasper LATS \$13,300 CON \$13,300 \$0 I-95 SB over Bagshaw Swamp LATS \$4,309 CON \$4,309 \$0 Jasper US 17 over Edisto River (2) \$225 RW \$19,601 CON \$19,826 so Colleton Lowcountry \$0 I-20 Bridge Over South Edisto River Aiken Lower Savannah \$256 RW \$23,371 CON \$23,627 \$50 RW \$35,531 CON \$0 US 301 over Savannah River Allendale Lower Savannah \$35,581 \$50 RW \$10,640 CON US 301 over S. Edisto River Bamberg \$10,690 \$0 Lower Savannah US 301 NB over Snake Swamp Orangeburg Lower Savannah \$100 RW \$8,755 CON \$8,855 \$0 US 301 over North Edisto River & Swamp Orangeburg Lower Savannah \$21,697 CON \$21,697 \$0 US 1 over Black Creek and Little \$8,300 Chesterfield Pee Dee \$8,300 CON \$0 Alligator Creek (Adjacent Culvert) \$11,193 CON US 1 over SCL Railroad Chesterfield Pee Dee \$11,193 \$0 SC 72 over Stony Fork Creek RFATS \$4,350 CON \$4,350 \$0 York \$50 RW US 521 over Old RR Bed Kershaw Santee Lynches \$850 \$0 \$800 CON \$200 RW \$31,000 CON \$0 US 76 WB over Wateree River Sumter Santee Lynches \$31,200 SC 85 NB over Lawson Fork Creek Spartanburg SPATS \$4,585 CON \$4,585 so US 76 Bypass over US 15 Sumter SUATS \$100 RW \$17,600 CON \$17,700 \$0 US 76 Bypass over US 76 Business \$17,100 CON Sumter SUATS \$50 RW \$17,150 \$0 US 76 over Reedy River Laurens Upper Savannah \$25 RW \$10,294 CON \$10,319 \$0 US 378 Bridge over Little Saluda River Saluda Upper Savannah \$25 RW \$5,702 CON \$5,727 \$0



Dollar amounts are reported in 1000's.

11/10/2020 6:14 PM Page 3 of 6

Highway

	County	COG/MPO	2021 Planned	2022 Planned	2023 Planned	2024 Planned	2025 Planned	2026 Planned	2027 Planned	STIP Cost (2021-2027)	Remaining Cost (2028+)
Off-System											
*Off-System Bridges			\$17,000 CON		\$102,000	50					
S-1021 over Huntington Creek Bridge Replacement	Anderson	ANATS		\$218 RW		\$1,672 CON				\$1,890	\$0
S-169 over West Twenty Six Mile Creek Bridge Replacement - Anderson	Anderson	Appalachian		\$20 RW		\$1,423 CON				\$1,443	\$0
S-129 Bridge Replacement over Oconee Creek	Oconee	Appalachian			\$20 RW		\$2,403 CON			\$2,423	\$0
S-200 Bridge Replacement over Stamp Creek	Oconee	Appalachian			\$100 RW		\$2,253 CON			\$2,353	\$0
S-99 Bridge Replacement over Mud Creek	Oconee	Appalachian		\$300 RW		\$1,603 CON				\$1,903	\$0
*Closed and Load Restricted Design Build Package 2021-1 (District 4)	Cherokee, Chester, Fairfield, Lancaster, Union	Appalachian, Catawba, Central Midlands	\$16,634 CON							\$16,634	so
S-732 (Cooper Pond Road) over Goodland Creek	Aiken	ARTS		\$25 RW		\$1,200 CON				\$1,225	\$0
S-294 Uriah Road over Camp Branch	Lancaster	Catawba		\$50 RW		\$1,500 CON				\$1,550	\$0
S-820 (Greenleaf Road) over Bullocks Creek	York	Catawba		\$50 RW		\$1,765 CON				\$1,815	\$0
S-258 (Blink Bonnie Rd) Bridge Replacement over Thorntree Creek	Fairfield	Central Midlands		\$25 RW		\$2,200 CON				\$2,225	\$0
Harts Bluff Road (S-68) Bridge Replacement over Tidal Stream in Charleston County	Charleston	CHATS	\$74 RW		\$3,406 CON					\$3,480	\$0
S-1388 (Frick Road) Bridge Replacement over Horse Creek	Richland	COATS	\$1,195 CON							\$1,195	\$0
S-2375 (Grand St) Bridge Replacement over Smith Branch	Richland	COATS		\$50 RW		\$1,300 CON				\$1,350	\$0
S-985 (Lake Shore Dr) Bridge Replacement over Unnamed Stream	Richland	COATS		\$350 RW		\$1,350 CON				\$1,700	\$0
S-931 over Big Creek Bridge Replacement	Anderson	GPATS		\$30 RW		\$2,320 CON				\$2,350	\$0
S-140 over Shoal Creek Bridge Replacement	Pickens	GPATS	\$1,503 CON							\$1,503	\$0
S-250 over Doddies Creek Bridge Replacement	Pickens	GPATS	\$1,423 CON							\$1,423	\$0
S-472 (Hwy 472) Bridge Replacement over Horsepen Creek in Horry County	Horry	GSATS	\$2,215 CON							\$2,215	\$0
S-15-74 over Buckhead Creek in Colleton County	Colleton	Lowcountry		\$1,495 CON						\$1,495	\$0
S-15-74 over Buckhead Creek in Colleton County (v2)	Colleton	Lowcountry		\$1,487 CON						\$1,487	so
Stocks Creek Rd (S-161) Bridge Replacement over Trib to Chehaw River in Colleton County	Colleton	Lowcountry						\$800 PE		\$800	\$1,500



Dollar amounts are reported in 1000's.

11/10/2020 6:14 PM Page 4 of 6

Highway

2022 2023 2024 2025 2026 2027 STIP Cost Remaining Cost 2021 County COG/MPO Planned Planned Planned Planned Planned Planned Planned (2021-2027) (2028+) Rock Spring Road (S-51) Bridge Hampton Lowcountry \$1,902 CON \$1,902 \$0 Replacement over Unnamed Creek S-66 (Rocky Point Road) over Lower Lower Savannah \$50 RW \$3,300 CON \$3,350 so Allendale Three Run Creek \$1,605 CON S-439 over Canal to South Edisto River Bamberg Lower Savannah \$1,605 \$0 \$25 RW \$1,800 CON \$1,825 S-397 (Catalina Blvd.) over Bull Swamp Orangeburg Lower Savannah so S-103 (Oak Park Road) over Tools Fork York RFATS \$25 RW \$1,780 CON \$1,805 \$0 Creek S-82 (Chappell Road E) over South Fork York RFATS \$25 RW \$3,950 CON \$3,975 \$0 **Fishing Creek** \$50 RW \$1,700 CON \$1,750 \$0 S-194 over Newman Branch Clarendon Santee Lynches S-228 over Black River Lee SUATS \$50 RW \$2,250 CON \$2,300 \$0 S-114 over Turkey Creek Sumter SUATS \$50 RW \$1,650 CON \$1,700 \$0 S-111 over Broad Mouth Creek -\$50 RW \$3,500 CON \$3,550 \$0 Abbeville Upper Savannah Abbeville S-140 over Sleepy Creek Bridge \$2,890 Edgefield Upper Savannah \$17 RW \$2,873 CON \$0 Replacement S-102 over Ninety Six Creek Bridge \$15 RW \$5.630 so Greenwood Upper Savannah \$5,615 CON Replacement S-27 over Ninety Six Creek Bridge \$17 RW \$2,548 CON \$2,565 \$0 Greenwood Upper Savannah Replacement S-300 over Branch of Shell Creek Bridge Upper Savannah \$1,503 CON \$1,503 \$0 Laurens Replacement S-45 (Tomahawk Street) Bridge Replacement over Tributary to Boser Georgetown Waccamaw \$965 CON \$965 \$0 Swamp in Georgetown County S-381 (Pine Tree Road) Bridge \$1,695 CON Replacement over Tributary to Soccee Williamsburg Waccamaw \$1,695 \$0 Swamp

*Denotes Lump Sum project. See Lump Sum Summary for project breakdown.

Pending Changes Submitted Changes Approved Changes

Dollar amounts are reported in 1000's.

11/10/2020 6:14 PM Page 5 of 6

2021	2022	2023	2024	2025	2026	2027	STIP Cost (2021-2027)	Remaining Cost (2028+)
\$145,004	\$135,004	\$135,004	\$135,004	\$135,004	\$135,004	\$135,004	\$955,028	
\$220,678	\$227,338	\$271,681	\$234,774	\$121,250	\$17,800		\$1,093,521	\$3,000

\$13,754

\$117,204

\$135,004

(\$138,493)

(\$3,000)

Total Planned Breakdown

(\$75,674)


(\$92,334)

Total Apportioned (+) Total Planned (-) Total Debt Service (-) Total Advancement (+) Total Payback (-) Difference

Planned Projects	\$204,004	\$167,681	\$212,023	\$191,791	\$121,251	\$17,800	\$0	\$914,549	\$1,500
Planned Project AC	\$128,952							\$128,952	
Planned Project AC Conversion	\$16,674	\$59,658	\$59,658	\$42,984				\$178,974	

(\$99,770)

(\$136,677)




Highway

Dollar amounts are reported in 1000's.

11/10/2020 6:14 PM Page 6 of 6

Highway

	County	COG/MPO	2021 Planned	2022 Planned	2023 Planned	2024 Planned	2025 Planned	2026 Planned	2027 Planned	STIP Cost (2021-2027)
Mandatory										
Downtown Traffic Management Project	York	RFATS	\$4,744 0							\$4,744
Intersection Improvements - Carowinds at Pleasant Road	York	RFATS	\$1,500 CON							\$1,500
Intersection Improvements - India Hook at Celanese Road	York	RFATS	\$5,788 CON							\$5,788



Dollar amounts are reported in 1000's.

11/10/2020 6:14 PM Page 1 of 3

CMAQ

Highway

	County	COG/MPO	2021 Planned	2022 Planned	2023 Planned	2024 Planned	2025 Planned	2026 Planned	2027 Planned	STIP Cost (2021-2027)
Non-Mandatory										
*CMAQ - 511 Program			\$800 CON	\$800 CON						\$1,600
*CMAQ - ITS System Expansion			\$8,700 CON	\$8,700 CON						\$17,400
*CMAQ - Real-Time Data			\$450 PE	\$450 PE						\$900

*Denotes Lump Sum project. See Lump Sum Summary for project breakdown.



Dollar amounts are reported in 1000's.

11/10/2020 6:14 PM Page 2 of 3

CMAQ


11/10/2020 6:14 PM Page 3 of 3

CMAQ

	2021	2022	2023	2024	2025	2026	2027	STIP Cost (2021-2027)
Total Apportioned (+)	\$12,558	\$12,558	\$12,558	\$12,558	\$12,558	\$12,558	\$12,558	\$87,906
Total Planned (-)	\$21,982	\$9,950						\$31,932
Total Debt Service (-)								
Total Advancement (+)								
Total Payback (-)								
Difference	(\$9,424)	\$2,608	\$12,558	\$12,558	\$12,558	\$12,558	\$12,558	\$55,974

Total Planned Breakdown

Planned Projects	\$21,983	\$9,950	\$0	\$0	\$0	\$0	\$0	\$31,933
Planned Project AC								
Planned Project AC Conversion								



Dollar amounts are reported in 1000's.

Highway

Highway

2022 2023 2024 2025 2026 2027 STIP Cost Remaining Cost 2021 County COG/MPO Planned Planned Planned Planned Planned Planned Planned (2021-2027) (2028+) Appalachian Intersection Improvements - SC 28 @ SC \$200 RW Anderson Appalachian \$300 PE \$1,500 \$0 185 \$1,000 CON Intersection Improvements - US 76 Anderson Appalachian \$450 RW \$1,800 CON \$2,250 \$0 (Clemson Hwy) @ S-60 (Welpine Rd) Intersection Improvements- US 29 @ S-Appalachian \$0 146 (Bowlan Rd)/S-331 (Old Williamston Anderson \$350 RW \$1,500 CON \$1,850 Rd) Resurfacing - US 178 (Pickens County \$9,000 CON Line to S-58 (Rogers Rd./Levis Smith \$9,000 \$0 Anderson Appalachian Road)) Intersection Improvements - SC 150 (S \$250 RW Limestone St) @ S-111 & SC 150 Cherokee Appalachian \$350 PE \$1,350 \$0 \$750 CON (Pacolet Hwy) @ S-111 S-61 (Old Post Road) Intersection Cherokee Appalachian \$600 RW \$2,000 CON \$2,600 \$0 Improvements Intersection Improvements - S-37 (JP Stevens Rd) @ W Cherry & S-65 (JP Oconee Appalachian \$250 RW \$1,000 CON \$1,250 \$0 Stevens Rd) @ Martin Creek Rd Intersection Improvements - SC 24 @ SC Oconee Appalachian \$350 RW \$1,800 CON \$2,150 \$0 182 (Oakway Rd)/S-116 (Oak Creek Rd) Intersection Improvements - SC 59 @ SC \$1,000 RW \$2,500 CON \$3,500 \$0 Oconee Appalachian 182/SC 243 Intersection Improvements - US 178 (Moorefield Mem Hwy) @ SC 135 Pickens Appalachian \$2,000 RW \$2,500 CON \$4,500 \$0 (Anderson Hwy) Resurfacing - US 178 (GPATS Boundary to \$4,000 CON Pickens Appalachian \$4,000 \$0 Anderson County Line) Intersection Improvements - US 176 \$1,000 CON so (Main St) @ SC 357 (Depot St/Holly Spartanburg \$1,000 Appalachian Springs Rd)




Dollar amounts are reported in 1000's.

11/10/2020 6:14 PM Page 1 of 10

System Upgrade - Rural

Highway

Remaining Cost (2028+) 2021 2022 2023 2024 2025 2026 2027 STIP Cost County COG/MPO Planned Planned Planned Planned Planned Planned Planned (2021-2027) BCD Intersection Improvement US 17 at SC \$250 RW \$50 PL \$3,028 CON \$3,717 \$0 Berkeley BCD \$389 PE 165 & US 17 at a New Road Intersection Improvement US 52 at SC \$462 CON \$0 Berkeley BCD \$30 PL \$50 PE \$542 402 \$1,950 CON Bike Ped Improvement SC 165 \$250 PE \$850 RW \$3,050 \$0 Charleston BCD Intersection Improvement Project SC 162 at SC 165 & SC 162 at Gibson Rd Charleston BCD \$50 PL \$200 PE \$200 RW \$1,719 CON \$2,169 \$0 *US 78 (US 178 to SC 27S) Dorchester BCD \$6,329 CON (ACC) \$6,329 \$0 Intersection Improvement project SC 27 Dorchester BCD \$50 PL \$170 PE \$200 RW \$1,238 CON \$1,658 \$0 at S. Railroad Ave



Dollar amounts are reported in 1000's.

11/10/2020 6:14 PM Page 2 of 10

System Upgrade - Rural

Highway

	County	COG/MPO	2021 Planned	2022 Planned	2023 Planned	2024 Planned	2025 Planned	2026 Planned	2027 Planned	STIP Cost (2021-2027)	Remaining Cost (2028+)
Catawba											
System Upgrade - SC 901 (Edgeland Rd) from SC 9 (Lancaster Highway) to approx Victorian Hills Drive	Chester	Catawba		\$716 CON						\$716	\$0
Preservation: S-541 (Douglas Road) from SC 200 (Great Falls Highway) to S- 19 (Lynwood Drive)	Lancaster	Catawba		\$5 PE \$900 CON						\$905	\$0
System Improvement - S-28 Shiloh Unity Rd from US 521 (Charlotte Highway) to SC 200 (Monroe Highway)	Lancaster	Catawba	\$5 PE \$3,257 CON							\$3,262	\$0
System Improvement - Taxahaw Road	Lancaster	Catawba		\$5 PE \$886 CON						\$891	\$0
Tabernacle Road improvements near Buford High School	Lancaster	Catawba	\$700 CON							\$700	\$0
Intersection Improvements - SC 215 Buffalo-West Springs Hwy @ US 176	Union	Catawba	\$50 RW \$1,000 CON							\$1,050	\$0
Intersection Improvement - SC 161/US 321 Intersection	York	Catawba	\$245 RW	\$1,593 CON						\$1,838	\$0




Dollar amounts are reported in 1000's.

11/10/2020 6:14 PM Page 3 of 10

Highway

	County	COG/MPO	2021 Planned	2022 Planned	2023 Planned	2024 Planned	2025 Planned	2026 Planned	2027 Planned	STIP Cost (2021-2027)	Remaining Cost (2028+)
Central Midlands											
US 1 (SC 23 (Leesville) to S-24) Phase II & III	Lexington	Central Midlands	\$3,500 CON (ACC)							\$3,500	\$0
Interchange Improvement - I-26 at US 21 (Exit 119)	Lexington	COATS	\$4,000 RW							\$4,000	\$0




Dollar amounts are reported in 1000's.

11/10/2020 6:14 PM Page 4 of 10

Highway

	County	COG/MPO	2021 Planned	2022 Planned	2023 Planned	2024 Planned	2025 Planned	2026 Planned	2027 Planned	STIP Cost (2021-2027)	Remaining Cost (2028+)
Lower Savannah											
Intersection Improvements - US 278 at US 321	Allendale	Lower Savannah	\$2,600 CON							\$2,600	\$0
Operational/Shoulder Improvements - SC 3 (Marlboro Ave)	Barnwell	Lower Savannah		\$650 RW	\$3,000 CON					\$3,650	\$0
Operational/Shoulder Improvement - SC 4 (Stonewall Jackson Blvd)	Orangeburg	Lower Savannah	\$170 RW		\$1,000 CON					\$1,170	\$0
Operational/Shoulder Improvement - US 21/US 178 BP (Chestnut St)	Orangeburg	Lower Savannah	\$1,000 CON							\$1,000	\$0
US 21/178 Bypass (Joe S. Jeffords Highway) Corridor Improvement	Orangeburg	Lower Savannah	\$1,200 PE	\$500 RW		\$8,735 CON				\$10,435	\$0
US 78 (US 21 (Freedom Rd) to L-1632 (Sub Rd))	Orangeburg	Lower Savannah	\$1,300 CON							\$1,300	so



Dollar amounts are reported in 1000's.

11/10/2020 6:14 PM Page 5 of 10

Highway

	County	COG/MPO	2021 Planned	2022 Planned	2023 Planned	2024 Planned	2025 Planned	2026 Planned	2027 Planned	STIP Cost (2021-2027)	Remaining Cost (2028+)
Pee Dee											
Intersection Improvements - US 52/401 (N Gov Williams Hwy) at US 15 (Hartsville Hwy)	Darlington	Pee Dee		\$3,800 CON						\$3,800	so
Intersection Improvement - SC 9/57 and S-76	Dillon	Pee Dee	\$500 RW	\$3,000 CON						\$3,500	\$0



Dollar amounts are reported in 1000's.

11/10/2020 6:14 PM Page 6 of 10

Remaining Cost (2028+) 2026 2021 2022 2023 2024 2025 2027 STIP Cost County COG/MPO Planned Planned Planned Planned Planned Planned Planned (2021-2027) Santee Lynches \$14,334 CON (AC) \$7,167 CON (ACC) \$2,500 PE \$1,400 RW \$7,167 CON (ACC) \$7,167 CON (ACC) \$25,401 \$0 Bishopville Bypass Lee Santee Lynches



Highway

Dollar amounts are reported in 1000's.



11/10/2020 6:14 PM Page 7 of 10

Highway

	County	COG/MPO	2021 Planned	2022 Planned	2023 Planned	2024 Planned	2025 Planned	2026 Planned	2027 Planned	STIP Cost (2021-2027)	Remaining Cost (2028+)
Upper Savannah											
US 25 from Greenhouse Road to SC 19	Edgefield	Upper Savannah								\$0	\$14,000



Dollar amounts are reported in 1000's.

11/10/2020 6:14 PM Page 8 of 10

Highway

	County	COG/MPO	2021 Planned	2022 Planned	2023 Planned	2024 Planned	2025 Planned	2026 Planned	2027 Planned	STIP Cost (2021-2027)	Remaining Cost (2028+)
Waccamaw											
US 501 & Enoch - Conway			\$400 CON							\$400	\$0
Andrews Bypass	Georgetown, Williamsburg	Waccamaw	SO RW SO CON SO CON (AC) SO CON (ACC)	\$0 RW \$24,000 CON (AC) \$12,000 CON \$0 CON (ACC)	\$0 CON (AC) \$12,000 CON (ACC)					\$36,000	\$0
Main St. & MLK	Williamsburg	Waccamaw	\$50 RW	\$500 CON						\$550	\$0

*Denotes Lump Sum project. See Lump Sum Summary for project breakdown.



Dollar amounts are reported in 1000's.

11/10/2020 6:14 PM Page 9 of 10

11/10/2020 6:14 PM Page 10 of 10

System Upgrade - Rural

\$38,334

\$55,330

	2021	2022	2023	2024	2025	2026	2027	STIP Cost (2021-2027)	Remaining Cost (2028+)
Total Apportioned (+)	\$45,007	\$45,007	\$45,007	\$45,007	\$45,007	\$45,007	\$45,007	\$315,049	
Total Planned (-)	\$28,526	\$56,614	\$21,639	\$29,834	\$8,886	\$10,395	\$3,188	\$159,082	\$14,000
Total Debt Service (-)	\$8,990	\$3,438						\$12,428	
Total Advancement (+)		\$2,670		\$4,347				\$7,017	
Total Payback (-)	\$12,082	\$10,350	\$4,240			\$1,159	\$3,188	\$31,019	
Difference	(\$4,591)	(\$22,725)	\$19,128	\$19,520	\$36,121	\$33,453	\$38,631	\$119,537	(\$14,000)
Total Planned Breakdown									
Planned Projects	\$25,027	\$50,285	\$9,639	\$10,667	\$1,719	\$3,228	\$3,188	\$103,753	\$14,000

\$14,334

\$19,167

\$7,167

\$7,167

\$24,000

\$6,329

\$12,000

\$3,500

Pending Changes Submitted Changes Approved Changes

Dollar amounts are reported in 1000's.

Planned Project AC

Planned Project AC Conversion

Highway

	County	COG/MPO	2021 Planned	2022 Planned	2023 Planned	2024 Planned	2025 Planned	2026 Planned	2027 Planned	STIP Cost (2021-2027)
C Program										
Maybank Highway Complete Streets and Safety Improvement Project	Charleston	CHATS	\$247 CON							\$247
Intersection Improvements - S-485 (Old Cherokee) and S-408 (Pilgrim Church Rd)	Lexington	COATS	\$705 CON							\$705
Coastal Carolina Pedestrian Safety Improvements	Horry	GSATS		\$300 CON						\$300
SC 160/I-77 Interchange Reconfiguration	York	RFATS	\$1,000 RW							\$1,000

*Denotes Lump Sum project. See Lump Sum Summary for project breakdown.



Dollar amounts are reported in 1000's.

11/10/2020 6:14 PM Page 1 of 2

C Program

11/10/2020 6:14 PM Page 2 of 2

C Program

	2021	2022	2023	2024	2025	2026	2027	STIP Cost (2021-2027)
Total Apportioned (+)	\$1,952	\$300						\$2,252
Total Planned (-)	\$1,951	\$300						\$2,251
Total Debt Service (-)								
Total Advancement (+)								
Total Payback (-)								
Difference	\$1	\$0	\$0	\$0	\$0	\$0	\$0	\$1
Total Planned Breakdown								
Planned Projects	\$1,952	\$300	\$0	\$0	\$0	\$0	\$0	\$2,252
Planned Project AC								

Pending Changes Submitted Changes Approved Changes

Dollar amounts are reported in 1000's.

Planned Project AC Conversion

Highway

	County	COG/MPO	2021 Planned	2022 Planned	2023 Planned	2024 Planned	2025 Planned	2026 Planned	2027 Planned	STIP Cost (2021-2027)
Bicycle & Pedestrian										
Coastal Carolina Pedestrian Safety Improvements	Horry	GSATS		\$425 CON						\$425



Dollar amounts are reported in 1000's.

11/10/2020 6:14 PM Page 1 of 4

Enhancement

Highway

	County	COG/MPO	2021 Planned	2022 Planned	2023 Planned	2024 Planned	2025 Planned	2026 Planned	2027 Planned	STIP Cost (2021-2027)
MPO										
Woodside Streetscape Project	Greenville	GPATS	\$107 CON							\$107
Manning Avenue Revitalization Plan Project	Sumter	SUATS	\$6,832 CON							\$6,832
N. Main Street Revitalization Plan Project	Sumter	SUATS	\$6,832 CON							\$6,832

Pending Changes Submitted Changes Approved Changes

Dollar amounts are reported in 1000's.

11/10/2020 6:14 PM Page 2 of 4

Enhancement



*Denotes Lump Sum project. See Lump Sum Summary for project breakdown.



Dollar amounts are reported in 1000's.

11/10/2020 6:14 PM Page 3 of 4

Enhancement

11/10/2020 6:14 PM Page 4 of 4

Enhancement

	2021	2022	2023	2024	2025	2026	2027	STIP Cost (2021-2027)
Total Apportioned (+)	\$13,820	\$425						\$14,245
Total Planned (-)	\$13,820	\$425						\$14,245
Total Debt Service (-)								
Total Advancement (+)								
Total Payback (-)								
Difference	\$0	\$0	\$0	\$0	\$0	\$0	\$0	\$0
Total Planned Breakdown								
Planned Projects	\$13,821	\$425	\$0	\$0	\$0	\$0	\$0	\$14,246
Planned Project AC								

Pending Changes Submitted Changes Approved Changes

Dollar amounts are reported in 1000's.

Planned Project AC Conversion

Highway

	County	COG/MPO	2021 Planned	2022 Planned	2023 Planned	2024 Planned	2025 Planned	2026 Planned	2027 Planned	STIP Cost (2021-2027)
Federal Lands										
S-98 (Halfway Creek Road) (Steed Creek Road (S-10-1032) to 3.0 miles South of Steed Creek Road)	Charleston	BCD	\$55 PE \$867 CON							\$921
Kingfisher Pond Access Road FLAP project	Jasper	LATS	\$35 CON							\$35

*Denotes Lump Sum project. See Lump Sum Summary for project breakdown.

Pending Changes Submitted Changes Approved Changes

Dollar amounts are reported in 1000's.

11/10/2020 6:14 PM Page 1 of 2

Federal Lands

11/10/2020 6:14 PM Page 2 of 2

Federal Lands

	2021	2022	2023	2024	2025	2026	2027	STIP Cost (2021-2027)
Total Apportioned (+)								
Total Planned (-)	\$956							\$956
Total Debt Service (-)								
Total Advancement (+)								
Total Payback (-)								
Difference	(\$956)	\$0	\$0	\$0	\$0	\$0	\$0	(\$956)
Total Planned Breakdown								
Planned Projects	\$956	\$0	\$0	\$0	\$0	\$0	\$0	\$956

Pending Changes Submitted Changes Approved Changes

Dollar amounts are reported in 1000's.

Planned Project AC Planned Project AC Conversion

Highway

Highway

	County	COG/MPO	2021 Planned	2022 Planned	2023 Planned	2024 Planned	2025 Planned	2026 Planned	2027 Planned	STIP Cost (2021-2027)
Beaufort Sales Tax										
US 278 Corridor Improvements	Beaufort	LATS				\$204,880 CON				\$204,880




Dollar amounts are reported in 1000's.

11/10/2020 6:14 PM Page 1 of 11

Highway	Program Summary with Project Detail Report STIP 2021-2027											
	County	COG/MPO	2021 Planned	2022 Planned	2023 Planned	2024 Planned	2025 Planned	2026 Planned	2027 Planned	STIP Cost (2021-2027)		
City of Rock Hill												
I-77 Panther's Interchange (MM81)	York	RFATS	\$1,000 CON							\$1,000		


11/10/2020 6:14 PM Page 2 of 11 Local



Dollar amounts are reported in 1000's.

Highway

	County	COG/MPO	2021 Planned	2022 Planned	2023 Planned	2024 Planned	2025 Planned	2026 Planned	2027 Planned	STIP Cost (2021-2027)
стс										
US 501 & Enoch - Conway			\$636 CON							\$636
Assembly Street Phase II (Pendleton Street to Lady Street)	Richland	COATS		\$9 CON						\$9
S-57 & S-111 Intersection Improvement	Horry	GSATS	\$1,192 CON							\$1,192




Dollar amounts are reported in 1000's.

11/10/2020 6:14 PM Page 3 of 11

Highway

	County	COG/MPO	2021 Planned	2022 Planned	2023 Planned	2024 Planned	2025 Planned	2026 Planned	2027 Planned	STIP Cost (2021-2027)
Dorchester Sales Tax										
US 78 - Phase III (West of Old Orangeburg Rd (S-22) to Berlin Myers Parkway)	Dorchester	CHATS		\$2,193 RW						\$2,193




Dollar amounts are reported in 1000's.

11/10/2020 6:14 PM Page 4 of 11

Highway

	County	COG/MPO	2021 Planned	2022 Planned	2023 Planned	2024 Planned	2025 Planned	2026 Planned	2027 Planned	STIP Cost (2021-2027)
Horry Sales Tax										
Conway Perimeter Road Phase II	Horry	GSATS	\$5,000 RW		\$11,400 CON					\$16,400
Forestbrook Road (S-137) Widening	Horry	GSATS	\$15,000 RW			\$69,100 CON				\$84,100
Fred Nash Boulevard Connection	Horry	GSATS	\$3,000 RW	\$14,800 CON						\$17,800
SC 31 Extension to NC	Horry	GSATS		\$10,000 RW			\$160,000 CON			\$170,000
SELL	Horry	GSATS		\$15,000 RW						\$15,000
US 501 Realignment from Broadway Street to 7th Avenue North	Horry	GSATS	\$5,500 RW	\$6,900 CON						\$12,400
US 701 North Widening (North Conway)	Horry	GSATS		\$50,100 CON						\$50,100
US Highway 17 Bus Intersection Improvements - Garden City	Horry	GSATS	\$5,000 RW	\$13,300 CON						\$18,300
US Hwy 501 Corridor Improvements	Horry	GSATS	\$7,500 RW	\$40,000 CON						\$47,500
SC Highway 9 East Widening	Horry	Waccamaw	\$4,000 RW	\$16,200 CON						\$20,200
US Highway 701 Widening	Horry	Waccamaw		\$5,000 CON						\$5,000




Dollar amounts are reported in 1000's.

11/10/2020 6:14 PM Page 5 of 11

Highway

	County	COG/MPO	2021 Planned	2022 Planned	2023 Planned	2024 Planned	2025 Planned	2026 Planned	2027 Planned	STIP Cost (2021-2027)
Local										
Charleston/Berkeley (I-26) Rest Areas at MM 204	Berkeley, Charleston	CHATS	\$250 RW							\$250
Airport Connector Road	Charleston	CHATS	\$10,773 CON							\$10,773
Palmetto Commerce Interchange (I-26 @ MP 206)	Charleston	CHATS	\$14,720 CON	\$7,360 CON						\$22,080
Palmetto Commerce Phase III	Charleston	CHATS	\$787 PE \$30,637 RW \$10,100 CON	\$12,255 RW \$36,360 CON	\$54,540 CON					\$144,679
Phase III Berlin Myers Parkway	Dorchester	CHATS	\$10,000 CON	\$12,500 CON	\$12,500 CON					\$35,000
Intersection Improvements - S-408 (Old Cherokee) and S-204 (St Peters Rd)	Lexington	COATS	\$1,259 CON							\$1,259
Woodside Streetscape Project	Greenville	GPATS	\$310 CON							\$310
Clemson University Biking & Walking Trail - Segment 2	Pickens	GPATS		\$30 RW	\$220 CON					\$250
Coastal Carolina Pedestrian Safety Improvements	Horry	GSATS		\$200 CON						\$200
Hub City Connector - Bicycle Pedestrian Improvements, Part of Palmetto Trail - Mary Black Rail Trail	Spartanburg	SPATS	\$272 CON							\$272
Orangeburg - I-26 Rest Areas at MM150	Orangeburg	Upper Savannah	\$250 RW							\$250



Dollar amounts are reported in 1000's.

11/10/2020 6:14 PM Page 6 of 11

	County	COG/MPO	2021 Planned	2022 Planned	2023 Planned	2024 Planned	2025 Planned	2026 Planned	2027 Planned	STIP Cost (2021-2027)
Panthers, LLC										
I-77 Panther's Interchange (MM81)	York	RFATS	\$8,000 CON							\$8,000



Highway

Dollar amounts are reported in 1000's.

11/10/2020 6:14 PM Page 7 of 11

	County	COG/MPO	2021 Planned	2022 Planned	2023 Planned	2024 Planned	2025 Planned	2026 Planned	2027 Planned	STIP Cost (2021-2027)
Richland Sales Tax										
*Leesburg Road (SC 262)	Richland	COATS	\$4,000 CON							\$4,000




Highway

Dollar amounts are reported in 1000's.

11/10/2020 6:14 PM Page 8 of 11

Highway	STIP 2021-2027											
	County	COG/MPO	2021 Planned	2022 Planned	2023 Planned	2024 Planned	2025 Planned	2026 Planned	2027 Planned	STIP Cost (2021-2027)		
State Commerce												
I-77 Panther's Interchange (MM81)	York	RFATS	\$21,500 CON							\$21,500		

Program Summary with Project Detail Report



Dollar amounts are reported in 1000's.

11/10/2020 6:14 PM Page 9 of 11

Highway

	County	COG/MPO	2021 Planned	2022 Planned	2023 Planned	2024 Planned	2025 Planned	2026 Planned	2027 Planned	STIP Cost (2021-2027)
Sumter Sales Tax										
SUATS Tax-Funded Multiple Sidewalks Projects	Sumter	SUATS	\$684 CON	\$684 CON						\$1,368

*Denotes Lump Sum project. See Lump Sum Summary for project breakdown.



Dollar amounts are reported in 1000's.

11/10/2020 6:14 PM Page 10 of 11


11/10/2020 6:14 PM
Page 11 of 11
Local

Highway

	2021	2022	2023	2024	2025	2026	2027	STIP Cost (2021-2027)
Total Apportioned (+)								
Total Planned (-)	\$161,370	\$242,891	\$78,660	\$273,979	\$160,000			\$916,900
Total Debt Service (-)								
Total Advancement (+)								
Total Payback (-)								
Difference	(\$161,370)	(\$242,891)	(\$78,660)	(\$273,979)	(\$160,000)	\$0	\$0	(\$916,900)

Total Planned Breakdown


Planned Projects	\$161,370	\$242,891	\$78,660	\$273,980	\$160,000	\$0	\$0	\$916,901
Planned Project AC								
Planned Project AC Conversion								



Dollar amounts are reported in 1000's.

Highway

	County	COG/MPO	2021 Planned	2022 Planned	2023 Planned	2024 Planned	2025 Planned	2026 Planned	2027 Planned	STIP Cost (2021-2027)	Remaining Cost (2028+)
ANATS											
Concord Road @ N. Main/Whitehall	Anderson	ANATS		\$100 RW		\$500 CON				\$600	\$0
Intersection Improvements - Monroe Street at Market Street	Anderson	ANATS							\$1,750 CON	\$1,750	\$0
Intersection Improvements - SC 187 at Whitehall Road Extension	Anderson	ANATS	\$3,000 CON							\$3,000	\$0
Midway Road, Harriett Circle and Crestview Road Intersection Improvement	Anderson	ANATS	\$400 RW	\$2,500 CON						\$2,900	\$0
Multi-Use Path	Anderson	ANATS	\$4,000 CON							\$4,000	\$0
Quinn @ Railroad Intersection Improvement	Anderson	ANATS								\$0	\$1,285
S. Main @ Shockley Ferry/Lewis St	Anderson	ANATS	\$275 PE	\$250 RW		\$940 CON				\$1,465	\$0
Whitner St @ I Street	Anderson	ANATS								\$0	\$1,445




Dollar amounts are reported in 1000's.

11/10/2020 6:15 PM Page 1 of 13

System Upgrade - Urban

11/10/2020 6:15 PM Page 2 of 13

	County	COG/MPO	2021 Planned	2022 Planned	2023 Planned	2024 Planned	2025 Planned	2026 Planned	2027 Planned	STIP Cost (2021-2027)	Remaining Cost (2028+)
ARTS											
Hitchcock Parkway	Aiken	ARTS	\$8,200 CON							\$8,200	\$0
SC 126	Aiken	ARTS	\$12,000 CON (ACC)							\$12,000	\$0
SC 19 (Whiskey Road) at Old Whiskey Rd/White Pond Road	Aiken	ARTS	\$1,250 CON							\$1,250	\$0



Dollar amounts are reported in 1000's.

Highway

Highway

2022 2023 2024 2025 2027 Remaining Cost 2021 2026 STIP Cost County COG/MPO Planned Planned Planned Planned Planned Planned Planned (2021-2027) (2028+) CHATS Berkeley, CHATS - Regional Park and Ride Charleston, BCD, CHATS \$1,000 CON \$1,000 CON \$2,000 \$0 Development Project Dorchester CHATS - Complete Streets - Moncks CHATS \$930 CON \$930 so Berkeley Corner Signal Improvements Clements Ferry Road - Phase II Berkeley CHATS \$9,000 CON (ACC) \$9,000 CON (ACC) \$18,000 \$0 Berkeley, CHATS Management & Implemenation -CHATS \$31 PL \$31 \$0 Charleston, Long Range Transporation Plan FY2021 Darlington Berkeley, CHATS \$38 PL \$38 PL \$76 \$0 CHATS - Bike/Pedestrian & Safety Charleston. Dorchester Berkeley, CHATS - Regional Freight Plan Charleston, CHATS \$31 PL \$31 PL \$62 \$0 Dorchester Berkeley, CHATS - Regional Intelligent CHATS \$63 PL \$63 PL \$126 \$0 Charleston, Transportation System (ITS) Plan Dorchester Berkeley, CHATS - Transportation CHATS \$63 PL \$63 \$0 Charleston, Modeling/Simulation System Dorchester Berkeley, CHATS Management & Implemenation -CHATS \$31 PL \$31 so Charleston. Long Range Transporation Plan FY2022 Dorchester CHATS -Management & Implementation Berkeley, of Congestion Management Plan Charleston, CHATS \$31 PL \$31 \$0 FY2021 Dorchester CHATS - Management & Implementation Berkeley, of Congestion Management Plan Charleston, CHATS \$31 PL \$31 \$0 FY2022 Dorchester Berkeley, CHATS Regional Bike/Ped Plan CHATS \$31 PL \$31 \$0 Charleston. Maintenance & Implementation Dorchester Berkeley, CHATS Regional Bike/Ped Plan Charleston, CHATS \$31 PL \$31 \$0 Maintenance & Implementation FY 21 Dorchester Berkeley, ITS System Implementation CHATS \$1,000 CON \$1,000 CON \$2,000 \$0 Charleston, Dorchester Berkeley, Regional Transit Framework Plan Charleston, CHATS \$31 PL \$31 PL \$62 \$0 Dorchester Complete Streets - Daniel Island Charleston CHATS \$200 CON \$200 \$0 Improvements Folly Road Complete Streets Project CHATS \$1,500 CON \$1,500 \$0 Charleston Maybank Highway Complete Streets \$988 CON \$0 Charleston CHATS \$988 and Safety Improvement Project

Pending Changes Submitted Changes Approved Changes

Dollar amounts are reported in 1000's.


11/10/2020 6:15 PM Page 3 of 13

Highway

11/10/2020 6:15 PM Page 4 of 13

System Upgrade - Urban


	County	COG/MPO	2021 Planned	2022 Planned	2023 Planned	2024 Planned	2025 Planned	2026 Planned	2027 Planned	STIP Cost (2021-2027)	Remaining Cost (2028+)
Sweetgrass Basket Parkway - Phase 4B	Charleston	CHATS	\$3,261 RW		\$8,154 CON					\$11,416	\$0
Phase III Berlin Myers Parkway	Dorchester	CHATS	\$24,000 CON (AC) \$12,500 CON		\$12,000 CON (ACC)					\$36,500	\$0
US 78 - Phase III (West of Old Orangeburg Rd (S-22) to Berlin Myers Parkway)	Dorchester	CHATS	\$4,557 RW							\$4,557	SO



Dollar amounts are reported in 1000's.

Highway

	County	COG/MPO	2021 Planned	2022 Planned	2023 Planned	2024 Planned	2025 Planned	2026 Planned	2027 Planned	STIP Cost (2021-2027)	Remaining Cost (2028+)
COATS											
Interchange Improvement - I-26 at US 21 (Exit 119)	Lexington	COATS	\$1,700 RW							\$1,700	\$0
S-48 (Columbia Avenue)	Lexington	COATS	\$5,000 RW	\$5,000 RW \$24,525 CON (AC) \$8,175 CON	\$8,175 CON (ACC)	\$8,175 CON (ACC)	\$8,175 CON (ACC)			\$42,700	\$0
*Leesburg Road (SC 262)	Richland	COATS	\$28,164 CON (AC) \$14,082 CON	\$14,082 CON (ACC)	\$14,082 CON (ACC)					\$42,246	\$0
Assembly Street Phase II (Pendleton Street to Lady Street)	Richland	COATS		\$3,000 CON						\$3,000	\$0
Intersection Improvements - SC 262 (Leesburg Road) at Patricia Drive	Richland	COATS	\$1,400 CON (AC) \$700 CON	\$700 CON (ACC)	\$700 CON (ACC)					\$2,100	\$0



Dollar amounts are reported in 1000's.

11/10/2020 6:15 PM Page 5 of 13

Remaining Cost (2028+) 2021 2022 2023 2024 2025 2026 2027 STIP Cost County COG/MPO Planned Planned Planned Planned Planned Planned Planned (2021-2027) FLATS \$25 PL David H. Mcleod Blvd. \$25 Radio Dr./Ebenezer Rd. \$50 PL \$50 S. Irby & Second Loop Rd. & Pamplico \$50 PL \$50 Hwy

Highway

Pending Changes	
Submitted Changes	
Approved Changes	

Dollar amounts are reported in 1000's.

11/10/2020 6:15 PM Page 6 of 13 System Upgrade - Urban

\$0

\$0

\$0

Highway

	County	COG/MPO	2021 Planned	2022 Planned	2023 Planned	2024 Planned	2025 Planned	2026 Planned	2027 Planned	STIP Cost (2021-2027)	Remaining Cost (2028+)
GPATS											
Augusta Street Area Bike	Greenville	GPATS		\$200 PL						\$200	\$0
Batesville Road (S-164) (Phase II) (Pelham Road to Pelham Road to the Parkway)	Greenville	GPATS				\$1,900 RW	\$8,500 CON (AC) \$2,500 CON	\$8,500 CON (ACC)		\$12,900	\$0
Butler Road (S-107) (Bridges Road to US 276)	Greenville	GPATS	\$1,000 RW		\$4,500 CON \$10,000 CON (AC)	\$10,000 CON (ACC)				\$15,500	\$0
Garlington Road from SC 146 to Roper Mountain Road	Greenville	GPATS		\$300 PL						\$300	\$0
Greer Taylors Greenway	Greenville	GPATS					\$25 PL			\$25	\$0
Grove Road from US 25 to W. Faris Road	Greenville	GPATS		\$500 PL						\$500	\$0
Haywood Road and Pelham Road	Greenville	GPATS		\$250 PL						\$250	\$0
Laurens Road Improvements (I-85 to Innovation Drive)	Greenville	GPATS					\$40 PL			\$40	\$0
Mauldin Golden Strip Gateway	Greenville	GPATS		\$150 PL						\$150	so
Pleasantburg Drive and Rutherford Road	Greenville	GPATS		\$250 PL						\$250	\$0
Roper Mountain Extension (S-547) (Pelham Road to Roper Mountain Road)	Greenville	GPATS	\$5,500 CON (ACC)							\$5,500	50
Roper Mountain Road (S-548) (Roper Mountain Rd Extension (S-547) to Garlington Rd)	Greenville	GPATS	\$4,500 CON (ACC)							\$4,500	\$0
SC 253 (E Blue Ridge Rd) @ US 276 (Poinsett Hwy) Intersection Improvement	Greenville	GPATS					\$35 PL			\$35	\$0
Traffic Signal Retiming Corridor - East Butler (Mauldin)	Greenville	GPATS	\$70 CON							\$70	\$0
Traffic Signal Retiming Corridor - Fairview Road (Simpsonville)	Greenville	GPATS	\$90 CON							\$90	\$0
Traffic Signal Retiming Corridor - US 276 (Cherrydale)	Greenville	GPATS	\$80 CON							\$80	50
Travelers Rest Shared Use Path	Greenville	GPATS					\$20 PL			\$20	\$0
US 123 Academy St. Improvements (Pendleton St to Washington Ave)	Greenville	GPATS					\$60 PL			\$60	\$0
US 25 (White Horse Rd) @ SC 253 (W Blue Ridge Rd) Intersection Improvements	Greenville	GPATS					\$25 PL			\$25	\$0
US 29/Mills Avenue from Augusta Street to Stevens Street	Greenville	GPATS		\$500 PL						\$500	\$0
Woodruff Road Parallel	Greenville	GPATS		\$28,350 RW (AC) \$8,750 RW	\$9,450 RW (ACC)	\$9,450 RW (ACC)	\$9,450 RW (ACC)		\$76,000 CON	\$113,100	\$0
City of Easley Doodle Trail Extension	Pickens	GPATS		\$150 PL						\$150	\$0



Dollar amounts are reported in 1000's.

11/10/2020 6:15 PM Page 7 of 13

Highway

	County	COG/MPO	2021 Planned	2022 Planned	2023 Planned	2024 Planned	2025 Planned	2026 Planned	2027 Planned	STIP Cost (2021-2027)	Remaining Cost (2028+)
Clemson-Central Green Crescent Connector	Pickens	GPATS		\$150 PL						\$150	\$0
Intersection Improvements - SC 183 at Jameson Road	Pickens	GPATS			\$2,000 CON					\$2,000	\$0
Traffic Signal Retiming Corridor - SC 93 (Clemson)	Pickens	GPATS	\$50 CON							\$50	\$0




Dollar amounts are reported in 1000's.

11/10/2020 6:15 PM Page 8 of 13

Highway

	County	COG/MPO	2021 Planned	2022 Planned	2023 Planned	2024 Planned	2025 Planned	2026 Planned	2027 Planned	STIP Cost (2021-2027)	Remaining Cost (2028+)
GSATS											
Black River Road	Georgetown	GSATS	\$450 RW				\$4,100 CON			\$4,550	\$0
Riverwood Dr. & Old Kings Hwy	Georgetown	GSATS	\$325 RW		\$4,000 CON					\$4,325	\$0
Broadway/Oak/9th Ave. N. Myrtle Beach	Horry	GSATS					\$325 RW	\$3,350 CON		\$3,675	\$0
S-57 & S-111 Intersection Improvement	Horry	GSATS	\$2,350 CON							\$2,350	\$0
Tournament Blvd. & McDowell Shortcut	Horry	GSATS	\$600 RW	\$3,650 CON						\$4,250	\$0
US 17 and 27th Avenue S North Myrtle Beach	Horry	GSATS		\$200 RW			\$1,400 CON			\$1,600	\$0
US 17 Bypass (Shetland to Backgate)	Horry	GSATS		\$4,700 CON \$7,500 CON (AC)	\$7,500 CON (ACC)					\$12,200	\$0
US 378 and 16th Avenue Conway	Horry	GSATS		\$188 RW			\$1,750 CON			\$1,938	\$0



Dollar amounts are reported in 1000's.

11/10/2020 6:15 PM Page 9 of 13

Highway

	County	COG/MPO	2021 Planned	2022 Planned	2023 Planned	2024 Planned	2025 Planned	2026 Planned	2027 Planned	STIP Cost (2021-2027)	Remaining Cost (2028+)
RFATS											
Intersection Improvements - US 521 at Marvin Road Intersection	Lancaster	RFATS	\$2,843 CON							\$2,843	\$0
Celanese/Cherry Rd/ I-77 Interchange (Exits 82 A, B, C)	York	RFATS	\$2,000 RW		\$12,000 CON					\$14,000	\$0
SC 160/I-77 Interchange Reconfiguration	York	RFATS	\$5,500 RW	\$17,887 CON (AC)		\$17,887 CON (ACC)				\$23,387	\$0



Dollar amounts are reported in 1000's.

11/10/2020 6:15 PM Page 10 of 13

System Upgrade - Urban

Highway

	County	COG/MPO	2021 Planned	2022 Planned	2023 Planned	2024 Planned	2025 Planned	2026 Planned	2027 Planned	STIP Cost (2021-2027)	Remaining Cost (2028+)
SPATS											
City of Spartanburg Traffic Signal Systems - US 29/Pine St System Retiming	Spartanburg	SPATS		\$85 CON						\$85	so
City of Spartanburg Traffic Signal Systems - N. Church St System Retiming	Spartanburg	SPATS	\$120 CON							\$120	\$0
City of Spartanburg Traffic Signal Systems - N. Pine St System Retiming	Spartanburg	SPATS		\$85 CON						\$85	\$0
City of Spartanburg Traffic Signal Systems - SC 290/SC 296 System Retiming	Spartanburg	SPATS		\$55 CON						\$55	so
City of Spartanburg Traffic Signal Systems - SC 9 at Mudcreek, SC 9 at SC 292 Retiming	Spartanburg	SPATS			\$70 CON					\$70	\$0
City of Spartanburg Traffic Signal Systems - SC 9 Retiming (11 Intersections)	Spartanburg	SPATS			\$175 CON					\$175	so
City of Spartanburg Traffic Signal Systems - Spartanburg CBD Retiming	Spartanburg	SPATS		\$85 CON						\$85	\$0
City of Spartanburg Traffic Signal Systems - US 29 (City) Retiming	Spartanburg	SPATS			\$85 CON					\$85	\$0
Country Club Road Corridor Project	Spartanburg	SPATS	\$11,000 CON							\$11,000	\$0
Intersection Improvements - Blackstock Rd. and College Dr.	Spartanburg	SPATS			\$30 PL	\$470 PE		\$600 RW	\$3,000 CON	\$4,100	\$0
Intersection Improvements - SC 101 and Rogers Bridge Rd	Spartanburg	SPATS			\$20 PL	\$330 PE		\$100 RW		\$450	\$675
Intersection Improvements - SC 129 and Holly Springs Rd	Spartanburg	SPATS	\$1,150 CON							\$1,150	\$0
Intersection Improvements - SC 215 (Blackstock Rd.) and SC 296 (Reidville Rd.)	Spartanburg	SPATS	\$30 PL	\$300 PE		\$200 RW	\$1,200 CON			\$1,730	so
Intersection Improvements - SC 296 (Reidville Rd.) and Anderson Mill Rd	Spartanburg	SPATS	\$30 PL	\$320 PE	\$500 RW	\$1,350 CON				\$2,200	50
Intersection Improvements - SC 358 and Pine Ridge Rd	Spartanburg	SPATS	\$3,050 CON							\$3,050	\$0
Intersection Improvements - SC 85 and I-585/Hearon Circle	Spartanburg	SPATS	\$40 PL	\$660 PE	\$1,000 RW	\$6,000 CON				\$7,700	\$0
Intersection Improvements - SC 9 (Boiling Springs Rd) and 4th St./Shoally Creek Rd.	Spartanburg	SPATS	\$1,200 RW	\$2,700 CON						\$3,900	\$0
Intersection Improvements - SC 9 (Boiling Springs Rd.) and Parris Bridge Rd	Spartanburg	SPATS		\$30 PL	\$270 PE		\$250 RW		\$1,800 CON	\$2,350	\$0
Intersection Improvements - US 29 and Gap Creek Rd	Spartanburg	SPATS			\$30 PL	\$470 PE		\$700 RW	\$2,600 CON	\$3,800	\$0
Intersection Improvements - US 29 and Pine Ridge Rd	Spartanburg	SPATS	\$1,150 CON							\$1,150	\$0



Dollar amounts are reported in 1000's.

11/10/2020 6:15 PM Page 11 of 13

System Upgrade - Urban

Highway											
	County	COG/MPO	2021 Planned	2022 Planned	2023 Planned	2024 Planned	2025 Planned	2026 Planned	2027 Planned	STIP Cost (2021-2027)	Remaining Cost (2028+)
Wadsworth Trail Phase 5	Spartanburg	SPATS	\$100 PE \$150 RW \$750 CON							\$1,000	\$0

*Denotes Lump Sum project. See Lump Sum Summary for project breakdown.



Dollar amounts are reported in 1000's.

11/10/2020 6:15 PM Page 12 of 13

System Upgrade - Urban

\$8,500

\$17,625

\$8,500

\$150,326

\$190,326

11/10/2020 6:15 PM Page 13 of 13


System Upgrade - Urban

	2021	2022	2023	2024	2025	2026	2027	STIP Cost (2021-2027)	Remaining Cost (2028+)
Total Apportioned (+)	\$92,993	\$92,993	\$92,993	\$92,993	\$92,993	\$92,993	\$92,993	\$650,951	
Total Planned (-)	\$130,115	\$72,321	\$93,741	\$57,672	\$29,355	\$13,250	\$85,150	\$481,604	\$3,405
Total Debt Service (-)	\$15,219	\$4,462						\$19,681	
Total Advancement (+)	\$6,236			\$1,404				\$7,640	
Total Payback (-)	\$4,183	\$11,947	\$3,107	\$2,881	\$1,404			\$23,522	
Difference	(\$50,288)	\$4,263	(\$3,855)	\$33,844	\$62,234	\$79,743	\$7,843	\$133,784	(\$3,405)
Total Planned Breakdown									
Planned Projects	\$99,115	\$45,539	\$32,834	\$12,160	\$11,730	\$4,750	\$85,150	\$291,279	\$3,405

\$45,512

\$10,000

\$60,907



Dollar amounts are reported in 1000's.

Planned Project AC

Planned Project AC Conversion

\$53,564

\$31,000

\$78,262


\$26,782

Highway


	County	COG/MPO	2021 Planned	2022 Planned	2023 Planned	2024 Planned	2025 Planned	2026 Planned	2027 Planned	STIP Cost (2021-2027)
Appalachian Development										
Woodside Streetscape Project	Greenville	GPATS	\$313 CON							\$313
Clemson University Biking & Walking Trail - Segment 2	Pickens	GPATS		\$30 RW	\$220 CON					\$250
Hub City Connector - Bicycle Pedestrian Improvements, Part of Palmetto Trail - Mary Black Rail Trail	Spartanburg	SPATS	\$272 CON							\$272

11/10/2020 6:15 PM Page 1 of 7

Other Allocated Funds




Highway STIP Cost 2021 2022 2023 2024 2025 2026 2027 County COG/MPO Planned Planned Planned Planned Planned Planned Planned (2021-2027) Appropriation \$13,250 LATS \$13,250 CON Cross Island Parkway Toll Conversion Beaufort \$500 RW \$1,100 CON \$1,600 **Bishopville Bypass** Lee Santee Lynches



Dollar amounts are reported in 1000's.

11/10/2020 6:15 PM Page 2 of 7

Highway										
	County	COG/MPO	2021 Planned	2022 Planned	2023 Planned	2024 Planned	2025 Planned	2026 Planned	2027 Planned	STIP Cost (2021-2027)
Earmark										
Operational/Shoulder Improvement - US 21/US 178 BP (Chestnut St)	Orangeburg	Lower Savannah	\$8,250 CON							\$8,250



Dollar amounts are reported in 1000's.

11/10/2020 6:15 PM Page 3 of 7

2021-2027 2025 2026 2027 STIP Cost Planned Planned (2021-2027)

Highway										
	County	COG/MPO	2021 Planned	2022 Planned	2023 Planned	2024 Planned	2025 Planned	2026 Planned	2027 Planned	STIP Cost (2021-2027)
INFRA										
I-77 Panther's Interchange (MM81)	York	RFATS	\$34,598 CON							\$34,598




Dollar amounts are reported in 1000's.

11/10/2020 6:15 PM Page 4 of 7

11/10/2020 6:15 PM Page 5 of 7

Other Allocated Funds

	County	COG/MPO	2021 Planned	2022 Planned	2023 Planned	2024 Planned	2025 Planned	2026 Planned	2027 Planned	STIP Cost (2021-2027)
SAFETEA-LU										
West Georgia Road (S-272) from Neely Ferry Road to Fork Shoals Road	Greenville	GPATS		\$250 RW		\$2,211 CON				\$2,461
Hub City Connector - Bicycle Pedestrian Improvements, Part of Palmetto Trail - Mary Black Rail Trail	Spartanburg	SPATS	\$791 CON							\$791



Dollar amounts are reported in 1000's.

Highway

Highway										
	County	COG/MPO	2021 Planned	2022 Planned	2023 Planned	2024 Planned	2025 Planned	2026 Planned	2027 Planned	STIP Cost (2021-2027)
USDOT Build Grant										
Ashley River Crossing Bike and Pedestrian Bridge			\$18,150 CON							\$18,150

*Denotes Lump Sum project. See Lump Sum Summary for project breakdown.



Dollar amounts are reported in 1000's.

11/10/2020 6:15 PM Page 6 of 7

11/10/2020 6:15 PM Page 7 of 7

Other Allocated Funds

	2021	2022	2023	2024	2025	2026	2027	STIP Cost (2021-2027)
Total Apportioned (+)								
Total Planned (-)	\$75,622	\$780	\$220	\$3,311				\$79,933
Total Debt Service (-)								
Total Advancement (+)								
Total Payback (-)								
Difference	(\$75,622)	(\$780)	(\$220)	(\$3,311)	\$0	\$0	\$0	(\$79,933)

Total Planned Breakdown

Planned Projects	\$75,622	\$780	\$220	\$3,311	\$0	\$0	\$0	\$79,934
Planned Project AC								
Planned Project AC Conversion								



STIP Cost 2021 2022 2023 2024 2025 2026 2027 County COG/MPO Planned Planned Planned Planned Planned Planned Planned (2021-2027) Metro PL \$4,247 PL \$29,727 *Planning-Statewide-MPO



Highway

Dollar amounts are reported in 1000's.

11/10/2020 6:15 PM Page 1 of 3

Planning

Highway

	County	COG/MPO	2021 Planned	2022 Planned	2023 Planned	2024 Planned	2025 Planned	2026 Planned	2027 Planned	STIP Cost (2021-2027)
Statewide SPR										
*Planning-Statewide-SPR			\$17,098 PL	\$119,689						

*Denotes Lump Sum project. See Lump Sum Summary for project breakdown.



Dollar amounts are reported in 1000's.

11/10/2020 6:15 PM

Page 2 of 3 Planning

11/10/2020 6:15 PM Page 3 of 3

Planning

	2021	2022	2023	2024	2025	2026	2027	STIP Cost (2021-2027)
Total Apportioned (+)	\$21,345	\$21,345	\$21,345	\$21,345	\$21,345	\$21,345	\$21,345	\$149,415
Total Planned (-)	\$21,345	\$21,345	\$21,345	\$21,345	\$21,345	\$21,345	\$21,345	\$149,415
Total Debt Service (-)								
Total Advancement (+)								
Total Payback (-)								
Difference	\$0	\$0	\$0	\$0	\$0	\$0	\$0	\$0
Total Planned Breakdown								

Planned Projects	\$21,345	\$21,345	\$21,345	\$21,345	\$21,345	\$21,345	\$21,345	\$149,416
Planned Project AC								
Planned Project AC Conversion								



Dollar amounts are reported in 1000's.

Highway

11/10/2020 6:15 PM Page 1 of 6

Preventative Maintenance & Operations


Highway										
	County	COG/MPO	2021 Planned	2022 Planned	2023 Planned	2024 Planned	2025 Planned	2026 Planned	2027 Planned	STIP Cost (2021-2027)
Bridge Rehab										
*Statewide Bridge Preventative Maintenance			\$19,250 CON	\$134,750						



11/10/2020 6:15 PM Page 2 of 6

Preventative Maintenance & Operations


Highway										
	County	COG/MPO	2021 Planned	2022 Planned	2023 Planned	2024 Planned	2025 Planned	2026 Planned	2027 Planned	STIP Cost (2021-2027)
Guardrail										
*Interstate - Operations/Traffic Engineering - Cable Barrier			\$4,000 CON							\$4,000
*Interstate - Operations/Traffic Engineering - Guardrail			\$3,000 CON	\$3,000 CON						\$6,000
*Statewide Guardrail Repair Contract			\$2,000 CON	\$6,000 CON	\$9,000 CON	\$53,000				



11/10/2020 6:15 PM Page 3 of 6

Preventative Maintenance & Operations


Highway										
	County	COG/MPO	2021 Planned	2022 Planned	2023 Planned	2024 Planned	2025 Planned	2026 Planned	2027 Planned	STIP Cost (2021-2027)
Operations & Maintenance										
*Statewide Operations & Maintenance			\$519,347 CON	\$531,797 CON	\$511,242 CON	\$510,681 CON	\$510,114 CON	\$509,542 CON	\$508,964 CON	\$3,601,687



11/10/2020 6:15 PM Page 4 of 6

Preventative Maintenance & Operations

8										
	County	COG/MPO	2021 Planned	2022 Planned	2023 Planned	2024 Planned	2025 Planned	2026 Planned	2027 Planned	STIP Cost (2021-2027)
Signals										
*Signal Upgrade and New Installation			\$625 PE \$10,500 CON	\$77,875						



Dollar amounts are reported in 1000's.

Highway

County COG/MPO 2021 2022 2023 2024 2025 2026 2027 STIP Cost

	county	000,111.0	Planned	(2021-2027)						
Signing & Marking										
*Signing and Marking			\$275 PE \$8,600 CON	\$62,125						

*Denotes Lump Sum project. See Lump Sum Summary for project breakdown.

Highway



Dollar amounts are reported in 1000's.

11/10/2020 6:15 PM Page 5 of 6

Preventative Maintenance & Operations


Preventative Maintenance & Operations

11/10/2020 6:15 PM Page 6 of 6

	2021	2022	2023	2024	2025	2026	2027	STIP Cost (2021-2027)
Total Apportioned (+)	\$567,597	\$580,047	\$559,492	\$558,931	\$558,364	\$557,792	\$557,214	\$3,939,437
Total Planned (-)	\$567,597	\$580,047	\$559,491	\$558,930	\$558,364	\$557,791	\$557,213	\$3,939,433
Total Debt Service (-)								
Total Advancement (+)								
Total Payback (-)								
Difference	\$0	\$0	\$1	\$1	\$0	\$1	\$1	\$4

Total Planned Breakdown

Planned Projects	\$567,597	\$580,047	\$559,492	\$558,931	\$558,364	\$557,792	\$557,214	\$3,939,437
Planned Project AC								
Planned Project AC Conversion								



Highway

	County	COG/MPO	2021 Planned	2022 Planned	2023 Planned	2024 Planned	2025 Planned	2026 Planned	2027 Planned	STIP Cost (2021-2027)
FA Secondaries										
*Cherokee County Pavements	Cherokee	Appalachian	\$1,376 CON	\$1,927 CON	\$12,939					
*Oconee County Pavements	Oconee	Appalachian	\$1,964 CON	\$2,749 CON	\$18,461					
*Anderson County Pavements	Anderson	Appalachian, ANATS	\$3,976 CON	\$5,567 CON	\$37,378					
*Greenville County Pavements	Greenville	Appalachian, GPATS	\$5,971 CON	\$8,360 CON	\$56,128					
*Pickens County Pavements	Pickens	Appalachian, GPATS	\$2,121 CON	\$2,969 CON	\$19,938					
*Spartanburg County Pavements	Spartanburg	Appalachian, GPATS	\$3,964 CON	\$5,550 CON	\$37,262					
*Berkeley County Pavements	Berkeley	BCD, CHATS	\$2,087 CON	\$2,922 CON	\$19,618					
*Charleston County Pavements	Charleston	BCD, CHATS	\$2,663 CON	\$3,728 CON	\$25,028					
*Dorchester County Pavements	Dorchester	BCD, CHATS	\$1,421 CON	\$1,989 CON	\$13,354					
*Chester County Pavements	Chester	Catawba	\$993 CON	\$1,390 CON	\$1,390 CON	\$1,390 CON	\$1,390 CON	\$1,390 CON	\$1,390 CON	\$9,333
*Lancaster County Pavements	Lancaster	Catawba	\$2,941 CON	\$4,118 CON	\$27,648					
*Union County Pavements	Union	Catawba	\$1,431 CON	\$2,003 CON	\$13,450					
*York County Pavements	York	Catawba, RFATS	\$3,215 CON	\$4,501 CON	\$30,224					
*Newberry County Pavements	Newberry	Central Midlands	\$2,076 CON	\$2,907 CON	\$19,518					
*Fairfield County Pavements	Fairfield	Central Midlands, COATS	\$1,663 CON	\$2,328 CON	\$15,629					
*Lexington County Pavements	Lexington	Central Midlands, COATS	\$4,274 CON	\$5,984 CON	\$40,179					
*Richland County Pavements	Richland	Central Midlands, COATS	\$4,433 CON	\$6,207 CON	\$41,673					
*Colleton County Pavements	Colleton	Lowcountry	\$1,781 CON	\$2,493 CON	\$16,739					
*Hampton County Pavements	Hampton	Lowcountry	\$1,126 CON	\$1,576 CON	\$10,582					
*Jasper County Pavements	Jasper	Lowcountry	\$706 CON	\$988 CON	\$6,637					
*Beaufort County Pavements	Beaufort	Lowcountry, LATS	\$1,262 CON	\$1,767 CON	\$11,862					
*Allendale County Pavements	Allendale	Lower Savannah	\$821 CON	\$1,149 CON	\$1,149 CON	\$1,149 CON	\$1,149 CON	\$1,149 CON	\$1,149 CON	\$7,714
*Bamberg County Pavements	Bamberg	Lower Savannah	\$1,096 CON	\$1,534 CON	\$10,299					
*Barnwell County Pavements	Barnwell	Lower Savannah	\$1,406 CON	\$1,968 CON	\$13,215					
*Orangeburg County Pavements	Orangeburg	Lower Savannah	\$2,287 CON	\$3,201 CON	\$21,496					
*Aiken County Pavements	Aiken	Lower Savannah, ARTS	\$3,942 CON	\$5,519 CON	\$37,054					
*Calhoun County Pavements	Calhoun	Lower Savannah, COATS	\$765 CON	\$1,071 CON	\$1,071 CON	\$1,071 CON	\$1,071 CON	\$1,071 CON	\$1,071 CON	\$7,194



Dollar amounts are reported in 1000's.

11/10/2020 6:15 PM Page 1 of 9

Pavements

11/10/2020 6:15 PM Page 2 of 9

Pavements

	County	COG/MPO	2021 Planned	2022 Planned	2023 Planned	2024 Planned	2025 Planned	2026 Planned	2027 Planned	STIP Cost (2021-2027)
*Chesterfield County Pavements	Chesterfield	Pee Dee	\$2,401 CON	\$3,361 CON	\$22,567					
*Dillon County Pavements	Dillon	Pee Dee	\$1,115 CON	\$1,561 CON	\$10,479					
*Marion County Pavements	Marion	Pee Dee	\$638 CON	\$894 CON	\$6,000					
*Marlboro County Pavements	Marlboro	Pee Dee	\$1,404 CON	\$1,966 CON	\$13,197					
*Darlington County Pavements	Darlington	Pee Dee, FLATS	\$2,672 CON	\$3,740 CON	\$25,112					
*Florence County Pavements	Florence	Pee Dee, FLATS	\$4,018 CON	\$5,625 CON	\$37,770					
*Clarendon County Pavements	Clarendon	Santee Lynches	\$2,068 CON	\$2,895 CON	\$19,438					
*Lee County Pavements	Lee	Santee Lynches	\$1,798 CON	\$2,517 CON	\$16,898					
*Kershaw County Pavements	Kershaw	Santee Lynches, COATS	\$2,359 CON	\$3,303 CON	\$22,175					
*Sumter County Pavements	Sumter	Santee Lynches, SUATS	\$2,594 CON	\$3,632 CON	\$24,385					
*Abbeville County Pavements	Abbeville	Upper Savannah	\$1,254 CON	\$1,756 CON	\$11,792					
*Edgefield County Pavements	Edgefield	Upper Savannah	\$1,608 CON	\$2,251 CON	\$15,113					
*Greenwood County Pavements	Greenwood	Upper Savannah	\$2,027 CON	\$2,838 CON	\$19,053					
*McCormick County Pavements	McCormick	Upper Savannah	\$948 CON	\$1,327 CON	\$1,327 CON	\$1,327 CON	\$1,327 CON	\$1,327 CON	\$1,327 CON	\$8,909
*Saluda County Pavements	Saluda	Upper Savannah	\$1,243 CON	\$1,740 CON	\$11,682					
*Laurens County Pavements	Laurens	Upper Savannah, GPATS	\$2,350 CON	\$3,290 CON	\$22,090					
*Williamsburg County Pavements	Williamsburg	Waccamaw	\$2,223 CON	\$3,112 CON	\$20,897					
*Georgetown County Pavements	Georgetown	Waccamaw, GSATS	\$1,553 CON	\$2,174 CON	\$14,596					
*Horry County Pavements	Horry	Waccamaw, GSATS	\$3,968 CON	\$5,555 CON	\$37,298					

Pending Changes Submitted Changes Approved Changes

Highway

Highway

	County	COG/MPO	2021 Planned	2022 Planned	2023 Planned	2024 Planned	2025 Planned	2026 Planned	2027 Planned	STIP Cost (2021-2027)
Interstates										
*Interstate Preventative Maintenance				\$150,000 CON	\$900,000					
Pavement Reconstruction I-20 Exit 1 to Exit 5	Aiken	ARTS	\$35 PL							\$35
Pavement Reconstruction I-26 (MM 172 to MM182)	Dorchester	BCD	\$35 PL							\$35
*1-26 (near MM 74 to MM 85) (EB/WB)	Newberry	Central Midlands	\$100,000 CON							\$100,000
Indian Creek Twin Bridges over I-26	Newberry	Central Midlands	\$25 RW \$900 CON							\$925
S-36-32 (Jalapa Road) Bridge Jacking	Newberry	Central Midlands	\$25 RW \$900 CON							\$925
S-36-44 (Mt. Bethel Garmany Road) Bridge Jacking	Newberry	Central Midlands	\$1,000 CON							\$1,000
S-36-81 (Old Whitmire Highway) Bridge Jacking	Newberry	Central Midlands	\$1,000 CON							\$1,000
SC 121 Bridge Jacking	Newberry	Central Midlands	\$25 RW \$1,000 CON							\$1,025
I-26 widening from near SC 202 (Exit 85) to near US 176 (Exit 101)	Lexington, Newberry, Richland	Central Midlands, COATS	\$50,000 CON (ACC)							\$50,000
I-77 (near MM 22 to near MM 27) (NB)	Richland	COATS	\$9,100 CON							\$9,100
I-95 Resurfacing (near MM 33 to near MM 68 (NB/SB)	Colleton, Hampton, Jasper	Lowcountry	\$82,000 CON							\$82,000
I-95 (Near MM 171 to near MM 193) (SB)	Dillon, Florence	Pee Dee, FLATS	\$50,000 CON							\$50,000

Pending Changes Submitted Changes Approved Changes

Dollar amounts are reported in 1000's.

11/10/2020 6:15 PM Page 3 of 9

Pavements

Highway

	County	COG/MPO	2021 Planned	2022 Planned	2023 Planned	2024 Planned	2025 Planned	2026 Planned	2027 Planned	STIP Cost (2021-2027)
Non-FA Secondaries										
*Cherokee County Pavements	Cherokee	Appalachian	\$1,661 CON	\$1,661 CON	\$1,661 CON	\$1,661 CON	\$1,661 CON	\$1,661 CON	\$1,661 CON	\$11,625
*Oconee County Pavements	Oconee	Appalachian	\$1,589 CON	\$1,589 CON	\$1,589 CON	\$1,589 CON	\$1,589 CON	\$1,589 CON	\$1,589 CON	\$11,122
*Anderson County Pavements	Anderson	Appalachian, ANATS	\$1,854 CON	\$1,854 CON	\$1,854 CON	\$1,854 CON	\$1,854 CON	\$1,854 CON	\$1,854 CON	\$12,976
*Greenville County Pavements	Greenville	Appalachian, GPATS	\$1,889 CON	\$1,889 CON	\$1,889 CON	\$1,889 CON	\$1,889 CON	\$1,889 CON	\$1,889 CON	\$13,224
*Pickens County Pavements	Pickens	Appalachian, GPATS	\$995 CON	\$995 CON	\$995 CON	\$995 CON	\$995 CON	\$995 CON	\$995 CON	\$6,966
*Spartanburg County Pavements	Spartanburg	Appalachian, GPATS	\$1,984 CON	\$1,984 CON	\$1,984 CON	\$1,984 CON	\$1,984 CON	\$1,984 CON	\$1,984 CON	\$13,888
S-98 (Halfway Creek Road) (Steed Creek Road (S-10-1032) to 3.0 miles South of Steed Creek Road)	Charleston	BCD	\$71 PE \$129 CON							\$200
*Berkeley County Pavements	Berkeley	BCD, CHATS	\$2,127 CON	\$2,127 CON	\$2,127 CON	\$2,127 CON	\$2,127 CON	\$2,127 CON	\$2,127 CON	\$14,892
*Charleston County Pavements	Charleston	BCD, CHATS	\$2,464 CON	\$2,464 CON	\$2,464 CON	\$2,464 CON	\$2,464 CON	\$2,464 CON	\$2,464 CON	\$17,249
*Dorchester County Pavements	Dorchester	BCD, CHATS	\$1,404 CON	\$1,404 CON	\$1,404 CON	\$1,404 CON	\$1,404 CON	\$1,404 CON	\$1,404 CON	\$9,828
*Chester County Pavements	Chester	Catawba	\$1,942 CON	\$1,942 CON	\$1,942 CON	\$1,942 CON	\$1,942 CON	\$1,942 CON	\$1,942 CON	\$13,591
*Lancaster County Pavements	Lancaster	Catawba	\$1,560 CON	\$1,560 CON	\$1,560 CON	\$1,560 CON	\$1,560 CON	\$1,560 CON	\$1,560 CON	\$10,923
*Union County Pavements	Union	Catawba	\$1,244 CON	\$1,244 CON	\$1,244 CON	\$1,244 CON	\$1,244 CON	\$1,244 CON	\$1,244 CON	\$8,709
*York County Pavements	York	Catawba, RFATS	\$2,580 CON	\$2,580 CON	\$2,580 CON	\$2,580 CON	\$2,580 CON	\$2,580 CON	\$2,580 CON	\$18,060
*Newberry County Pavements	Newberry	Central Midlands	\$1,688 CON	\$1,688 CON	\$1,688 CON	\$1,688 CON	\$1,688 CON	\$1,688 CON	\$1,688 CON	\$11,816
*Fairfield County Pavements	Fairfield	Central Midlands, COATS	\$1,360 CON	\$1,360 CON	\$1,360 CON	\$1,360 CON	\$1,360 CON	\$1,360 CON	\$1,360 CON	\$9,520
*Lexington County Pavements	Lexington	Central Midlands, COATS	\$3,075 CON	\$3,075 CON	\$3,075 CON	\$3,075 CON	\$3,075 CON	\$3,075 CON	\$3,075 CON	\$21,525
*Richland County Pavements	Richland	Central Midlands, COATS	\$3,295 CON	\$3,295 CON	\$3,295 CON	\$3,295 CON	\$3,295 CON	\$3,295 CON	\$3,295 CON	\$23,067
*Colleton County Pavements	Colleton	Lowcountry	\$2,289 CON	\$2,289 CON	\$2,289 CON	\$2,289 CON	\$2,289 CON	\$2,289 CON	\$2,289 CON	\$16,021
*Hampton County Pavements	Hampton	Lowcountry	\$1,284 CON	\$1,284 CON	\$1,284 CON	\$1,284 CON	\$1,284 CON	\$1,284 CON	\$1,284 CON	\$8,985
*Jasper County Pavements	Jasper	Lowcountry	\$922 CON	\$922 CON	\$922 CON	\$922 CON	\$922 CON	\$922 CON	\$922 CON	\$6,456
*Beaufort County Pavements	Beaufort	Lowcountry, LATS	\$1,047 CON	\$1,047 CON	\$1,047 CON	\$1,047 CON	\$1,047 CON	\$1,047 CON	\$1,047 CON	\$7,326
*Allendale County Pavements	Allendale	Lower Savannah	\$1,163 CON	\$1,163 CON	\$1,163 CON	\$1,163 CON	\$1,163 CON	\$1,163 CON	\$1,163 CON	\$8,141
*Bamberg County Pavements	Bamberg	Lower Savannah	\$1,184 CON	\$1,184 CON	\$1,184 CON	\$1,184 CON	\$1,184 CON	\$1,184 CON	\$1,184 CON	\$8,289
*Barnwell County Pavements	Barnwell	Lower Savannah	\$1,171 CON	\$1,171 CON	\$1,171 CON	\$1,171 CON	\$1,171 CON	\$1,171 CON	\$1,171 CON	\$8,197
*Orangeburg County Pavements	Orangeburg	Lower Savannah	\$3,511 CON	\$3,511 CON	\$3,511 CON	\$3,511 CON	\$3,511 CON	\$3,511 CON	\$3,511 CON	\$24,575



Dollar amounts are reported in 1000's.

11/10/2020 6:15 PM Page 4 of 9

Pavements

11/10/2020 6:15 PM Page 5 of 9

Pavements

	County	COG/MPO	2021 Planned	2022 Planned	2023 Planned	2024 Planned	2025 Planned	2026 Planned	2027 Planned	STIP Cost (2021-2027)
*Aiken County Pavements	Aiken	Lower Savannah, ARTS	\$2,989 CON	\$20,920						
*Calhoun County Pavements	Calhoun	Lower Savannah, COATS	\$1,210 CON	\$8,472						
*Chesterfield County Pavements	Chesterfield	Pee Dee	\$2,186 CON	\$15,304						
*Dillon County Pavements	Dillon	Pee Dee	\$1,594 CON	\$11,158						
*Marion County Pavements	Marion	Pee Dee	\$1,113 CON	\$7,794						
*Marlboro County Pavements	Mariboro	Pee Dee	\$1,110 CON	\$7,770						
*Darlington County Pavements	Darlington	Pee Dee, FLATS	\$2,205 CON	\$15,437						
*Florence County Pavements	Florence	Pee Dee, FLATS	\$2,692 CON	\$18,843						
*Clarendon County Pavements	Clarendon	Santee Lynches	\$1,559 CON	\$10,910						
*Lee County Pavements	Lee	Santee Lynches	\$1,089 CON	\$7,621						
*Kershaw County Pavements	Kershaw	Santee Lynches, COATS	\$2,305 CON	\$16,136						
*Sumter County Pavements	Sumter	Santee Lynches, SUATS	\$2,114 CON	\$14,797						
*Abbeville County Pavements	Abbeville	Upper Savannah	\$1,342 CON	\$9,394						
*Edgefield County Pavements	Edgefield	Upper Savannah	\$1,175 CON	\$8,223						
*Greenwood County Pavements	Greenwood	Upper Savannah	\$1,280 CON	\$8,960						
*McCormick County Pavements	McCormick	Upper Savannah	\$1,802 CON	\$12,614						
*Saluda County Pavements	Saluda	Upper Savannah	\$1,394 CON	\$9,760						
*Laurens County Pavements	Laurens	Upper Savannah, GPATS	\$2,020 CON	\$14,137						
*Williamsburg County Pavements	Williamsburg	Waccamaw	\$2,113 CON	\$14,790						
*Georgetown County Pavements	Georgetown	Waccamaw, GSATS	\$1,330 CON	\$9,312						
*Horry County Pavements	Horry	Waccamaw, GSATS	\$2,097 CON	\$14,678						



Highway

Highway

	County	COG/MPO	2021 Planned	2022 Planned	2023 Planned	2024 Planned	2025 Planned	2026 Planned	2027 Planned	STIP Cost (2021-2027)
Non-Interstate NHS										
*Statewide Pavements			\$90,000 CON	\$630,000						



Dollar amounts are reported in 1000's.

11/10/2020 6:15 PM Page 6 of 9

Pavements

Highway

	County	COG/MPO	2021 Planned	2022 Planned	2023 Planned	2024 Planned	2025 Planned	2026 Planned	2027 Planned	STIP Cost (2021-2027)
Non-NHS Primary										
*Cherokee County Pavements	Cherokee	Appalachian	\$2,452 CON	\$3,152 CON	\$4,203 CON	\$26,620				
*Oconee County Pavements	Oconee	Appalachian	\$3,905 CON	\$5,020 CON	\$6,694 CON	\$42,393				
*Anderson County Pavements	Anderson	Appalachian, ANATS	\$5,275 CON	\$6,782 CON	\$9,043 CON	\$57,269				
*Greenville County Pavements	Greenville	Appalachian, GPATS	\$4,999 CON	\$6,427 CON	\$8,570 CON	\$54,276				
*Pickens County Pavements	Pickens	Appalachian, GPATS	\$4,100 CON	\$5,272 CON	\$7,029 CON	\$44,519				
*Spartanburg County Pavements	Spartanburg	Appalachian, GPATS	\$7,150 CON	\$9,192 CON	\$12,257 CON	\$12,257 CON	\$12,257 CON	\$12,257 CON	\$12,257 CON	\$77,625
Hitchcock Parkway	Aiken	ARTS	\$2,000 CON							\$2,000
*Berkeley County Pavements	Berkeley	BCD, CHATS	\$3,528 CON	\$4,535 CON	\$6,047 CON	\$38,299				
*Charleston County Pavements	Charleston	BCD, CHATS	\$2,144 CON	\$2,756 CON	\$3,675 CON	\$23,277				
*Dorchester County Pavements	Dorchester	BCD, CHATS	\$2,008 CON	\$2,582 CON	\$3,443 CON	\$21,803				
*Chester County Pavements	Chester	Catawba	\$2,644 CON	\$3,399 CON	\$4,532 CON	\$28,702				
*Lancaster County Pavements	Lancaster	Catawba	\$2,396 CON	\$3,080 CON	\$4,107 CON	\$26,009				
*Union County Pavements	Union	Catawba	\$2,487 CON	\$3,197 CON	\$4,263 CON	\$27,000				
*York County Pavements	York	Catawba, RFATS	\$4,551 CON	\$5,851 CON	\$7,801 CON	\$49,409				
*Newberry County Pavements	Newberry	Central Midlands	\$3,629 CON	\$4,665 CON	\$6,220 CON	\$39,396				
*Fairfield County Pavements	Fairfield	Central Midlands, COATS	\$3,449 CON	\$4,434 CON	\$5,912 CON	\$37,445				
*Lexington County Pavements	Lexington	Central Midlands, COATS	\$4,051 CON	\$5,209 CON	\$6,945 CON	\$43,985				
*Richland County Pavements	Richland	Central Midlands, COATS	\$4,077 CON	\$5,241 CON	\$6,989 CON	\$44,261				
*Colleton County Pavements	Colleton	Lowcountry	\$4,697 CON	\$6,039 CON	\$8,053 CON	\$51,000				
*Hampton County Pavements	Hampton	Lowcountry	\$2,130 CON	\$2,738 CON	\$3,651 CON	\$23,121				
*Jasper County Pavements	Jasper	Lowcountry	\$2,585 CON	\$3,324 CON	\$4,431 CON	\$28,065				
*Beaufort County Pavements	Beaufort	Lowcountry, LATS	\$1,527 CON	\$1,963 CON	\$2,618 CON	\$16,579				
*Allendale County Pavements	Allendale	Lower Savannah	\$1,474 CON	\$1,895 CON	\$2,527 CON	\$16,003				
*Bamberg County Pavements	Bamberg	Lower Savannah	\$1,403 CON	\$1,804 CON	\$2,405 CON	\$15,232				
*Barnwell County Pavements	Barnwell	Lower Savannah	\$2,615 CON	\$3,363 CON	\$4,483 CON	\$28,395				
*Orangeburg County Pavements	Orangeburg	Lower Savannah	\$7,147 CON	\$9,189 CON	\$12,252 CON	\$12,252 CON	\$12,252 CON	\$12,252 CON	\$12,252 CON	\$77,598
*Aiken County Pavements	Aiken	Lower Savannah, ARTS	\$4,955 CON	\$6,371 CON	\$8,495 CON	\$53,801				



Dollar amounts are reported in 1000's.

11/10/2020 6:15 PM Page 7 of 9


Pavements

11/10/2020 6:15 PM Page 8 of 9

Pavements

	County	COG/MPO	2021 Planned	2022 Planned	2023 Planned	2024 Planned	2025 Planned	2026 Planned	2027 Planned	STIP Cost (2021-2027)
*Calhoun County Pavements	Calhoun	Lower Savannah, COATS	\$2,053 CON	\$2,640 CON	\$3,520 CON	\$22,295				
*Chesterfield County Pavements	Chesterfield	Pee Dee	\$1,975 CON	\$2,539 CON	\$3,385 CON	\$21,438				
*Dillon County Pavements	Dillon	Pee Dee	\$1,931 CON	\$2,483 CON	\$3,311 CON	\$20,967				
*Marion County Pavements	Marion	Pee Dee	\$1,461 CON	\$1,878 CON	\$2,504 CON	\$15,860				
*Mariboro County Pavements	Mariboro	Pee Dee	\$2,442 CON	\$3,139 CON	\$4,186 CON	\$26,509				
*Darlington County Pavements	Darlington	Pee Dee, FLATS	\$2,286 CON	\$2,939 CON	\$3,918 CON	\$24,815				
*Florence County Pavements	Florence	Pee Dee, FLATS	\$3,497 CON	\$4,497 CON	\$5,995 CON	\$37,971				
*Clarendon County Pavements	Clarendon	Santee Lynches	\$1,987 CON	\$2,555 CON	\$3,406 CON	\$21,573				
*Lee County Pavements	Lee	Santee Lynches	\$2,277 CON	\$2,927 CON	\$3,903 CON	\$24,719				
*Kershaw County Pavements	Kershaw	Santee Lynches, COATS	\$1,884 CON	\$2,422 CON	\$3,229 CON	\$20,453				
*Sumter County Pavements	Sumter	Santee Lynches, SUATS	\$2,929 CON	\$3,766 CON	\$5,021 CON	\$31,799				
*Abbeville County Pavements	Abbeville	Upper Savannah	\$2,838 CON	\$3,649 CON	\$4,865 CON	\$30,812				
*Edgefield County Pavements	Edgefield	Upper Savannah	\$1,955 CON	\$2,513 CON	\$3,351 CON	\$21,221				
*Greenwood County Pavements	Greenwood	Upper Savannah	\$2,603 CON	\$3,347 CON	\$4,462 CON	\$28,260				
*McCormick County Pavements	McCormick	Upper Savannah	\$1,937 CON	\$2,490 CON	\$3,320 CON	\$21,027				
*Saluda County Pavements	Saluda	Upper Savannah	\$2,512 CON	\$3,229 CON	\$4,306 CON	\$27,271				
*Laurens County Pavements	Laurens	Upper Savannah, GPATS	\$3,738 CON	\$4,807 CON	\$6,409 CON	\$40,588				
*Williamsburg County Pavements	Williamsburg	Waccamaw	\$2,896 CON	\$3,723 CON	\$4,964 CON	\$31,442				
*Georgetown County Pavements	Georgetown	Waccamaw, GSATS	\$1,797 CON	\$2,310 CON	\$3,080 CON	\$19,507				
*Horry County Pavements	Horry	Waccamaw, GSATS	\$3,628 CON	\$4,665 CON	\$6,220 CON	\$39,391				

*Denotes Lump Sum project. See Lump Sum Summary for project breakdown.



Highway


11/10/2020 6:15 PM Page 9 of 9

Pavements

	2021	2022	2023	2024	2025	2026	2027	STIP Cost (2021-2027)
Total Apportioned (+)	\$562,000	\$642,000	\$702,000	\$702,000	\$702,000	\$702,000	\$702,000	\$4,714,000
Total Planned (-)	\$710,245	\$641,999	\$701,999	\$701,999	\$701,999	\$701,999	\$701,999	\$4,862,239
Total Debt Service (-)								
Total Advancement (+)								
Total Payback (-)								
Difference	(\$148,245)	\$1	\$1	\$1	\$1	\$1	\$1	(\$148,239)


Total Planned Breakdown

Planned Projects	\$660,245	\$642,000	\$702,000	\$702,000	\$702,000	\$702,000	\$702,000	\$4,812,245
Planned Project AC								
Planned Project AC Conversion	\$50,000							\$50,000



311F 2021-2027

	County	COG/MPO	2021 Planned	2022 Planned	2023 Planned	2024 Planned	2025 Planned	2026 Planned	2027 Planned	STIP Cost (2021-2027)
Railroad Hazard Elimination										
*Railroad Crossings			\$93 PE \$4,671 CON	\$93 PE \$4,555 CON	\$33,229					



Highway

Dollar amounts are reported in 1000's.

11/10/2020 6:15 PM Page 1 of 6

Highway

	County	COG/MPO	2021 Planned	2022 Planned	2023 Planned	2024 Planned	2025 Planned	2026 Planned	2027 Planned	STIP Cost (2021-2027)
Rural Road Safety										
*Rural Road Safety Program			\$5,000 PE \$5,000 RW \$40,000 CON	\$350,000						



Dollar amounts are reported in 1000's.

11/10/2020 6:15 PM Page 2 of 6

Highway

	County	COG/MPO	2021 Planned	2022 Planned	2023 Planned	2024 Planned	2025 Planned	2026 Planned	2027 Planned	STIP Cost (2021-2027)
Safety Improvements										
*Safety Program Administration			\$2,000 PE	\$2,000 PE						\$4,000
*Safety Program Planning Phase			\$5,000 PL	\$5,000 PL						\$10,000
*Statewide Rumble Strips			\$100 PE \$7,000 CON	\$100 PE \$7,000 CON						\$14,200
*Statewide Safety Initiative			\$1,000 PE \$1,600 CON							\$2,600
Intersection Improvement S-12/S-13			\$200 CON							\$200
Intersection Improvement US 21 (Anderson Rd)S-162(Hall Spencer Rd)				\$100 RW	\$2,000 CON					\$2,100
Intersection Improvement US 401 (N Darlington Hwy)/SC 341			\$100 RW	\$2,000 CON						\$2,100
RSA US 17 Bus (MP 9.56 - 13.4)			\$350 PE \$50 RW	\$3,000 CON						\$3,400
S-241 (21st Ave N.)			\$200 PE \$50 RW	\$1,000 CON						\$1,250
S-54 (Paraham Rd)/S-80 (Campbell Rd)			\$100 RW	\$2,000 CON						\$2,100
Safety Improvements/RSA - S-215 (Mr. Joe White Ave)			\$300 PE \$50 RW	\$2,000 CON						\$2,350
Safety Improvements/RSA US 17			\$250 PE \$50 RW	\$2,500 CON						\$2,800
US 501/L-8968/S-905			\$250 PE	\$300 RW	\$2,500 CON					\$3,050
Intersection Improvements - S-34 (Whitehall Rd) & Sullivan Rd	Anderson	ANATS	\$1,000 CON							\$1,000
Intersection Improvements - US 76 and S-1125/Destination Blvd	Anderson	ANATS	\$50 RW	\$1,800 CON						\$1,850
Intersection Improvements - US 178 (Liberty Highway) and SC 88 (Old Greenville Highway)	Anderson	Appalachian	\$1,000 CON							\$1,000
I-85 Safety Improvements MP 60 - 90	Cherokee, Spartanburg	Appalachian, SPATS	\$50 PE \$3,000 CON							\$3,050
Intersection Improvements - SC 118 (University Parkway) and S-1303 (Croft Mill Rd/Hudson Rd)	Aiken	ARTS	\$50 RW	\$2,000 CON						\$2,050
Intersection Improvements - US 278 (Williston Rd) at SC 302 (Silver Bluff Rd)	Aiken	ARTS	\$1,776 CON							\$1,776
Intersection Improvement US 176 (State Rd)/S-135 (Mudville Rd)	Berkeley	BCD		\$100 RW	\$2,000 CON					\$2,100
Intersection improvement SC 34/SC 39	Newberry	Central Midlands	\$100 RW	\$2,000 CON						\$2,100
Safety Improvements/RSA US 17A	Berkeley	CHATS	\$50 RW	\$2,000 CON						\$2,050
Section/Corridor Improvements - S-29 - Eagle Rd (S-251) to S-585 (Near Garwood Rd)	Berkeley	CHATS	\$100 RW \$2,500 CON							\$2,600



Dollar amounts are reported in 1000's.

11/10/2020 6:15 PM Page 3 of 6

Highway

2022 2023 2025 2026 2027 STIP Cost 2021 2024 County COG/MPO Planned Planned Planned Planned Planned Planned Planned (2021-2027) Intersection Improvement S-169 (Von Charleston CHATS \$100 RW \$2,000 RW \$2,100 Ohsen Rd)/S-881 (Lincolnville Rd) Intersection Improvements S-76 CHATS \$500 RW Charleston \$500 (Ladson Rd)/S-2421 (College Park Rd) S-104 (King St.) - Bike/Ped Safety Charleston CHATS \$50 RW \$1,000 CON \$1,050 Improvements/RSA S-106 (St. Philip St) - Bike/Ped Safety Charleston CHATS \$150 PE \$50 RW \$750 CON \$950 Improvements/RSA S-107 (Meeting St.) - Bike/Ped Safety Charleston CHATS \$50 RW \$800 CON \$850 Improvements/RSA S-404 (Calhoun Street) - Bike/Ped Safety Charleston CHATS \$200 PE \$50 RW \$800 CON \$1,050 Improvements/RSA Safety Improvements/RSA S-75 (Ashley \$500 PE \$50 RW \$3,000 CON Charleston CHATS \$3,550 Phosphate Rd) Safety Improvements/RSA US 78 \$50 RW \$2,000 CON Charleston CHATS \$2,050 Section/Corridor Improvements - SC 642 - S-373 (State Park Rd) to S-259 (Near Dorchester CHATS \$2,000 CON \$2,000 Parlor Dr) Intersection Improvement US 21 COATS \$100 RW \$2,000 CON \$2,100 Lexington (Charleston Hwy)/S-1258 (Old Wire Rd) Intersection Improvements - S-408 (Old Lexington COATS \$900 CON \$900 Cherokee) and S-204 (St Peters Rd) Intersection Improvements - S-485 (Old COATS \$1,915 CON \$1,915 Lexington Cherokee) and S-408 (Pilgrim Church Rd) Section/Corridor Improvements - US 1 -\$396 RW S-1508 (Ermine Rd) to S-741 (Alexandrea Lexington COATS \$3,896 \$3,500 CON St) COATS Intersection Improvement SC 16/S-228 Richland \$200 CON \$200 S-10 (Harden St) - Bike/Ped Safety Richland COATS \$50 RW \$750 CON \$800 Project/RSA Section/Corridor Improvements - US 1 -\$50 RW S-1720 (Atrium Way) to S-2271 (Risdon Richland COATS \$1,050 \$1,000 CON Way) Section/Corridor Improvements - US 176 - S-42 (St Andrews Rd) to S-834 COATS \$1,500 CON \$1,500 Richland (Atlantic Dr) US 21 (Blossom Street) - Bike/Ped Safety \$50 RW \$1,500 CON Richland COATS \$1,550 Improvements/RSA Intersection improvement US 29/S-96 Anderson GPATS \$100 RW \$2,000 CON \$2,100 (Welcome Rd) Intersection Improvement S-83 (Old \$100 RW Greenville GPATS \$2,000 CON \$2,100 Grove Rd)/L-27 (Bracken Rd) Intersection improvement SC 81 GPATS (Anderson Rd)/S-327 (Old Dunham Greenville \$50 RW \$1,000 CON \$1,050 Bridge Rd) Intersection Improvements - SC 291 (N GPATS \$150 CON \$150 Greenville Pleasantburg Dr) and White Oak Dr




Dollar amounts are reported in 1000's.

11/10/2020 6:15 PM Page 4 of 6

Highway

	County	COG/MPO	2021 Planned	2022 Planned	2023 Planned	2024 Planned	2025 Planned	2026 Planned	2027 Planned	STIP Cost (2021-2027)
Safety Improvements/RSA SC 183	Greenville	GPATS	\$250 PE	\$50 RW	\$2,000 CON					\$2,300
Safety Improvements/RSA US 29	Greenville	GPATS	\$500 PE	\$50 RW	\$4,000 CON					\$4,550
Section/Corridor Improvements - S-279 (Reid School Rd) MP 2.60 to MP 3.10	Greenville	GPATS	\$1,600 CON							\$1,600
Section/Corridor Improvements - SC 146 - S-183 (Roper Mountain Rd) to S-654 (Bagwell Rd)	Greenville	GPATS	\$50 RW \$1,600 CON							\$1,650
Section/Corridor Improvements - US 25 - I-85 to S-782 (Lily St)	Greenville	GPATS	\$50 RW \$1,300 CON							\$1,350
Intersection Improvement SC 135 (Dacusville Hwy)/ S-95 (Jameson Rd)	Pickens	GPATS	\$100 RW	\$2,000 CON						\$2,100
Intersection Improvement S-908 (Gap Creek Road)/L-745 (Gary Armstrong/Hampton Rd)	Spartanburg	GPATS		\$100 RW	\$2,000 CON					\$2,100
I-85 Safety Improvements MP 30-60	Anderson, Greenville, Spartanburg	GPATS, SPATS	\$3,000 CON							\$3,000
Section/Corridor Improvements - US 278 - Near Jasper Co. Line to S-79 (Spanish Wells Rd)	Beaufort	LATS	\$950 CON							\$950
Intersection Improvement US 15 (Jefferies Hwy)/SC 61 (Augusta Hwy)	Colleton	Lowcountry	\$100 RW	\$2,000 CON						\$2,100
Intersection improvements at SC 292/L- 851 (Miller Farm Rd)	Spartanburg	SPATS	\$150 RW	\$1,500 CON						\$1,650

*Denotes Lump Sum project. See Lump Sum Summary for project breakdown.



Dollar amounts are reported in 1000's.

11/10/2020 6:15 PM Page 5 of 6

11/10/2020 6:15 PM Page 6 of 6

Safety

	2021	2022	2023	2024	2025	2026	2027	STIP Cost (2021-2027)
Total Apportioned (+)	\$115,597	\$115,597	\$115,597	\$115,597	\$115,597	\$115,597	\$115,597	\$809,179
Total Planned (-)	\$105,700	\$107,263	\$77,813	\$54,763	\$54,763	\$54,763	\$54,647	\$509,712
Total Debt Service (-)								
Total Advancement (+)								
Total Payback (-)								
Difference	\$9,897	\$8,334	\$37,784	\$60,834	\$60,834	\$60,834	\$60,950	\$299,467

Total Planned Breakdown

Planned Projects	\$105,701	\$107,264	\$77,814	\$54,764	\$54,764	\$54,764	\$54,648	\$509,716
Planned Project AC								
Planned Project AC Conversion								



Dollar amounts are reported in 1000's.

Highway

Highway

2022 2023 2024 2025 2027 STIP Cost Remaining Cost 2021 2026 County COG/MPO Planned Planned Planned Planned Planned Planned Planned (2021 - 2027)(2028+) Widening/New Construction \$8,600 PE \$8,600 PE I-95 Corridor Improvement from GA \$3,300 RW (AC) \$23,800 \$0 State Line to US 278 \$3,300 RW (ACC \$3,300 RW I-85 Corridor Improvements from GA Appalachian, \$1,000 PL \$1,000 \$0 Anderson, Oconee State Line to Exit 19 ANATS \$4,000 RW I-26 from near SC 27 (Exit 187) to near Berkeley BCD, CHATS \$10,000 COM \$46,764 CON \$46,764 CON \$46,764 CON \$154,292 \$0 Jedburg Road (Exit 194) \$140,292 CON (AC Lexington, I-26 widening from near SC 202 (Exit 85) Central Midlands, \$115,868 CON Newberry, \$115,868 \$0 to near US 176 (Exit 101) COATS (ACC) Richland I-26 from near Jedburg Road (Exit 194) \$22,735 CON (ACC) \$22,735 \$0 Berkeley CHATS to near Nexton Parkway (Exit 197) Berkeley, Charleston/Berkeley (I-26) Rest Areas at CHATS \$8,750 CON \$8,750 \$0 MM 204 Charleston I-526 (SC 7 to US 17) - Traffic Demand Berkeley, Modeling - Education, Promotion, CHATS \$45 PL \$50 PL \$50 PL \$50 PL \$50 PL \$50 PL \$50 PL \$345 \$450 Charleston Marketing I-526 from near Rivers Avenue (Exit 18) Berkeley. CHATS \$69,013 CON (ACC) \$69,013 CON (ACC) \$138,027 \$0 to near US 17 (Exit 30) Charleston I-526 from near Virginia Avenue (Exit 20) Berkeley, \$766,363 CON (AC) \$255,454 CON \$255,454 CON CHATS \$520,909 \$255,454 to near Paul Cantrell Road (Exit 11) Charleston \$10,000 CON (ACC) (ACC) I-26 from near I-526 (Exit 212) to near \$10,000 CON \$118,104 CON \$118,104 CON \$118,104 CON \$0 Charleston CHATS \$364,313 Port Access Road (Exit 217) \$354,313 CON (AC) (ACC) (ACC) (ACC) \$37,700 RW (ACC) \$75,000 RW (ACC) \$68,000 RW (ACC) *I-20/I-26/I-126 - Corridor \$236,400 CON \$152,000 CON Richland. COATS \$200,600 CON \$90,000 CON (ACC) \$90,000 CON (ACC) \$1,115,900 \$270,000 Improvements Lexington \$89,600 CON (ACC) \$76,600 CON (ACC) (ACC) (ACC) (ACC) I-85 Widening from near SC 153 (Exit 40) Greenville, \$714,500 CON (AC) GPATS, SPATS \$10,000 \$704,500 \$10,000 CON Spartanburg to near SC 85 (Exit 69) Lower Savannah, I-26 Corridor Improvement from Exit \$9,000 PE \$9,000 PE (ACC) \$9,000 PE (ACC) Lexington, Calhoun Central Midlands, \$9,000 PE (ACC) \$9,000 PE (ACC) \$0 \$55,000 125 to Exit 139 \$36,000 PE (AC) \$5,000 RW \$5,000 RW COATS I-26 from near US 176 (Exit 15) to near \$10,000 CON Spartanburg SPATS \$1,307 RW \$47,882 CON (ACC) \$47,882 CON (ACC) \$47,882 CON (ACC) \$154,954 \$0 \$143,647 CON (AC) SC 296 (Exit 22) I-85 - SC 290 I/C Improvements \$12,000 CON (AC) (Diverging Diamond Interchange, 2-Spartanburg SPATS \$6,000 CON (ACC) \$6,000 CON (ACC) \$17,000 \$0 \$5,000 CON Lane Exits) Orangeburg - I-26 Rest Areas at MM150 \$8,750 CON \$8,750 \$0 Orangeburg Upper Savannah

*Denotes Lump Sum project. See Lump Sum Summary for project breakdown.



Dollar amounts are reported in 1000's.


11/10/2020 6:15 PM Page 1 of 2

System Upgrade - Interstate

11/10/2020 6:15 PM Page 2 of 2

System Upgrade - Interstate

	2021	2022	2023	2024	2025	2026	2027	STIP Cost (2021-2027)	Remaining Cost (2028+)
Total Apportioned (+)	\$418,643	\$332,555	\$341,729	\$455,629	\$458,179	\$461,229	\$463,079	\$2,931,043	
Total Planned (-)	\$332,555	\$224,914	\$327,014	\$436,009	\$406,049	\$511,490	\$473,608	\$2,711,639	\$9,843,224
Total Debt Service (-)	\$11,225	\$2,357						\$13,582	
Total Advancement (+)									
Total Payback (-)									
Difference	\$74,863	\$105,284	\$14,715	\$19,620	\$52,130	(\$50,261)	(\$10,529)	\$205,822	(\$9,843,224
Total Planned Breakdown									
Planned Projects	\$29,352	\$65,314	\$73,714	\$70,415	\$10,051	\$51	\$10,051	\$258,947	\$45:
Planned Project AC	\$188,292		\$146,947	\$354,313	\$766,363		\$714,500	\$2,170,415	
Planned Project AC Conversion	\$303,203	\$159,600	\$253,300	\$365,595	\$395,999	\$511,440	\$463,558	\$2,452,695	\$1,229,95




Dollar amounts are reported in 1000's.

Highway

11/10/2020 6:15 PM Page 1 of 6

Transportation Alternatives


Highway										
	County	COG/MPO	2021 Planned	2022 Planned	2023 Planned	2024 Planned	2025 Planned	2026 Planned	2027 Planned	STIP Cost (2021-2027)
Areas <5K										
*Transportation Alternatives areas under 5,000			\$3,313 CON	\$23,193						



11/10/2020 6:15 PM Page 2 of 6

Transportation Alternatives


Highway										
	County	COG/MPO	2021 Planned	2022 Planned	2023 Planned	2024 Planned	2025 Planned	2026 Planned	2027 Planned	STIP Cost (2021-2027)
Areas > 200K										
*Transportation Alternatives Areas over 200,000			\$3,822 CON	\$26,755						



11/10/2020 6:15 PM Page 3 of 6

Transportation Alternatives


Highway										
	County	COG/MPO	2021 Planned	2022 Planned	2023 Planned	2024 Planned	2025 Planned	2026 Planned	2027 Planned	STIP Cost (2021-2027)
Areas >5K & <200K										
*Transportation Alternatives areas over 5,000 but less than 200,000			\$2,338 CON	\$16,365						



11/10/2020 6:15 PM Page 4 of 6

Transportation Alternatives


Highway										
	County	COG/MPO	2021 Planned	2022 Planned	2023 Planned	2024 Planned	2025 Planned	2026 Planned	2027 Planned	STIP Cost (2021-2027)
Enhancement										
Operational/Shoulder Improvements - SC 3 (Marlboro Ave)	Barnwell	Lower Savannah			\$500 CON					\$500



Highway 2021 2022 2023 2024 2025 2026 2027 STIP Cost County COG/MPO Planned Planned Planned Planned Planned Planned Planned (2021-2027) **Recreational Trails** *Transportation Alternatives \$1,499 CON \$1,499 CON \$1,499 CON \$1,499 CON \$1,499 CON \$1,499 CON \$1,499 CON

*Denotes Lump Sum project. See Lump Sum Summary for project breakdown.

Recreational Trails



Dollar amounts are reported in 1000's.

11/10/2020 6:15 PM Page 5 of 6

Transportation Alternatives

\$10,492


11/10/2020 6:15 PM Page 6 of 6

Transportation Alternatives

	2021	2022	2023	2024	2025	2026	2027	STIP Cost (2021-2027)
Total Apportioned (+)	\$10,972	\$10,972	\$10,972	\$10,972	\$10,972	\$10,972	\$10,972	\$76,804
Total Planned (-)	\$10,972	\$10,972	\$11,472	\$10,972	\$10,972	\$10,972	\$10,972	\$77,304
Total Debt Service (-)								
Total Advancement (+)								
Total Payback (-)								
Difference	\$0	\$0	(\$500)	\$0	\$0	\$0	\$0	(\$500)

Total Planned Breakdown

Planned Projects	\$10,972	\$10,972	\$11,472	\$10,972	\$10,972	\$10,972	\$10,972	\$77,305
Planned Project AC								
Planned Project AC Conversion								



Highway

	County	COG/MPO	2021 Planned	2022 Planned	2023 Planned	2024 Planned	2025 Planned	2026 Planned	2027 Planned	STIP Cost (2021-2027)
SIB										
Mark Clark Expressway Completion	Charleston	CHATS			\$49,329 CON					\$49,329
Phase III Berlin Myers Parkway	Dorchester	CHATS	\$20,000 CON	\$10,000 CON						\$30,000
US 78 - Phase III (West of Old Orangeburg Rd (S-22) to Berlin Myers Parkway)	Dorchester	CHATS	\$3,250 RW							\$3,250
SC 160/I-77 Interchange Reconfiguration	York	RFATS		\$48,613 CON						\$48,613

*Denotes Lump Sum project. See Lump Sum Summary for project breakdown.



Dollar amounts are reported in 1000's.

11/10/2020 6:16 PM Page 1 of 2

SIB

11/10/2020 6:16 PM
Page 2 of 2

SIB

Highway

	2021	2022	2023	2024	2025	2026	2027	STIP Cost (2021-2027)
Total Apportioned (+)	\$49,663	\$41,864	\$40,403	\$41,999	\$41,771	\$42,038	\$41,784	\$299,522
Total Planned (-)	\$23,250	\$58,613	\$49,329					\$131,192
Total Debt Service (-)								
Total Advancement (+)								
Total Payback (-)								
Difference	\$26,413	(\$16,749)	(\$8,926)	\$41,999	\$41,771	\$42,038	\$41,784	\$168,330

Total Planned Breakdown

Planned Projects	\$23,250	\$58,613	\$49,329	\$0	\$0	\$0	\$0	\$131,192
Planned Project AC								
Planned Project AC Conversion								



Highway

	County	COG/MPO	2021 Planned	2022 Planned	2023 Planned	2024 Planned	2025 Planned	2026 Planned	2027 Planned	STIP Cost (2021-2027)
SIB Payments										
*SIB Payments			\$49,663 CON	\$41,864 CON	\$40,403 CON	\$41,999 CON	\$41,771 CON	\$42,038 CON	\$41,784 CON	\$299,523

*Denotes Lump Sum project. See Lump Sum Summary for project breakdown.



Dollar amounts are reported in 1000's.

11/10/2020 6:16 PM Page 1 of 2

SIB Payments


11/10/2020 6:16 PM Page 2 of 2

SIB Payments

	2021	2022	2023	2024	2025	2026	2027	STIP Cost (2021-2027)
Total Apportioned (+)	\$49,663	\$41,864	\$40,403	\$41,999	\$41,771	\$42,038	\$41,784	\$299,522
Total Planned (-)	\$49,662	\$41,864	\$40,403	\$41,999	\$41,771	\$42,038	\$41,783	\$299,520
Total Debt Service (-)								
Total Advancement (+)								
Total Payback (-)								
Difference	\$1	\$0	\$0	\$0	\$0	\$0	\$1	\$2

Total Planned Breakdown


Planned Projects	\$49,663	\$41,864	\$40,403	\$41,999	\$41,771	\$42,038	\$41,784	\$299,523
Planned Project AC								
Planned Project AC Conversion								



Regional Projects Summary Report STIP 2021-2027

Highway

Project	Rank	COG/MPO	Program Category	Program	Federal Program	FY 2021 Planned	FY 2022 Planned	FY 2023 Planned	FY 2024 Planned	FY 2025 Planned	FY 2026 Planned	FY 2027 Planned	STIP Cost (2021-2027)
Ashley River Crossing Bike and Pedestrian Bridge / Connects to existing West Ashley Greenway and West Ashley Bikeway		CHATS	Other Allocated Funds	USDOT Build Grant	OAF	\$18,150 CON							\$18,150
*CMAQ - 511 Program / Non-Mandatory			CMAQ	Non-Mandatory	CAQ	\$800 CON	\$800 CON						\$1,600
*CMAQ - ITS System Expansion / Non-Mandatory			CMAQ	Non-Mandatory	CAQ	\$8,700 CON	\$8,700 CON						\$17,400
*CMAQ - Real-Time Data / Non-Mandatory			CMAQ	Non-Mandatory	CAQ	\$450 PE	\$450 PE						\$900
David H. Mcleod Blvd. / Operational Improvement		FLATS	System Upgrade - Urban	FLATS	STBGP	\$25 PL							\$25
to US 278 / I-95 Corridor Improvement from	2018-1	LATS	System Upgrade - Interstate	Widening/New Construction	AC			\$3,300 RW					\$3,300
(MMO) GA State Line to Exit 8 US 278 inside LATS			System Upgrade - Interstate	Widening/New Construction	NHP			\$3,300 RW	\$3,300 RW (ACC)				\$6,600
			System Upgrade - Interstate	Widening/New Construction	STF			\$8,600 PE	\$8,600 PE				\$17,200
Intersection Improvement S-12/S-13 / Safety Improvement at S-12/S-13	2020-10	FLATS	Safety	Safety Improvements	HSP	\$200 CON							\$200
Intersection Improvement US 21 (Anderson Rd)S-162(Hall Spencer Rd) / Safety Improvements at US 21 (Anderson Rd)/S-162 (Hall Spencer Rd)		RFATS	Safety	Safety Improvements	HSP		\$100 RW	\$2,000 CON					\$2,100
Intersection Improvement US 401 (N Darlington Hwy)/SC 341 / Safety Improvement at US 401 (N Darlington Hwy)/SC 341 (Lynchburg Hwy)	2020-4	Santee Lynches	Safety	Safety Improvements	HSP	\$100 RW	\$2,000 CON						\$2,100
*Interstate - Operations/Traffic Engineering - Cable Barrier /			Preventative Maintenance & Operations	Guardrail	STF	\$4,000 CON							\$4,000
*Interstate - Operations/Traffic Engineering - Guardrail /			Preventative Maintenance & Operations	Guardrail	STF	\$3,000 CON	\$3,000 CON						\$6,000
*Interstate Preventative Maintenance / Includes eligible preventative maintenance activities on Interstate pavements such as Chip Seal, Micro-Surfacing, HMA Overlay, 2 in. Mill & Fill, OGFC, Concrete joint/crack seal, Diamond Grinding, etc			Pavements	Interstates	NHP		\$150,000 CON	\$900,000					
*Off-System Bridges /			Bridges	Off-System	STBGP	\$17,000 CON		\$102,000					
*Planning-Statewide-MPO/			Planning	Metro PL	PL	\$4,247 PL	\$4,247 PL	\$4,247 PL	\$4,247 PL	\$4,247 PL	\$4,247 PL	\$4,247 PL	\$29,729
*Planning-Statewide-SPR/			Planning	Statewide SPR	SPR	\$17,098 PL	\$119,686						
Radio Dr./Ebenezer Rd. / Widening		FLATS	System Upgrade - Urban	FLATS	STBGP	\$50 PL							\$50
*Railroad Crossings / Railroad Highway Protective Devices			Safety	Railroad Hazard Elimination	RHP	\$93 PE \$4,671 CON	\$93 PE \$4,555 CON	\$33,232					
RSA US 17 Bus (MP 9.56 - 13.4) / Safety Improvements/RSA US 17 Bus (MP 9.56 - 13.4)	2020-1	GSATS	Safety	Safety Improvements	HSP	\$350 PE \$50 RW	\$3,000 CON						\$3,400



Dollar amounts are reported in 1000's.

Page 1 of 3 11/10/2020 6:16 PM

Regional Projects

Regional Projects Summary Report STIP 2021-2027

Highway

Project	Rank	COG/MPO	Program Category	Program	Federal Program	FY 2021 Planned	FY 2022 Planned	FY 2023 Planned	FY 2024 Planned	FY 2025 Planned	FY 2026 Planned	FY 2027 Planned	STIP Cost (2021-2027)
 Rural Road Safety Program / Safety Corridor improvements that target reducing road departure crashes resulting in fatalities or serious injuries. 			Safety	Rural Road Safety	SFP	\$5,000 PE \$5,000 RW \$40,000 CON	\$350,000						
S. Irby & Second Loop Rd. & Pamplico Hwy / Intersection Improvement		FLATS	System Upgrade - Urban	FLATS	STBGP	\$50 PL							\$50
S-241 (21st Ave N.) / RSA Safety Improvement S-241 (21st Ave N.)	2018-8	GSATS	Safety	Safety Improvements	HSP	\$200 PE \$50 RW	\$1,000 CON						\$1,250
S-54 (Paraham Rd)/S-80 (Campbell Rd) / Safety Improvements at S-54/S-80	2020-18	RFATS	Safety	Safety Improvements	HSP	\$100 RW	\$2,000 CON						\$2,100
Safety Improvements/RSA - S-215 (Mr. Joe White Ave) / Safety Improvements/RSA - S-215 (Mr. Joe White Ave)	2018-10	GSATS	Safety	Safety Improvements	HSP	\$300 PE \$50 RW	\$2,000 CON						\$2,350
Safety Improvements/RSA US 17 / Safety Improvements/RSA US 17 (MP 23.5 - 26.04)	2020-5	GSATS	Safety	Safety Improvements	HSP	\$250 PE \$50 RW	\$2,500 CON						\$2,800
*Safety Program Administration /			Safety	Safety Improvements	HSP	\$2,000 PE	\$2,000 PE						\$4,000
*Safety Program Planning Phase /			Safety	Safety Improvements	HSP	\$5,000 PL	\$5,000 PL						\$10,000
*SIB Payments /			SIB Payments	SIB Payments	NHP	\$49,663 CON	\$41,864 CON	\$40,403 CON	\$41,999 CON	\$41,771 CON	\$42,038 CON	\$41,784 CON	\$299,522
*Signal Upgrade and New Installation /			Preventative Maintenance & Operations	Signals	STF	\$625 PE \$10,500 CON	\$77,875						
*Signing and Marking / Signing & Marking on Interstate & Non-Interstate Routes			Preventative Maintenance & Operations	Signing & Marking	STF	\$275 PE \$8,600 CON	\$62,125						
*Statewide Bridge Preventative Maintenance /			Preventative Maintenance & Operations	Bridge Rehab	STF	\$19,250 CON	\$134,750						
*Statewide Guardrail Repair Contract / Guardrail Repair on Non-Interstate Routes			Preventative Maintenance & Operations	Guardrail	STF	\$2,000 CON	\$6,000 CON	\$9,000 CON	\$53,000				
*Statewide Operations & Maintenance / STIP FY21-FY27: Statewide Operations & Maintenance houses the budget for the following: General Administration, Engineering Administration, Intermodal Planning, Toll Operations, Land & Buildings, Hwy Maintenance, Employee Contributions.			Preventative Maintenance & Operations	Operations & Maintenance	STF	\$519,347 CON	\$531,797 CON	\$511,242 CON	\$510,681 CON	\$510,114 CON	\$509,542 CON	\$508,964 CON	\$3,601,687
Previous Budget Items are consolidated in the above categories: Asset Management, Bridge Inspection, Field Maintenance, Incident Responder													
*Statewide Pavements / County distribution to be determined on year to year basis			Pavements	Non-Interstate NHS	SFP	\$90,000 CON	\$630,000						
*Statewide Rumble Strips /			Safety	Safety Improvements	HSP	\$100 PE \$7,000 CON	\$100 PE \$7,000 CON						\$14,200

Pending Changes Submitted Changes Approved Changes

Dollar amounts are reported in 1000's.

Page 2 of 3 11/10/2020 6:16 PM

Regional Projects

Regional Projects Summary Report STIP 2021-2027

Highway

Project	Rank	COG/MPO	Program Category	Program	Federal Program	FY 2021 Planned	FY 2022 Planned	FY 2023 Planned	FY 2024 Planned	FY 2025 Planned	FY 2026 Planned	FY 2027 Planned	STIP Cost (2021-2027)
*Statewide Safety Initiative / This program will fund: - Guardrails to reduce severity of fixed object crashes along the interstate system. - Safety infrastructure on traffic signals and systems to include reflective backplates, flashing yellow arrows, additional heads, and signal timing/phasing improvements. - Sign sheeting reflectivity for all critical roadway safety signs such as chevrons and curve warning signs.			Safety	Safety Improvements	HSP	\$1,000 PE \$1,600 CON							\$2,600
*Transportation Alternatives Areas over 200,000 / * See MPO TIPs for project information			Transportation Alternatives	Areas > 200K	ТАР	\$3,822 CON	\$3,822 CON	\$3,822 CON	\$3,822 CON	\$3,822 CON	\$3,822 CON	\$3,822 CON	\$26,754
*Transportation Alternatives areas over 5,000 but less than 200,000 / * See MPO TIPs for project information			Transportation Alternatives	Areas >5K & <200K	TAP	\$2,338 CON	\$2,338 CON	\$2,338 CON	\$2,338 CON	\$2,338 CON	\$2,338 CON	\$2,338 CON	\$16,366
*Transportation Alternatives areas under 5,000 /			Transportation Alternatives	Areas <5K	ТАР	\$3,313 CON	\$3,313 CON	\$3,313 CON	\$3,313 CON	\$3,313 CON	\$3,313 CON	\$3,313 CON	\$23,191
*Transportation Alternatives Recreational Trails /			Transportation Alternatives	Recreational Trails	TAP	\$1,499 CON	\$1,499 CON	\$1,499 CON	\$1,499 CON	\$1,499 CON	\$1,499 CON	\$1,499 CON	\$10,493
US 501 & Enoch - Conway / US 501 & Enoch - Conway		Waccamaw	Local	стс	стс	\$636 CON							\$636
convey			System Upgrade - Rural	Waccamaw	STBGP	\$400 CON							\$400
US 501/L-8968/S-905 / Intersection Improvement US 501/L-8968/S-905	2020-12	GSATS	Safety	Safety Improvements	HSP	\$250 PE	\$300 RW	\$2,500 CON					\$3,050

Pending Changes Submitted Changes Approved Changes

Dollar amounts are reported in 1000's.


Page 3 of 3 11/10/2020 6:16 PM

Regional Projects

Highway

COG/MPO FY 2026 Project Rank Program Program Federal FY 2021 FY 2022 FY 2023 FY 2024 FY 2025 FY 2027 STIP Cost Category Program Planned Planned Planned Planned Planned Planned Planned (2021-2027) *Abbeville County Pavements / Upper Pavements FASecondaries SFP \$1,254 CON \$1,756 CON \$1,756 CON \$1,756 CON \$1,756 CON \$1,756 CON \$1,756 CON \$11,790 Savannah Non-FA MTN \$786 CON \$5,502 Pavements Secondaries Pavements Non-FA SFP \$556 CON \$3,892 Secondaries Pavements Non-NHS SFP \$2,838 CON \$3,649 CON \$4,865 CON \$4,865 CON \$4,865 CON \$4,865 CON \$4,865 CON \$30,812 Primary S-111 over Broad Mouth Creek -Abbeville / S-Upper Bridges Off-System STBGP \$50 RW \$3,500 CON \$3,550 111 over Broad Mouth Creek - Closed & Load Savannah Restricted Bridges Off System Abbeville

*Denotes Lump Sum project. See Lump Sum Summary for project breakdown.



Dollar amounts are reported in 1000's.

Page 1 of 1 11/10/2020 6:16 PM

Abbeville

Highway

Project Rank COG/MPO Program Program Federal FY 2021 FY 2022 FY 2024 FY 2025 FY 2027 STIP Cost FY 2023 FY 2026 Category Program Planned Planned Planned Planned (2021-2027) Planned Planned Planned *Aiken County Pavements / Lower Pavements FA Secondaries SFP \$3,942 CON \$5,519 CON \$5,519 CON \$5,519 CON \$5,519 CON \$5,519 CON \$5,519 CON \$37,056 Savannah Non-FA MTN \$1,749 CON \$12,243 ARTS Pavements Secondaries Pavements Non-FA SFP \$1,239 CON \$8,673 Secondaries Pavements Non-NHS SFP \$4,955 CON \$6,371 CON \$8,495 CON \$8,495 CON \$8,495 CON \$8,495 CON \$8,495 CON \$53,801 Primary Hitchcock Parkway / Improve Corridor along SC 2013-2 ARTS Pavements Non-NHS SFP \$2,000 CON \$2,000 118 (Hitchcock Pkwy), extending approx. 4.8 mi Primary from US 1 (Jefferson Davis Hwy) to SC 302 (Silver \$8,200 COM \$8,200 System Upgrade - ARTS STBGP Bluff Rd), consisting of various intersection Urban improvements, with other possible operational upgrades/bike-ped accommodate throughout (MOA-31-20 with Valley Public Water & Sewer Authority) I-20 Bridge Over South Edisto River / Bridge 2016-22 Interstate/NHS NHP \$256 RW \$23,371 CON \$23,627 Lower Bridges Replacement Savannah I-20 EB & WB over S-980 and Abandoned 2016-13,2016-17 ARTS Interstate/NHS NHP \$245 RW \$20,289 CON \$20,534 Bridges Railroad / I-20 East bound and West bound Bridge replacements over S-980 and an abandoned Railroad in Aiken County I-20 WB Bridge over SC 19 / Bridge Replacement 2016-20 ARTS Bridges Interstate/NHS NHP \$181 RW \$14,996 CON \$15,177 I-20 WB Bridge Replacement over Abandoned 2016-23 ARTS Bridges Interstate/NHS NHP \$117 RW \$9,703 CON \$9,820 RR / Bridge Replacement Intersection Improvements - SC 118 (University 2016-16 ARTS HSP \$50 RW \$2,000 CON \$2,050 Safety Safety Parkway) and S-1303 (Croft Mill Rd/Hudson Rd)/ Improvements \$1,776 COM \$1,776 Intersection Improvements - US 278 (Williston 2013-11 ARTS Safety Safety HSP Rd) at SC 302 (Silver Bluff Rd) / Improvements Pavement Reconstruction I-20 Exit 1 to Exit 5 / 2019-2 ARTS NHP \$35 PL \$35 Pavements Interstates Pavement Reconstruction I-20 Exit 1 to Exit 5 S-145 (Storm Branch Road) over Tributary to 2017-150 ARTS Bridges FA Non-NHS STBGP \$25 RW \$1,500 CON \$1,525 Horse Creek / S-145 (Storm Branch Road) over Tributary to Horse Creek Bridge Replacement S-732 (Cooper Pond Road) over Goodland Creek 2017-181 ARTS Off-System STBGP \$25 RW \$1,200 CON \$1,225 Bridges /S-732 (Cooper Pond Road) over Goodland Creek Bridge Replacement SC 126 / (The end of I-520 to US 1) 2013-8 ARTS System Upgrade -ARTS STBGP \$12,000 CON \$12,000 (Widen to 5 lanes) Urban (ACC) SC 19 (Whiskey Road) at Old Whiskey Rd/White 2016-11,2016-2 ARTS System Upgrade - ARTS STRGP \$1,250 CON \$1,250 Pond Road / Intersection Improvement Urban \$4,260 CON SC 421 over Little Horse Creek / 2014-2 ARTS Bridges FA Non-NHS STBGP \$4,260 US 1 over Horse Creek / Bridge Replacement 2016-33 ARTS Interstate/NHS NHP \$500 RW \$14,160 COM \$14,660 Bridges ARTS \$11,431 COM \$11,631 US 1 over Shaws Creek / Bridge Replacement 2016-29 Bridges Interstate/NHS NHP \$200 RW

*Denotes Lump Sum project. See Lump Sum Summary for project breakdown.



Dollar amounts are reported in 1000's.

Page 1 of 1 11/10/2020 6:16 PM

Aiken

Highway

Project Rank COG/MPO Program Program Federal FY 2021 FY 2022 FY 2023 FY 2024 FY 2025 Category Program Planned Planned Planned Planned Planned *Allendale County Pavements / Lower Pavements FA Secondaries SFP \$821 CON \$1,149 CON \$1,149 CON \$1,149 CON \$1,149 CON \$1,149 CON \$1,149 CON \$7,715 Savannah Non-FA MTN \$681 CON \$4,767 Pavements Secondaries Pavements Non-FA SFP \$482 CON \$3,374 Secondaries Pavements Non-NHS SFP \$1,474 CON \$1,895 CON \$2,527 CON \$2,527 CON \$2,527 CON \$2,527 CON \$2,527 CON \$16,004 Primary Intersection Improvements - US 278 at US 321 / 2014-7 Lower System Upgrade -Lower STBGP \$2,600 CON \$2,600 Savannah Rural Savannah S-66 (Rocky Point Road) over Lower Three Run 2013-3 STBGP \$50 RW \$3,300 CON \$3,350 Lower Bridges Off-System Creek / Bridge replacement S-66 (Rocky Point Savannah Road) over Lower Three Run Creek in Allendale US 301 over Savannah River / Bridge 2012-31,2016-37 Lower Bridges Interstate/NHS NHP \$50 RW \$35,531 CON \$35,581 Replacement Savannah

*Denotes Lump Sum project. See Lump Sum Summary for project breakdown.

Dollar amounts are reported in 1000's.

FY 2026	FY 2027	STIP Cost
Planned	Planned	(2021-2027)
\$1.149.00N	\$1.149.CON	\$7.715

Page 1 of 1 11/10/2020 6:16 PM

Allendale

Highway

Project Rank COG/MPO Program Program Federal FY 2026 Remaining FY 2021 FY 2022 FY 2024 FY 2025 FY 2027 STIP Cost FY 2023 Category Program (2021-2027) Cost (2028+) Planned Planned Planned Planned Planned Planned Planned *Anderson County Pavements / Appalachian Pavements FA Secondaries SFP \$3,976 CON \$5,567 CON \$5,567 CON \$5,567 CON \$5,567 CON \$5,567 CON \$5,567 CON \$37,378 ANATS, GPATS \$7,595 Pavements Non-FA MTN \$1.085 CON \$1.085 CON \$1,085 CON \$1.085 CON \$1.085 CON \$1.085 CON \$1.085 CON Secondaries Non-FA SFP \$769 CON \$5,383 Pavements Secondaries Non-NHS SFP \$5,275 CON \$6,782 CON \$9,043 CON \$9,043 CON \$9,043 CON \$9,043 CON \$9,043 CON \$57,272 Pavements Primary Concord Road @ N. Main/Whitehall / ANATS System Upgrade -ANATS STBGP \$100 RW \$500 CON \$600 Intersection Improvement at S-34 & SC 28 Urban (Concord Rd/Whitehall Rd) \$1,000 PL +I-85 Corridor Improvements from GA State 2018-4 Appalachian System Upgrade - Widening/New NHP \$1,000 Line to Exit 19 / I-85 Corridor Improvements ANATS Interstate Construction from GA State Line to Exit 19 +I-85 Safety Improvements MP 30-60 / I-85 2018-6 GPATS,SPATS Safety Safety HSP \$3,000 CON \$3,000 Interstate Safety Improvements MP 30-60 Improvements Anderson, Greenville and Spartanburg Intersection improvement US 29/S-96 GPATS Safety Safety HSP \$100 RW \$2,000 CON \$2,100 (Welcome Rd) / Safety improvements at US Improvements 29/S-96 (Welcome Rd) Intersection Improvements - Monroe Street at 2013-10 ANATS STBGP \$1,750 CON \$1,750 System Upgrade -ANATS Market Street / Urban \$1,000 ANATS \$1,000 CON Intersection Improvements - S-34 (Whitehall 2014-2 Safety Safety HSP Rd) & Sullivan Rd / Improvements Intersection Improvements - SC 187 at 2013-9 ANATS ANATS STBGP \$3,000 CON System Upgrade -\$3,000 Whitehall Road Extension / Urban Intersection Improvements - SC 28 @ SC 185 / 2016-11 STBGP \$300 PE \$200 RW \$1,500 Appalachian System Upgrade -Appalachian \$1,000 CON Rural Intersection Improvements - US 178 (Liberty 2016-17 Appalachian Safety HSP \$1,000 CON \$1,000 Safety Highway) and SC 88 (Old Greenville Highway) / Improvements Intersection Improvements - US 76 (Clemson 2016-5 STBGP \$450 RW \$1.800 CON \$2.250 Appalachian Appalachian System Upgrade -Hwy) @ S-60 (Welpine Rd) / Rural Intersection Improvements - US 76 and S-2016-21 ANATS Safety Safety HSP \$50 RW \$1,800 CON \$1,850 1125/Destination Blvd / Improvements \$1,500 CON Intersection Improvements- US 29 @ S-146 2016-2 Appalachian System Upgrade -Appalachian STBGP \$350 RW \$1,850 (Bowlan Rd)/S-331 (Old Williamston Rd) / Rural Midway Road, Harriett Circle and Crestview 2018-11 ANATS System Upgrade - ANATS STBGP \$400 RW \$2,500 CON \$2,900 Road Intersection Improvement / Intersection Urban Improvement of Midway Road, Harriett Circle, and Crestview Road to correct poor geometry and intersection spacing 2013-2 Multi-Use Path / ANATS System Upgrade - ANATS STBGP \$4,000 COI \$4,000 Urban Quinn @ Railroad Intersection Improvement / ANATS System Upgrade - ANATS STBGP \$1,285 Upgrade intersection and improve the existing Urban geometric conditions Resurfacing - US 178 (Pickens County Line to S- 2016-1 \$9,000 CON Appalachian System Upgrade - Appalachian STBGP \$9,000 58 (Rogers Rd./Levis Smith Road)) / Safety Rural Section/Maintenance Resurfacing S. Main @ Shockley Ferry/Lewis St / 2017-8 ANATS System Upgrade - ANATS STBGP \$275 PE \$250 RW \$940 CON \$1,465 Intersection improvement Urban

Pending Changes
Submitted Changes
Approved Changes

Dollar amounts are reported in 1000's.

Page 1 of 2 11/10/2020 6:16 PM

Anderson

Highway

Project Rank COG/MPO Program Program Federal FY 2021 FY 2022 FY 2023 FY 2024 FY 2025 FY 2026 FY 2027 STIP Cost Remaining Category Program Planned Planned Planned Planned Planned Planned Planned (2021-2027) Cost (2028+) S-1021 over Huntington Creek Bridge 2017-45 ANATS Bridges Off-System STBGP \$218 RW \$1,672 CON \$1,890 Replacement / S-1021 over Huntington Creek Bridge Replacement - Closed & Load Restricted Bridges - Year 3 Off-System S-169 over West Twenty Six Mile Creek Bridge 2017-48 STBGP \$20 RW \$1,423 CON \$1,443 Appalachian Bridges Off-System Replacement - Anderson / S-169 over West Twenty Six Mile Creek Bridge Replacement -Anderson - Closed & Load Restricted - Off-System Year 3 S-75 over US 29 / Bridge Replacement 2014-24 GPATS Bridges FA Non-NHS STBGP \$12,400 CON \$12,400 S-931 over Big Creek Bridge Replacement / S- 2017-54 \$30 RW GPATS Bridges Off-System STBGP \$2,320 CON \$2,350 931 over Big Creek Bridge Replacement - Closed & Load Restricted Bridges - Year 3 Off-System US 29 over Devil Fork Creek / Bridge \$3,258 CON 2016-39 Appalachian Bridges Interstate/NHS NHP \$3,258 Replacement \$3,449 CON US 76 EB over Broadway Creek / Bridge 2016-48 ANATS Bridges Interstate/NHS NHP \$50 RW \$3,499 Replacement ANATS System Upgrade - ANATS \$1,445 Whitner St @ I Street / Realign intersection to STBGP create better intersection spacing between Urban adjacent intersections.

*Denotes Lump Sum project. See Lump Sum Summary for project breakdown.

+Denotes project with multiple counties.

Pending Changes Submitted Changes Approved Changes

Dollar amounts are reported in 1000's.

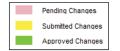
Page 2 of 2 11/10/2020 6:16 PM

Anderson

Highway

Project	Rank	COG/MPO	Program Category	Program	Federal Program	FY 2021 Planned	FY 2022 Planned	FY 2023 Planned	FY 2024 Planned	FY 2025 Planned	FY 2026 Planned	FY 2027 Planned	STIP Cost (2021-2027)
*Bamberg County Pavements /		Lower Savannah	Pavements	FASecondaries	SFP	\$1,096 CON	\$1,534 CON	\$1,534 CON	\$1,534 CON	\$1,534 CON	\$1,534 CON	\$1,534 CON	\$10,300
		Savannan	Pavements	Non-FA Secondaries	MTN	\$693 CON	\$693 CON	\$693 CON	\$693 CON	\$693 CON	\$693 CON	\$693 CON	\$4,851
			Pavements	Non-FA Secondaries	SFP	\$491 CON	\$491 CON	\$491 CON	\$491 CON	\$491 CON	\$491 CON	\$491 CON	\$3,437
			Pavements	Non-NHS Primary	SFP	\$1,403 CON	\$1,804 CON	\$2,405 CON	\$15,232				
S-439 over Canal to South Edisto River / Bridge Replacement S-439 over Canal to South Edisto River in Bamberg County	2017-192	Lower Savannah	Bridges	Off-System	STBGP	\$1,605 CON							\$1,605
US 301 over S. Edisto River /	2014-14	Lower Savannah	Bridges	Interstate/NHS	NHP	\$50 RW \$10,640 CON							\$10,690

*Denotes Lump Sum project. See Lump Sum Summary for project breakdown.



Dollar amounts are reported in 1000's.

Page 1 of 1 11/10/2020 6:16 PM

Bamberg

Highway

Project	Rank	COG/MPO	Program Category	Program	Federal Program	FY 2021 Planned	FY 2022 Planned	FY 2023 Planned	FY 2024 Planned	FY 2025 Planned	FY 2026 Planned	FY 2027 Planned	STIP Cost (2021-2027)
*Barnwell County Pavements /		Lower Savannah	Pavements	FASecondaries	SFP	\$1,406 CON	\$1,968 CON	\$13,214					
		ou voinian	Pavements	Non-FA Secondaries	MTN	\$685 CON	\$4,795						
			Pavements	Non-FA Secondaries	SFP	\$486 CON	\$3,402						
			Pavements	Non-NHS Primary	SFP	\$2,615 CON	\$3,363 CON	\$4,483 CON	\$28,393				
Operational/Shoulder Improvements - SC 3 (Marlboro Ave) / (SC 70 (Main St) in City of		System Upgrade - Rural	Lower Savannah	STBGP		\$650 RW	\$3,000 CON					\$3,650	
Barnwell to S-506 (South of S-169/Ashleigh Rd))			Transportation Alternatives	Enhancement	TAP			\$500 CON					\$500

*Denotes Lump Sum project. See Lump Sum Summary for project breakdown.



Dollar amounts are reported in 1000's.

Page 1 of 1 11/10/2020 6:16 PM

Barnwell

Highway

Project COG/MPO Program Category STIP Cost (2021-2027) Rank Program Federal FY 2021 FY 2022 FY 2023 FY 2024 FY 2025 FY 2026 FY 2027 Program Planned Planned Planned Planned Planned Planned Planned 64 91 38 80 50 50 20 80

*Denotes Lump Sum project. See Lump Sum Summary for project breakdown.

Pending Changes Submitted Changes Approved Changes

Dollar amounts are reported in 1000's.

Page 1 of 1 11/10/2020 6:16 PM

Beaufort

*Beaufort County Pavements /		Lowcountry LATS	Pavements	FASecondaries	SFP	\$1,262 CON	\$1,767 CON	\$1,767 CON	\$1,767 CON	\$1,767 CON	\$1,767 CON	\$1,767 CON	\$11,864
		Lang .	Pavements	Non-FA Secondaries	MTN	\$613 CON	\$613 CON	\$613 CON	\$613 CON	\$613 CON	\$613 CON	\$613 CON	\$4,291
			Pavements	Non-FA Secondaries	SFP	\$434 CON	\$434 CON	\$434 CON	\$434 CON	\$434 CON	\$434 CON	\$434 CON	\$3,038
			Pavements	Non-NHS Primary	SFP	\$1,527 CON	\$1,963 CON	\$2,618 CON	\$2,618 CON	\$2,618 CON	\$2,618 CON	\$2,618 CON	\$16,580
Cross Island Parkway Toll Conversion / Convert the existing Cross Island Parkway toll facility (US 278) into a conventional non-tolled road.		LATS	Other Allocated Funds	Appropriation	STF	\$13,250 CON							\$13,250
Section/Corridor Improvements - US 278 - Near Jasper Co. Line to S-79 (Spanish Wells Rd)/	2016-10	LATS	Safety	Safety Improvements	HSP	\$950 CON							\$950
US 278 Corridor Improvements / US 278 Corridor Improvements from Buckingham	2016-2,2018-1	LATS	Bridges	Interstate/NHS	NHP		\$500 RW		\$35,120 CON				\$35,620
Plantation Dr to Squire Pope Rd, including replacement of the EB Mackay Creek Bridge, intersection improvements on Pinkney Island and improvements to Jenkins Island.			Local	Beaufort Sales Tax	LOC				\$204,880 CON				\$204,880

Highway

Project Rank COG/MPO Program Program Federal FY 2021 FY 2022 FY 2023 FY 2024 FY 2025 FY 2026 FY 2027 STIP Cost Remaining Category Program Planned Planned Planned Planned Planned Planned Planned (2021-2027) Cost (2028+) *Berkeley County Pavements / BCD Pavements FA Secondaries SFP \$2,087 CON \$2,922 CON \$2,922 CON \$2,922 CON \$2,922 CON \$2,922 CON \$2,922 CON \$19,619 CHATS Non-FA MTN \$1,245 CON \$8,715 Pavements Secondaries Pavements Non-FA SFP \$882 CON \$6,174 Secondaries Pavements Non-NHS SFP \$3,528 CON \$4,535 CON \$6,047 CON \$6,047 CON \$6,047 CON \$6,047 CON \$6,047 CON \$38,298 Primary +Charleston/Berkeley (I-26) Rest Areas at MM CHATS Local Local STF \$250 RW \$250 204 / Charleston/Berkeley (I-26) Rest Areas at \$8,750 CON \$8,750 System Upgrade - Widening/New NHP MM 204 Interstate Construction +CHATS - Bike/Pedestrian & Safety / CHATS System Upgrade - CHATS STBGP \$38 PL \$38 PL \$76 Urban CHATS - Complete Streets - Moncks Corner CHATS System Upgrade - CHATS STBGP \$930 CON \$930 Signal Improvements / Urban +CHATS - Regional Freight Plan / CHATS System Upgrade - CHATS STBGP \$31 PL \$31 PL \$62 Urban +CHATS - Regional Intelligent Transportation CHATS System Upgrade - CHATS STBGP \$63 PL \$63 PL \$126 System (ITS) Plan / Urban +CHATS - Regional Park and Ride Development BCD System Upgrade - CHATS STBGP \$1,000 CON \$1,000 CON \$2,000 Project / CHATS Urban +CHATS - Transportation Modeling/Simulation CHATS System Upgrade - CHATS STBGP \$63 PL \$63 System / Project matched with local funds Urban +CHATS Management & Implemenation -Long CHATS \$31 PL \$31 System Upgrade - CHATS STBGP Range Transporation Plan FY2021 / CHATS Urban Management & Implemenation -Long Range Transporation Plan FY2021 +CHATS Management & Implemenation -Long CHATS System Upgrade - CHATS STBGP \$31 PL \$31 Range Transporation Plan FY2022 / CHATS Urban Management & Implemenation -Long Range Transporation Plan FY2021 +CHATS -Management & Implementation of CHATS STBGP \$31 PL \$31 System Upgrade - CHATS Congestion Management Plan FY2021 / CHATS -Urban Management & Implementation of Congestion Management Plan FY2021 +CHATS -Management & Implementation of CHATS System Upgrade - CHATS STBGP \$31 PL \$31 Congestion Management Plan FY2022 / CHATS -Urban Management & Implementation of Congestion Management Plan FY2022 +CHATS Regional Bike/Ped Plan Maintenance & CHATS \$31 PL \$31 System Upgrade - CHATS STBGP Implementation / Implement and Manage Urban activities from the Regional Bike/Ped Plan Update +CHATS Regional Bike/Ped Plan Maintenance & CHATS System Upgrade - CHATS STBGP \$31 PL \$31 Implementation FY 21 / Implement and Urban Manage activities from the Regional Bike/Ped Plan Update



Dollar amounts are reported in 1000's.

Page 1 of 3 11/10/2020 6:16 PM

Berkeley

Highway

Project	Rank	COG/MPO	Program Category	Program	Federal Program	FY 2021 Planned	FY 2022 Planned	FY 2023 Planned	FY 2024 Planned	FY 2025 Planned	FY 2026 Planned	FY 2027 Planned	STIP Cost (2021-2027)	Remaining Cost (2028+)
Clements Ferry Road - Phase II / From SC 41 to Jack Primus Road. (This project ranked 50 in the CHATS LRTP but a letter of justification was provided by CHATS in accordance with ACT 114)	2014-50	CHATS	System Upgrade - Urban	CHATS	STBGP	\$9,000 CON (ACC)		\$9,000 CON (ACC)					\$18,000	
I-26 (SC 27 to US 17A) / (Widening)	2015-25	CHATS	Interstate	Upgrade										
I-26 from near Jedburg Road (Exit 194) to near Nexton Parkway (Exit 197) / S-16 (Jedburg Rd) Interchange Improvements and widening of I- 26 from MP 193 to MP 197 (MOA-12-18)	2007-25	CHATS	System Upgrade - Interstate	Widening/New Construction	NHP	\$22,735 CON (ACC)							\$22,735	
I-26 from near SC 27 (Exit 187) to near Jedburg Road (Exit 194) / Widening of I-26 from	2007-25	BCD CHATS	System Upgrade - Interstate	Widening/New Construction	AC	\$140,292 CON								
approximately milepoint 187 (SC 27 overpass) to milepoint 193 including interchange improvement at SC 27 and 2 twin bridge replacements over Cypress Swamp.			System Upgrade - Interstate	Widening/New Construction	NHP	\$4,000 RW \$10,000 CON	\$46,764 CON	\$46,764 CON	\$46,764 CON				\$154,292	
+I-526 (SC 7 to US 17) - Traffic Demand Modeling - Education, Promotion, Marketing / (Includes I- 26 Corridor Management Plan)		CHATS	System Upgrade - Interstate	Widening/New Construction	NHP	\$45 PL	\$50 PL	\$50 PL	\$50 PL	\$50 PL	\$50 PL	\$50 PL	\$345	\$450
+I-526 from near Rivers Avenue (Exit 18) to near US 17 (Exit 30) / Widening of the mainline interstate and interchange improvements within the corridor.	2007-6	CHATS	System Upgrade - Interstate	Widening/New Construction	NHP				\$69,013 CON (ACC)	\$69,013 CON (ACC)			\$138,026	
+I-526 from near Virginia Avenue (Exit 20) to near Paul Cantrell Road (Exit 11) / I-26/I-526	2013-6,2013-8	CHATS	System Upgrade - Interstate	Widening/New Construction	AC					\$766,363 CON				
Interchange Improvements including I-S26 Corridor Improvements. Corridor Improvements include Rivers Ave, N Rhett/Virginia Interchange improvements, and minor ramp improvements at International, Montague, Dorchester, Leeds & Paul Cantrell including mainline widening from 4 to 8 Ianes.			System Upgrade - Interstate	Widening/New Construction	NHP					\$10,000 CON	\$255,454 CON (ACC)	\$255,454 CON (ACC)	\$520,908	\$255,454
Intersection Improvement US 17 at SC 165 & US 17 at a New Road / Safety upgrades/traffic control/bike & pedestrian	2020-1,2020- 2,2020-3	BCD	System Upgrade - Rural	BCD	STBGP		\$50 PL	\$389 PE	\$250 RW		\$3,028 CON		\$3,717	
Intersection Improvement US 176 (State Rd)/S- 135 (Mudville Rd) / Safety improvement at US 176 (State Rd)/S-135 (Mudville Rd)	2019-15	BCD	Safety	Safety Improvements	HSP		\$100 RW	\$2,000 CON					\$2,100	
Intersection Improvement US 52 at SC 402 / Add new R-turn Iane/signal upgrade/improve markings	2020-5	BCD	System Upgrade - Rural	BCD	STBGP		\$30 PL	\$50 PE	\$462 CON				\$542	
+ITS System Implementation / Intelligent Transportation System (ITS) Implementation		CHATS	System Upgrade - Urban	CHATS	STBGP	\$1,000 CON	\$1,000 CON						\$2,000	
Old Mt. Holly Road (S-45) Bridge Replacement over Unnamed Stream. / Bridge replacement along Old Mt. Holly Road (S-45) over Unnamed Stream in Berkeley County.	2017-25	CHATS	Bridges	FA Non-NHS	STBGP		\$1,050 RW	\$6,900 CON					\$7,950	
+Regional Transit Framework Plan / Project will be matched locally		CHATS	System Upgrade - Urban	CHATS	STBGP	\$31 PL	\$31 PL						\$62	



Dollar amounts are reported in 1000's.

Page 2 of 3 11/10/2020 6:16 PM

Berkeley

County Projects Summary Repo	rt
STIP 2021-2027	

Highway

Project	Rank	COG/MPO	Program Category	Program	Federal Program	FY 2021 Planned	FY 2022 Planned	FY 2023 Planned	FY 2024 Planned	FY 2025 Planned	FY 2026 Planned	FY 2027 Planned	STIP Cost (2021-2027)	Remaining Cost (2028+)
Safety Improvements/RSA US 17A / Road Safety Audit Project Safety Improvements/RSA US 17A (MP 1.36 - 4.35)	2018-8	CHATS	Safety	Safety Improvements	HSP	\$50 RW	\$2,000 CON						\$2,050	
SC 41 over Wando River / Bridge Replacement	2007-12	BCD,CHATS	Bridge	Replacement (On-System)										
Section/Corridor Improvements - S-29 - Eagle Rd (S-251) to S-585 (Near Garwood Rd) /	2016-9	CHATS	Safety	Safety Improvements	HSP	\$100 RW \$2,500 CON							\$2,600	

*Denotes Lump Sum project. See Lump Sum Summary for project breakdown.

+Denotes project with multiple counties.



Dollar amounts are reported in 1000's.

Page 3 of 3 11/10/2020 6:16 PM

Berkeley

Highway

Project Rank COG/MPO Program Program Federal FY 2021 FY 2022 FY 2023 FY 2024 FY 2025 FY 2026 FY 2027 STIP Cost Category Program Planned Planned Planned Planned Planned Planned Planned (2021-2027) *Calhoun County Pavements / Lower Pavements FA Secondaries SFP \$765 CON \$1,071 CON \$1,071 CON \$1,071 CON \$1,071 CON \$1,071 CON \$1,071 CON \$7,191 Savannah Non-FA MTN \$708 CON \$4,956 COATS Pavements Secondaries Pavements Non-FA SFP \$502 CON \$3,514 Secondaries Pavements Non-NHS SFP \$2,053 CON \$2,640 CON \$3,520 CON \$3,520 CON \$3,520 CON \$3,520 CON \$3,520 CON \$22,293 Primary +I-26 Corridor Improvement from Exit 125 to 2018-1 Central System Upgrade -Widening/New AC \$36,000 PE Exit 139 / I-26 Corridor Improvement from Exit Midlands,Low Interstate Construction er Savannah System Upgrade - Widening/New NHP 125 Old Sandy Run Road to Exit 139 Burke Road \$9,000 PE \$9,000 PE (ACC) \$9,000 PE (ACC) \$9,000 PE (ACC) \$9,000 PE (ACC) \$55,000 COATS \$5,000 RW Interstate Construction \$5,000 RW

*Denotes Lump Sum project. See Lump Sum Summary for project breakdown.

+Denotes project with multiple counties.

Pending Changes Submitted Changes Approved Changes

Dollar amounts are reported in 1000's.

Page 1 of 1 11/10/2020 6:16 PM

Calhoun

Highway

Project	Rank	COG/MPO	Program Category	Program	Federal Program	FY 2021 Planned	FY 2022 Planned	FY 2023 Planned	FY 2024 Planned	FY 2025 Planned	FY 2026 Planned	FY 2027 Planned	STIP Cost (2021-2027)	Remaining Cost (2028+)
Airport Connector Road / Airport Connector Road - Funded by SC Department of Commerce. Construction in FY 2018 funded by Charleston County Transportation Sales Tax		CHATS	Local	Local	LOC	\$10,773 CON							\$10,773	
Bike Ped Improvement SC 165 / Hollywood Town Limit to Town Council Rd. Add new bike lane/shoulder improvement.	2020-12,2020-7	BCD	System Upgrade - Rural	BCD	STBGP			\$250 PE	\$850 RW			\$1,950 CON	\$3,050	
*Charleston County Pavements /		BCD CHATS	Pavements	FASecondaries	SFP	\$2,663 CON	\$3,728 CON	\$25,031						
			Pavements	Non-FA Secondaries	MTN	\$1,442 CON	\$10,094							
			Pavements	Non-FA Secondaries	SFP	\$1,022 CON	\$7,154							
			Pavements	Non-NHS Primary	SFP	\$2,144 CON	\$2,756 CON	\$3,675 CON	\$23,275					
+Charleston/Berkeley (I-26) Rest Areas at MM 204 / Charleston/Berkeley (I-26) Rest Areas at		CHATS	Local	Local	STF	\$250 RW							\$250	
MM 204			System Upgrade - Interstate	Widening/New Construction	NHP		\$8,750 CON						\$8,750	
+CHATS - Bike/Pedestrian & Safety /		CHATS	System Upgrade - Urban	CHATS	STBGP	\$38 PL	\$38 PL						\$76	
+CHATS - Regional Freight Plan /		CHATS	System Upgrade - Urban	CHATS	STBGP	\$31 PL	\$31 PL						\$62	
+CHATS - Regional Intelligent Transportation System (ITS) Plan /		CHATS	System Upgrade - Urban	CHATS	STBGP	\$63 PL	\$63 PL						\$126	
+CHATS - Regional Park and Ride Development Project /		BCD CHATS	System Upgrade - Urban	CHATS	STBGP	\$1,000 CON	\$1,000 CON						\$2,000	
+CHATS - Transportation Modeling/Simulation System / Project matched with local funds		CHATS	System Upgrade - Urban	CHATS	STBGP	\$63 PL							\$63	
+CHATS Management & Implemenation -Long Range Transporation Plan FY2021 / CHATS Management & Implemenation -Long Range Transporation Plan FY2021		CHATS	System Upgrade - Urban	CHATS	STBGP	\$31 PL							\$31	
+CHATS Management & Implemenation -Long Range Transporation Plan FY2022 / CHATS Management & Implemenation -Long Range Transporation Plan FY2021		CHATS	System Upgrade - Urban	CHATS	STBGP		\$31 PL						\$31	
+CHATS -Management & Implementation of Congestion Management Plan FY2021 / CHATS - Management & Implementation of Congestion Management Plan FY2021		CHATS	System Upgrade - Urban	CHATS	STBGP	\$31 PL							\$31	
+CHATS -Management & Implementation of Congestion Management Plan FY2022 / CHATS - Management & Implementation of Congestion Management Plan FY2022		CHATS	System Upgrade - Urban	CHATS	STBGP		\$31 PL						\$31	
+CHATS Regional Bike/Ped Plan Maintenance & Implementation / Implement and Manage activities from the Regional Bike/Ped Plan Update		CHATS	System Upgrade - Urban	CHATS	STBGP		\$31 PL						\$31	
+CHATS Regional Bike/Ped Plan Maintenance & Implementation FY 21 / Implement and Manage activities from the Regional Bike/Ped Plan Update		CHATS	System Upgrade - Urban	CHATS	STBGP	\$31 PL							\$31	

Pending Changes

Submitted Changes
Approved Changes

Dollar amounts are reported in 1000's.

Page 1 of 4 11/10/2020 6:16 PM

Highway

Project	Rank	COG/MPO	Program Category	Program	Federal Program	FY 2021 Planned	FY 2022 Planned	FY 2023 Planned	FY 2024 Planned	FY 2025 Planned	FY 2026 Planned	FY 2027 Planned	STIP Cost (2021-2027)	Remaining Cost (2028+)
Complete Streets - Daniel Island Improvements /	5	CHATS	System Upgrade - Urban	CHATS	STBGP	\$200 CON							\$200	
Folly Road Complete Streets Project / Implementation of concepts from the Folly Road Complete Streets Plan to include retro- fitting West side of Folly Road with sidewalks and multi-use paths.		CHATS	System Upgrade - Urban	CHATS	STBGP	\$1,500 CON							\$1,500	
Harts Bluff Road (S-68) Bridge Replacement over Tidal Stream in Charleston County / Bridge replacement along Harts Bluff Road (S-68) over Tidal Stream in Charleston County.	2013-1	CHATS	Bridges	Off-System	STBGP	\$74 RW		\$3,406 CON					\$3,480	
I-26 from near I-526 (Exit 212) to near Port Access Road (Exit 217) / (Widening & Interchange Improvements)	2016-12	CHATS	System Upgrade - Interstate	Widening/New Construction	AC				\$354,313 CON					
			System Upgrade - Interstate	Widening/New Construction	NHP				\$10,000 CON	\$118,104 CON (ACC)	\$118,104 CON (ACC)	\$118,104 CON (ACC)	\$364,312	
+I-526 (SC 7 to US 17) - Traffic Demand Modeling - Education, Promotion, Marketing / (Includes I- 26 Corridor Management Plan)		CHATS	System Upgrade - Interstate	Widening/New Construction	NHP	\$45 PL	\$50 PL	\$50 PL	\$50 PL	\$50 PL	\$50 PL	\$50 PL	\$345	\$450
+I-526 from near Rivers Avenue (Exit 18) to near US 17 (Exit 30) / Widening of the mainline interstate and interchange improvements within the corridor.	2007-6	CHATS	System Upgrade - Interstate	Widening/New Construction	NHP				\$69,013 CON (ACC)	\$69,013 CON (ACC)			\$138,026	
+I-526 from near Virginia Avenue (Exit 20) to near Paul Cantrell Road (Exit 11) / I-26/I-526	2013-6,2013-8	CHATS	System Upgrade - Interstate	Widening/New Construction	AC					\$766,363 CON				
Interchange Improvements including I-526 Corridor Improvements. Corridor Improvements include Rivers Ave, N Rhett/Virginia Interchange improvements, and minor ramp improvements at International, Montague, Dorchester, Leeds & Paul Cantrell including mainline widening from 4 to 8 Ianes.			System Upgrade - Interstate	Widening/New Construction	NHP					\$10,000 CON	\$255,454 CON (ACC)	\$255,454 CON (ACC)	\$520,908	\$255,454
Intersection Improvement Project SC 162 at SC 165 & SC 162 at Gibson Rd / Safety Improvement, traffic control, bike and pedestrian	2020-12,2020-7	BCD	System Upgrade - Rural	BCD	STBGP		\$50 PL	\$200 PE	\$200 RW	\$1,719 CON			\$2,169	
Intersection Improvement S-169 (Von Ohsen Rd)/S-881 (Lincolnville Rd) / Safety Program Intersection Safety Improvement at S-169 (Von Ohsen Rd)/S-881 (Lincolnville Rd)	2019-16	CHATS	Safety	Safety Improvements	HSP		\$100 RW	\$2,000 RW					\$2,100	
Intersection Improvements S-76 (Ladson Rd)/S-2421 (College Park Rd) / Safety Program Intersection Safety Improvements at S-76 (Ladson Rd)/S-2421 (College Park Rd)	2019-5	CHATS	Safety	Safety Improvements	HSP		\$500 RW						\$500	
+ITS System Implementation / Intelligent Transportation System (ITS) Implementation		CHATS	System Upgrade - Urban	CHATS	STBGP	\$1,000 CON	\$1,000 CON						\$2,000	
Mark Clark Expressway Completion / (US 17 to James Island Expressway) *Project being managed on behalf of Charleston Co. through a three-party agreement between SCDOT, SIB and Charleston Co.		CHATS	SIB	SIB	SIB			\$49,329 CON					\$49,329	




Dollar amounts are reported in 1000's.

Page 2 of 4 11/10/2020 6:16 PM

Highway

Project	Rank	COG/MPO	Program Category	Program	Federal Program	FY 2021 Planned	FY 2022 Planned	FY 2023 Planned	FY 2024 Planned	FY 2025 Planned	FY 2026 Planned	FY 2027 Planned	STIP Cost (2021-2027)	Remaining Cost (2028+)
Maybank Highway Complete Streets and Safety Improvement Project / Adding Complete		CHATS	C Program	C Program	OAF	\$247 CON							\$247	
Streets and Safety Improvements along Maybank Highway			System Upgrade - Urban	CHATS	STBGP	\$988 CON							\$988	
Old Pond Rd. (S-1632) Bridge Replacement over Simons Creek / Bridge replacement along Old Pond Rd. (S-1632) over Simons Creek in Charleston County	2017-84	BCD CHATS	Bridges	FA Non-NHS	STBGP	\$400 RW		\$3,600 CON					\$4,000	
Palmetto Commerce Interchange (I-26 @ MP 206) / Construct new interchange on I-26 between US 78 (University Blvd.) and S-75 (Ashley Phosphate Rd.)		CHATS	Local	Local	LOC	\$14,720 CON	\$7,360 CON						\$22,080	
PE in 2017, 2018, 2019, & 2020 funded by SC Department of Commerce grant. ROW in 2018, 2019, 2020 funded by SC Department of Commerce Grant CON in 2018 funded by Charleston County Transportation Sales Tax CON in 2019, 2020, & 2021 funded by SC Department of Commerce Grant														
Palmetto Commerce Phase III / PE in 2017, 2018, 2019, 2020, & 2021 funded by Charleston County Transportation Sales Tax ROW in 2019, 2020, 2021, & 2022 funded by Charleston County Transportation Sales Tax CON in 2021 & 2022 funded by Charleston County Transportation Revenue Bonds CON in 2023 funded by SC Department of Commerce Grant		CHATS	Local	Local	LOC	\$787 PE \$30,637 RW \$10,100 CON		\$54,540 CON					\$144,679	
+Regional Transit Framework Plan / Project will be matched locally		CHATS	System Upgrade - Urban	CHATS	STBGP	\$31 PL	\$31 PL						\$62	
S-104 (King St.) - Bike/Ped Safety Improvements/RSA / Road Safety Audit Focused on Pedestrians S-104 (MP 0 - 1.89) - Bike/Ped Safety Improvements/RSA	2018-3	CHATS	Safety	Safety Improvements	HSP	\$50 RW	\$1,000 CON						\$1,050	
S-106 (St. Philip St) - Bike/Ped Safety Improvements/RSA / Road Safety Audit Focused on S-106 (MP 0 - 1.07) - Bike/Ped Safety Improvements/RSA	2018-6	CHATS	Safety	Safety Improvements	HSP	\$150 PE	\$50 RW	\$750 CON					\$950	
S-107 (Meeting St.) - Bike/Ped Safety Improvements/RSA / Road Safety Audit Focused on Pedestrians S-107 (MP 0 - 1.42)) - Bike/Ped Safety Improvements/RSA	2018-2	CHATS	Safety	Safety Improvements	HSP	\$50 RW	\$800 CON						\$850	
S-404 (Calhoun Street) - Bike/Ped Safety Improvements/RSA / Road Safety Audit Focused on Pedestrians S-404 (MP o 1.48) - Bike/Ped Safety Improvements/RSA	2018-4	CHATS	Safety	Safety Improvements	HSP	\$200 PE	\$50 RW	\$800 CON					\$1,050	
S-98 (Halfway Creek Road) (Steed Creek Road (S- 10-1032) to 3.0 miles South of Steed Creek Road) / Resurfacing and shoulder widening		BCD	Federal Lands	Federal Lands	FL	\$55 PE \$867 CON							\$922	



Dollar amounts are reported in 1000's.

Page 3 of 4 11/10/2020 6:16 PM

Highway

Rank	COG/MPO	Program Category	Program	Federal Program	FY 2021 Planned	FY 2022 Planned	FY 2023 Planned	FY 2024 Planned	FY 2025 Planned	FY 2026 Planned	FY 2027 Planned	STIP Cost (2021-2027)	Remaining Cost (2028+)
	BCD	Pavements	Non-FA Secondaries	SFP	\$71 PE \$129 CON							\$200	
2018-7,2018-9	CHATS	Safety	Safety Improvements	HSP	\$500 PE	\$50 RW	\$3,000 CON					\$3,550	
2018-4	CHATS	Safety	Safety Improvements	HSP	\$50 RW	\$2,000 CON						\$2,050	
2007-12	BCD,CHATS	Bridge	Replacement (On-System)										
2013-48	BCD,CHATS	Bridge	Replacement (On-System)										
2014-59	CHATS	System Upgrade - Urban	CHATS	STBGP	\$3,261 RW		\$8,154 CON					\$11,415	
	2018-7,2018-9 2018-4 2007-12 2013-48	BCD 2018-7,2018-9 CHATS 2018-4 CHATS 2007-12 BCD,CHATS 2013-48 BCD,CHATS	Image: Constraint of the second sec	Category Category BCD Pavements Non-FA Secondaries 2018-7,2018-9 CHATS Safety Improvements 2018-4 CHATS Safety Safety 2018-4 CHATS Safety Improvements 2007-12 BCD,CHATS Bridge Replacement (On-System) 2013-48 BCD,CHATS Bridge Replacement (On-System) 2014-59 CHATS System Upgrade- CHATS	Category Program BCD Pavements Non-FA Secondaries SFP 2018-7,2018-9 CHATS Safety HSP 2018-4 CHATS Safety HSP 2018-4 CHATS Safety Improvements 2007-12 BCD,CHATS Bridge Replacement (On-System) Improvements 2013-48 BCD,CHATS Bridge Replacement (On-System) Improvements 2014-59 CHATS System Upgrade- CHATS STBGP	Category Program Planned BCD Pavements Non-FA Secondaries SFP \$71 PE \$129 CON 2018-7,2018-9 CHATS Safety Safety Improvements HSP \$500 PE 2018-4 CHATS Safety Safety Improvements HSP \$500 RW 2018-4 CHATS Safety Safety Improvements HSP \$50 RW 2007-12 BCD,CHATS Bridge Replacement (On-System) 2013-48 BCD,CHATS System Upgrade- CHATS STBGP \$3,261 RW	Image: Category Program Planned Planned BCD Pavements Non-FA Secondaries SFP \$71 PE \$129 CON 2018-7,2018-9 CHATS Safety Safety HSP \$500 PE \$500 PE 2018-4 CHATS Safety Improvements HSP \$50 RW \$2,000 CON 2018-4 CHATS Safety Safety HSP \$50 RW \$2,000 CON 2018-4 CHATS Safety Safety Improvements HSP \$50 RW \$2,000 CON 2018-4 BCD,CHATS Bridge Replacement (Dn-\$ystem) \$1 \$2,000 CON 2013-48 BCD,CHATS Bridge Replacement (Dn-\$ystem) \$2,261 RW \$2,261 RW 2014-59 CHATS System Upgrade- CHATS \$3,261 RW \$3,261 RW	Category Program Planned <	CategoryProgramPlannedPlannedPlannedPlannedPlannedBCDPavementsNon-FA SecondariesSFP\$71 PE \$129 CONS3,000 CON2018-7,2018-9CHATSSafety ImprovementsHSP\$500 PE\$500 RW\$3,000 CON2018-4CHATSSafety ImprovementsHSP\$500 RW\$2,000 CON\$100 CON2018-4CHATSSafety ImprovementsHSP\$500 RW\$2,000 CON\$100 CON2017-12BCD,CHATSBridgeReplacement (On-System)\$100 CON\$100 CON\$100 CON2013-48BCD,CHATSStidgeReplacement (On-System)\$100 CON\$100 CON\$100 CON2014-59CHATSSystem Upgrade-CHATSSTBGP\$3,261 RW\$8,154 CON	CategoryProgramPrannedPlanned<	CategoryProgramPlanned<	Image: CategoryCategoryProgramPlannedPlann	Image: CategoryCategoryProgramPlaned </td

+Denotes project with multiple counties.

Dollar amounts are reported in 1000's.

Page 4 of 4 11/10/2020 6:16 PM

Highway

Project Rank COG/MPO Program Program Federal FY 2021 FY 2022 FY 2023 FY 2024 FY 2025 FY 2026 FY 2027 STIP Cost Category Program Planned Planned Planned Planned Planned Planned Planned (2021-2027) *Cherokee County Pavements / Appalachian Pavements FA Secondaries SFP \$1,376 CON \$1,927 CON \$1,927 CON \$1,927 CON \$1,927 CON \$1,927 CON \$1,927 CON \$12,938 Non-FA MTN \$972 CON \$6,804 Pavements Secondaries Pavements Non-FA SFP \$689 CON \$4,823 Secondaries Pavements Non-NHS SFP \$2,452 CON \$3,152 CON \$4,203 CON \$4,203 CON \$4,203 CON \$4,203 CON \$4,203 CON \$26,619 Primary *+Closed and Load Restricted Design Build Appalachian, Bridges Off-System STBGP \$16,634 CON \$16,634 Package 2021-1 (District 4) / S-58 Moffitt Creek Catawba,Cent Road over Little Rocky Creek Bridge ral Midlands Replacement S-300 Rambo Road over Little Rocky Branch S-214 over Little Creek Bridge Replacement S-97 Josh Log Road over Tributary to Flat Creek S-87 Delta Road over Padgetts Creek S-97 over GoForth Creek Bridge Replacement S-265 over Manning Creek Bridge Replacement S-119 Bridge Replacement over Bear Creek +I-85 Safety Improvements MP 60 - 90 / I-85 2018-5 HSP \$50 PE \$3,050 Appalachian Safety Safety Interstate Safety Improvements MP 60 - 90 SPATS \$3,000 CON Improvements Spartanburg & Cherokee Counties Intersection Improvements - SC 150 (S \$250 RW \$1,350 2016-10 Appalachian System Upgrade - Appalachian STBGP \$350 PE Limestone St) @ S-111 & SC 150 (Pacolet Hwy) Rural \$750 CON @ S-111 / S-61 (Old Post Road) Intersection 2015-4 STBGP \$600 RW \$2,000 CON \$2,600 Appalachian System Upgrade -Appalachian Improvements / SC 105 to SC 11 Rural US 29 over Southern Railroad / Bridge 2016-51 Appalachian Bridges Interstate/NHS NHP \$25 RW \$2,990 CON \$3,015 Replacement

*Denotes Lump Sum project. See Lump Sum Summary for project breakdown.

+Denotes project with multiple counties.

Pending Changes Submitted Changes Approved Changes

Dollar amounts are reported in 1000's.

Page 1 of 1 11/10/2020 6:16 PM

Cherokee

Highway

Project Rank COG/MPO Program Program Federal FY 2021 FY 2022 FY 2023 FY 2024 FY 2025 FY 2026 FY 2027 STIP Cost Category Program Planned Planned Planned Planned Planned Planned Planned (2021-2027) *Chester County Pavements / Catawba Pavements FA Secondaries SFP \$993 CON \$1,390 CON \$1,390 CON \$1,390 CON \$1,390 CON \$1,390 CON \$1,390 CON \$9,333 Non-FA MTN \$1,137 CON \$7,959 Pavements Secondaries Pavements Non-FA SFP \$805 CON \$5,635 Secondaries Pavements Non-NHS SFP \$2,644 CON \$3,399 CON \$4,532 CON \$4,532 CON \$4,532 CON \$4,532 CON \$4,532 CON \$28,703 Primary \$16,634 CON *+Closed and Load Restricted Design Build Appalachian, Bridges Off-System STBGP \$16,634 Package 2021-1 (District 4) / S-58 Moffitt Creek Catawba,Cent Road over Little Rocky Creek Bridge ral Midlands Replacement S-300 Rambo Road over Little Rocky Branch S-214 over Little Creek Bridge Replacement S-97 Josh Log Road over Tributary to Flat Creek S-87 Delta Road over Padgetts Creek S-97 over GoForth Creek Bridge Replacement S-265 over Manning Creek Bridge Replacement S-119 Bridge Replacement over Bear Creek SC 72 Bridge Replacement over Bear Creek / 2016-42 Bridges Interstate/NHS NHP \$166 RW \$5,141 CON \$5,307 Catawba Bridge Replacement \$134 RW SC 72 Bridge Replacement Over South Fork 2016-41 Catawba Bridges Interstate/NHS NHP \$4,177 CON \$4,311 Creek / Bridge Replacement SC 901 Mountain Gap Road Bridge over Rocky 2017-4 Catawba Bridges FA Non-NHS STBGP \$50 RW \$5,000 CON \$5,050 Creek / Bridge replacement SC 901 over Rocky Creek Federal Aid and Non-NHS bridge with Catawba COG System Upgrade - SC 901 (Edgeland Rd) from SC 2015-1 Catawba System Upgrade - Catawba STBGP \$716 CON \$716 9 (Lancaster Highway) to approx Victorian Hills Rural Drive /

*Denotes Lump Sum project. See Lump Sum Summary for project breakdown.

+Denotes project with multiple counties.

Pending Changes Submitted Changes Approved Changes

Dollar amounts are reported in 1000's.

Page 1 of 1 11/10/2020 6:16 PM

Chester

Highway

Project	Rank	COG/MPO	Program Category	Program	Federal Program	FY 2021 Planned	FY 2022 Planned	FY 2023 Planned	FY 2024 Planned	FY 2025 Planned	FY 2026 Planned	FY 2027 Planned	STIP Cost (2021-2027)
*Chesterfield County Pavements /		Pee Dee	Pavements	FASecondaries	SFP	\$2,401 CON	\$3,361 CON	\$22,567					
			Pavements	Non-FA Secondaries	MTN	\$1,280 CON	\$8,960						
			Pavements	Non-FA Secondaries	SFP	\$907 CON	\$6,349						
			Pavements	Non-NHS Primary	SFP	\$1,975 CON	\$2,539 CON	\$3,385 CON	\$21,439				
US 1 over Black Creek and Little Alligator Creek (Adjacent Culvert) /	2014-6	Pee Dee	Bridges	Interstate/NHS	NHP	\$8,300 CON							\$8,300
US 1 over SCL Railroad / Bridge Replacement	2016-50	Pee Dee	Bridges	Interstate/NHS	NHP	\$11,193 CON							\$11,193

*Denotes Lump Sum project. See Lump Sum Summary for project breakdown.



Dollar amounts are reported in 1000's.

Page 1 of 1 11/10/2020 6:16 PM

Chesterfield

Highway

Project Rank COG/MPO Program Program Federal FY 2021 FY 2022 FY 2023 FY 2024 FY 2025 FY 2026 FY 2027 STIP Cost Category Program Planned Planned Planned Planned Planned Planned Planned (2021-2027) *Clarendon County Pavements / Santee Pavements FA Secondaries SFP \$2,068 CON \$2,895 CON \$2,895 CON \$2,895 CON \$2,895 CON \$2,895 CON \$2,895 CON \$19,438 Lynches Non-FA MTN \$912 CON \$6,384 Pavements Secondaries Pavements Non-FA SFP \$646 CON \$4,522 Secondaries Pavements Non-NHS SFP \$1,987 CON \$2,555 CON \$3,406 CON \$3,406 CON \$3,406 CON \$3,406 CON \$3,406 CON \$21,572 Primary S-194 over Newman Branch / S-194 Bridge 2017-108 Santee Bridges Off-System STBGP \$50 RW \$1,700 CON \$1,750 Replacement over Newman Branch Lynches

*Denotes Lump Sum project. See Lump Sum Summary for project breakdown.



Dollar amounts are reported in 1000's.

Page 1 of 1 11/10/2020 6:16 PM

Clarendon

Highway

Project Rank COG/MPO Program Program Federal FY 2021 FY 2022 FY 2023 FY 2024 FY 2025 FY 2026 FY 2027 STIP Cost Remaining Category Program Planned Planned Planned Planned Planned Planned Planned (2021-2027) Cost (2028+) *Colleton County Pavements / Lowcountry Pavements FA Secondaries SFP \$1,781 CON \$2,493 CON \$2,493 CON \$2,493 CON \$2,493 CON \$2,493 CON \$2,493 CON \$16,739 Non-FA MTN \$1,340 CON \$9,380 Pavements Secondaries Pavements Non-FA SFP \$949 CON \$6,643 Secondaries Pavements Non-NHS SFP \$4,697 CON \$6,039 CON \$8,053 CON \$8,053 CON \$8,053 CON \$8,053 CON \$8,053 CON \$51,001 Primary +I-95 Resurfacing (near MM 33 to near MM 68 2015-14,2015-52 Lowcountry Pavements Interstates NHP \$82,000 CON \$82,000 (NB/SB) / Resurfacing of concrete/asphalt pavement along NB/SB lanes of Interstate 95 from MM 33 to MM 68 within Colleton County. \$100 RW \$2,000 CON \$2,100 Intersection Improvement US 15 (Jefferies 2019-9 Safety HSP Lowcountry Safety Hwy)/SC 61 (Augusta Hwy) / Safety Program Improvements Intersection Safety improvements at US 15 (Jefferies Hwy)/SC 61 (Augusta Hwy) S-15-74 over Buckhead Creek in Colleton 2013-6 Bridges Off-System STBGP \$1,495 CON \$1,495 Lowcountry County / S-15-74 over Buckhead Creek in Colleton County \$1,487 CON S-15-74 over Buckhead Creek in Colleton 2013-7 Lowcountry Bridges Off-System STBGP \$1,487 County (v2) / S-15-74 over Buckhead Creek in Colleton County Mill Pond BMP .210 to EMP .250 Stocks Creek Rd (S-161) Bridge Replacement 2008-46 Lowcountry Bridges Off-System STBGP \$800 PE \$800 \$1,500 over Trib to Chehaw River in Colleton County / Bridge replacement along Stocks Creek Rd (S-161) over Trib to Chehaw River in Colleton County. US 17 over Edisto River (2) / Bridge 2016-21 Lowcountry Bridges Interstate/NHS NHP \$225 RW \$19,601 CON \$19,826 Replacements *Denotes Lump Sum project. See Lump Sum Summary for project breakdown.

"Denotes cump sum project. See cump sum summary for project on

+Denotes project with multiple counties.

Pending Changes Submitted Changes Approved Changes

Dollar amounts are reported in 1000's.

Page 1 of 1 11/10/2020 6:16 PM

Colleton

Highway

Project	Rank	COG/MPO	Program Category	Program	Federal Program	FY 2021 Planned	FY 2022 Planned	FY 2023 Planned	FY 2024 Planned	FY 2025 Planned	FY 2026 Planned	FY 2027 Planned	STIP Cost (2021-2027)
+CHATS Management & Implemenation -Long Range Transporation Plan FY2021/CHATS Management & Implemenation -Long Range Transporation Plan FY2021		CHATS	System Upgrade - Urban	CHATS	STBGP	\$31 PL							\$31
*Darlington County Pavements /		Pee Dee FLATS	Pavements	FASecondaries	SFP	\$2,672 CON	\$3,740 CON	\$25,112					
		PEAIS	Pavements	Non-FA Secondaries	MTN	\$1,291 CON	\$9,037						
			Pavements	Non-FA Secondaries	SFP	\$914 CON	\$6,398						
			Pavements	Non-NHS Primary	SFP	\$2,286 CON	\$2,939 CON	\$3,918 CON	\$24,815				
Intersection Improvements - US 52/401 (N Gov Williams Hwy) at US 15 (Hartsville Hwy) / (South of Society Hill)		Pee Dee	System Upgrade - Rural	Pee Dee	STBGP		\$3,800 CON						\$3,800

*Denotes Lump Sum project. See Lump Sum Summary for project breakdown.

+Denotes project with multiple counties.



Dollar amounts are reported in 1000's.

Page 1 of 1 11/10/2020 6:16 PM

Darlington

Highway

Project	Rank	COG/MPO	Program Category	Program	Federal Program	FY 2021 Planned	FY 2022 Planned	FY 2023 Planned	FY 2024 Planned	FY 2025 Planned	FY 2026 Planned	FY 2027 Planned	STIP Cost (2021-2027)
*Dillon County Pavements /		Pee Dee	Pavements	FASecondaries	SFP	\$1,115 CON	\$1,561 CON	\$10,481					
			Pavements	Non-FA Secondaries	MTN	\$933 CON	\$6,531						
			Pavements	Non-FA Secondaries	SFP	\$661 CON	\$4,627						
			Pavements	Non-NHS Primary	SFP	\$1,931 CON	\$2,483 CON	\$3,311 CON	\$20,969				
+I-95 (Near MM 171 to near MM 193) (SB) /	2015-49	Pee Dee FLATS	Pavements	Interstates	NHP	\$50,000 CON							\$50,000
Intersection Improvement - SC 9/57 and S-76 /	2016-2	Pee Dee	System Upgrade - Rural	Pee Dee	STBGP	\$500 RW	\$3,000 CON						\$3,500

*Denotes Lump Sum project. See Lump Sum Summary for project breakdown.

+Denotes project with multiple counties.

Dollar amounts are reported in 1000's.

Page 1 of 1 11/10/2020 6:16 PM

Dillon

Highway

Project	Rank	COG/MPO	Program Category	Program	Federal Program	FY 2021 Planned	FY 2022 Planned	FY 2023 Planned	FY 2024 Planned	FY 2025 Planned	FY 2026 Planned	FY 2027 Planned	STIP Cost (2021-2027)
+CHATS - Bike/Pedestrian & Safety /		CHATS	System Upgrade - Urban	CHATS	STBGP	\$38 PL	\$38 PL						\$76
+CHATS - Regional Freight Plan /		CHATS	System Upgrade - Urban	CHATS	STBGP	\$31 PL	\$31 PL						\$62
+CHATS - Regional Intelligent Transportation System (ITS) Plan /		CHATS	System Upgrade - Urban	CHATS	STBGP	\$63 PL	\$63 PL						\$126
+CHATS - Regional Park and Ride Development Project /		BCD CHATS	System Upgrade - Urban	CHATS	STBGP	\$1,000 CON	\$1,000 CON						\$2,000
+CHATS - Transportation Modeling/Simulation System / Project matched with local funds		CHATS	System Upgrade - Urban	CHATS	STBGP	\$63 PL							\$63
+CHATS Management & Implemenation -Long Range Transporation Plan FY2022 / CHATS Management & Implemenation -Long Range Transporation Plan FY2021		CHATS	System Upgrade - Urban	CHATS	STBGP		\$31 PL						\$31
+CHATS -Management & Implementation of Congestion Management Plan FY2021 / CHATS - Management & Implementation of Congestion Management Plan FY2021		CHATS	System Upgrade - Urban	CHATS	STBGP	\$31 PL							\$31
+CHATS -Management & Implementation of Congestion Management Plan FY2022 / CHATS - Management & Implementation of Congestion Management Plan FY2022		CHATS	System Upgrade - Urban	CHATS	STBGP		\$31 PL						\$31
+CHATS Regional Bike/Ped Plan Maintenance & Implementation / Implement and Manage activities from the Regional Bike/Ped Plan Update		CHATS	System Upgrade - Urban	CHATS	STBGP		\$31 PL						\$31
+CHATS Regional Bike/Ped Plan Maintenance & Implementation FV 21/Implement and Manage activities from the Regional Bike/Ped Plan Update		CHATS	System Upgrade - Urban	CHATS	STBGP	\$31 PL							\$31
*Dorchester County Pavements /		BCD CHATS	Pavements	FASecondaries	SFP	\$1,421 CON	\$1,989 CON	\$13,355					
			Pavements	Non-FA Secondaries	MTN	\$822 CON	\$5,754						
			Pavements	Non-FA Secondaries	SFP	\$582 CON	\$4,074						
			Pavements	Non-NHS Primary	SFP	\$2,008 CON	\$2,582 CON	\$3,443 CON	\$21,805				
Intersection Improvement project SC 27 at S. Railroad Ave / geometry upgrade, signage, and markings	2020-10	BCD	System Upgrade - Rural	BCD	STBGP			\$50 PL	\$170 PE		\$200 RW	\$1,238 CON	\$1,658
+ITS System Implementation / Intelligent Transportation System (ITS) Implementation		CHATS	System Upgrade - Urban	CHATS	STBGP	\$1,000 CON	\$1,000 CON						\$2,000
Pavement Reconstruction I-26 (MM 172 to MM182) / Pavement Reconstruction I-26 (MM 172 to MM182)	2019-1	BCD	Pavements	Interstates	NHP	\$35 PL							\$35
Phase III Berlin Myers Parkway / New Construction and Right-Of-Way acquisition	2013-9	CHATS	Local	Local	LOC	\$10,000 CON	\$12,500 CON	\$12,500 CON					\$35,000
(\$7,331,000 in FY 2015 & \$7,331,000 in FY 2016 - Non-ARRA)			SIB	SIB	SIB	\$20,000 CON	\$10,000 CON						\$30,000
2010-NORMANA)			System Upgrade - Urban	CHATS	AC	\$24,000 CON							

Pending Changes Submitted Changes

Approved Changes

Dollar amounts are reported in 1000's.

Page 1 of 2 11/10/2020 6:16 PM

Dorchester

Highway

Project	Rank	COG/MPO	Program Category	Program	Federal Program	FY 2021 Planned	FY 2022 Planned	FY 2023 Planned	FY 2024 Planned	FY 2025 Planned	FY 2026 Planned	FY 2027 Planned	STIP Cost (2021-2027)
Phase III Berlin Myers Parkway / New Construction and Right-Of-Way acquisition	2013-9	CHATS	System Upgrade - Urban	CHATS	STBGP	\$12,500 CON	\$12,000 CON (ACC)	\$12,000 CON (ACC)					\$36,500
+Regional Transit Framework Plan / Project will be matched locally		CHATS	System Upgrade - Urban	CHATS	STBGP	\$31 PL	\$31 PL						\$62
Section/Corridor Improvements - SC 642 - S-373 (State Park Rd) to S-259 (Near Parlor Dr)/	2016-6	CHATS	Safety	Safety Improvements	HSP	\$2,000 CON							\$2,000
US 78 - Phase III (West of Old Orangeburg Rd (S- 22) to Berlin Myers Parkway) /		CHATS	SIB	SIB	SIB	\$3,250 RW							\$3,250
22) to berlin Myers Parkway) /			System Upgrade - Urban	CHATS	STBGP	\$4,557 RW							\$4,557
			Local	Dorchester Sales Tax	LOC		\$2,193 RW						\$2,193
 *US 78 (US 178 to SC 27S) / Part 2 Shoulder/Widening US 78 Phase II A *ROW Funding in FFY 2017 5778,000 for ROW (Guideshare) Construction Funding in FFY 2019 57,732,000 (Guideshare) *57,950,000 in Construction Funding in FFY 2019 (TIGER Funding) \$2,710,000 in Construction Funding in FFY 2019 (Dorchester County Sales Tax) US 78 Phase II B (New Phase) \$2,3948,000 in ROW Funding in FY 2019 (Guideshare) *52,948,000 in ROW Funding in FY 2019 (Dorchester County Sales Tax) *51,200,000 in Construction Funding in FY 2020 (Guideshare) *55,300,000 in Construction Funding in FY 2020 (Guideshare) *55,300,000 in Construction Funding in FY 2020 (Guideshare) *55,300,000 in Construction Funding in FY 2020 (IGER Fundis) *58,200,000 in Construction Funding in FY 2020 (Dorchester County Sales Tax) 	2013-2	BCD	System Upgrade - Rural	BCD	STBGP		\$6,329 CON (ACC)						\$6,329

*Denotes Lump Sum project. See Lump Sum Summary for project breakdown.

+Denotes project with multiple counties.

Pending Changes Submitted Changes Approved Changes

Dollar amounts are reported in 1000's.

Page 2 of 2 11/10/2020 6:16 PM

Dorchester

Highway

Project	Rank	COG/MPO	Program Category	Program	Federal Program	FY 2021 Planned	FY 2022 Planned	FY 2023 Planned	FY 2024 Planned	FY 2025 Planned	FY 2026 Planned	FY 2027 Planned	STIP Cost (2021-2027)	Remaining Cost (2028+)
*Edgefield County Pavements /		Upper Savannah	Pavements	FASecondaries	SFP	\$1,608 CON	\$2,251 CON	\$15,114						
		Savainian	Pavements	Non-FA Secondaries	MTN	\$688 CON	\$4,816							
			Pavements	Non-FA Secondaries	SFP	\$487 CON	\$3,409							
			Pavements	Non-NHS Primary	SFP	\$1,955 CON	\$2,513 CON	\$3,351 CON	\$21,223					
S-140 over Sleepy Creek Bridge Replacement / S-140 over Sleepy Creek Bridge Replacement - Closed & Load Restricted Bridges - Year 1	2017-73	Upper Savannah	Bridges	Off-System	STBGP	\$17 RW	\$2,873 CON						\$2,890	
US 25 from Greenhouse Road to SC 19 / (Phase II) (Widen to 4 lanes)	2014-2	Upper Savannah	System Upgrade - Rural	Upper Savannah	STBGP									\$14,000

*Denotes Lump Sum project. See Lump Sum Summary for project breakdown.



Dollar amounts are reported in 1000's.

Page 1 of 1 11/10/2020 6:16 PM

Edgefield

Highway

Project	Rank	COG/MPO	Program Category	Program	Federal Program	FY 2021 Planned	FY 2022 Planned	FY 2023 Planned	FY 2024 Planned	FY 2025 Planned	FY 2026 Planned	FY 2027 Planned	STIP Cost (2021-2027)
*+Closed and Load Restricted Design Build Package 2021-1 (District 4) / S-S8 Moffitt Creek Road over Little Rocky Creek Bridge Replacement S-300 Rambo Road over Little Rocky Branch S-214 over Little Creek Bridge Replacement S-97 Josh Log Road over Tributary to Flat Creek S-87 Delta Road over Padgetts Creek S-97 over Goforth Creek Bridge Replacement S-265 over Manning Creek Bridge Replacement S-119 Bridge Replacement over Bear Creek		Appalachian, Catawba,Cent ral Midlands		Off-System	STBGP	\$16,634 CON							\$16,634
*Fairfield County Pavements /		Central Midlands	Pavements	FASecondaries	SFP	\$1,663 CON	\$2,328 CON	\$15,631					
		COATS	Pavements	Non-FA Secondaries	MTN	\$796 CON	\$5,572						
			Pavements	Non-FA Secondaries	SFP	\$564 CON	\$3,948						
			Pavements	Non-NHS Primary	SFP	\$3,449 CON	\$4,434 CON	\$5,912 CON	\$37,443				
S-258 (Blink Bonnie Rd) Bridge Replacement over Thorntree Creek / S-258 (Blink Bonnie Rd) Bridge Replacement over Thorntree Creek - Load Restricted - Year 3 - Off-system	2008-108	Central Midlands	Bridges	Off-System	STBGP		\$25 RW		\$2,200 CON				\$2,225

+Denotes project with multiple counties.

Fairfield

Page 1 of 1

Pending Changes Submitted Changes Approved Changes

Dollar amounts are reported in 1000's.

Highway

Project Rank COG/MPO Program Program Federal FY 2021 FY 2022 FY 2023 FY 2024 FY 2025 FY 2026 FY 2027 STIP Cost Category Program Planned Planned Planned Planned Planned Planned Planned (2021-2027) *Florence County Pavements / Pee Dee Pavements FA Secondaries SFP \$4,018 CON \$5,625 CON \$5,625 CON \$5,625 CON \$5,625 CON \$5,625 CON \$5,625 CON \$37,768 FLATS Non-FA MTN \$1,576 CON \$11,032 Pavements Secondaries Pavements Non-FA SFP \$1,116 CON \$7,812 Secondaries Pavements Non-NHS SFP \$3,497 CON \$4,497 CON \$5,995 CON \$5,995 CON \$5,995 CON \$5,995 CON \$5,995 CON \$37,969 Primary +I-95 (Near MM 171 to near MM 193) (SB) / 2015-49 Pee Dee Pavements Interstates NHP \$50,000 CON \$50,000 FLATS US 76 over Lynches River / Bridge Replacement 2014-21 FLATS FA Non-NHS STBGP \$14,560 CON \$14,560 Bridges

*Denotes Lump Sum project. See Lump Sum Summary for project breakdown.

+Denotes project with multiple counties.



Dollar amounts are reported in 1000's.

Page 1 of 1 11/10/2020 6:16 PM

Florence

Highway

Project	Rank	COG/MPO	Program Category	Program	Federal Program	FY 2021 Planned	FY 2022 Planned	FY 2023 Planned	FY 2024 Planned	FY 2025 Planned	FY 2026 Planned	FY 2027 Planned	STIP Cost (2021-2027)
+Andrews Bypass / (Phase II) US 521 North of Andrews to SC 41	2013-1	Waccamaw	System Upgrade - Rural	Waccamaw	AC		\$24,000 CON						
			System Upgrade - Rural	Waccamaw	STBGP		\$12,000 CON	\$12,000 CON (ACC)	\$12,000 CON (ACC)				\$36,000
Black River Road /	2013-27	GSATS	System Upgrade - Urban	GSATS	STBGP	\$450 RW				\$4,100 CON			\$4,550
*Georgetown County Pavements /		Waccamaw GSATS	Pavements	FASecondaries	SFP	\$1,553 CON	\$2,174 CON	\$2,174 CON	\$2,174 CON	\$2,174 CON	\$2,174 CON	\$2,174 CON	\$14,597
		GSAIS	Pavements	Non-FA Secondaries	MTN	\$779 CON	\$779 CON	\$779 CON	\$779 CON	\$779 CON	\$779 CON	\$779 CON	\$5,453
			Pavements	Non-FA Secondaries	SFP	\$552 CON	\$552 CON	\$552 CON	\$552 CON	\$552 CON	\$552 CON	\$552 CON	\$3,864
			Pavements	Non-NHS Primary	SFP	\$1,797 CON	\$2,310 CON	\$3,080 CON	\$3,080 CON	\$3,080 CON	\$3,080 CON	\$3,080 CON	\$19,507
Riverwood Dr. & Old Kings Hwy / Riverwood Dr. & Old Kings Hwy		GSATS	System Upgrade - Urban	GSATS	STBGP	\$325 RW		\$4,000 CON					\$4,325
S-45 (Tomahawk Street) Bridge Replacement over Tributary to Boser Swamp in Georgetown County / Closed and Load Restricted Bridge Replacement -S-45 (Tomahawk Street) over Tributary to Boser Swamp. (Ports Creek)	2014-1	Waccamaw	Bridges	Off-System	STBGP	\$965 CON							\$965

*Denotes Lump Sum project. See Lump Sum Summary for project breakdown.

+Denotes project with multiple counties.



Dollar amounts are reported in 1000's.

Page 1 of 1 11/10/2020 6:16 PM

Georgetown

Highway

Project	Rank	COG/MPO	Program Category	Program	Federal Program	FY 2021 Planned	FY 2022 Planned	FY 2023 Planned	FY 2024 Planned	FY 2025 Planned	FY 2026 Planned	FY 2027 Planned	STIP Cost (2021-2027)	Remaining Cost (2028+)
Augusta Street Area Bike / Bike Lane	2016-3	GPATS	System Upgrade - Urban	GPATS	STBGP		\$200 PL						\$200	
Batesville Road (S-164) (Phase II) (Pelham Road to Pelham Road to the Parkway) / (Three lanes,	2013-16	GPATS	System Upgrade - Urban	GPATS	STBGP				\$1,900 RW	\$2,500 CON	\$8,500 CON (ACC)		\$12,900	
wide outside lane, and sidewalks)			System Upgrade - Urban	GPATS	AC					\$8,500 CON				
Butler Road (S-107) (Bridges Road to US 276) / (4 lanes, divided, bike lanes, and sidewalks)	2013-16	GPATS	System Upgrade - Urban	GPATS	STBGP	\$1,000 RW		\$4,500 CON	\$10,000 CON (ACC)				\$15,500	
			System Upgrade - Urban	GPATS	AC			\$10,000 CON						
Garlington Road from SC 146 to Roper Mountain Road / Corridor improvement	2016-1	GPATS	System Upgrade - Urban	GPATS	STBGP		\$300 PL						\$300	
*Greenville County Pavements /		Appalachian GPATS	Pavements	FASecondaries	SFP	\$5,971 CON	\$8,360 CON	\$8,360 CON	\$8,360 CON	\$8,360 CON	\$8,360 CON	\$8,360 CON	\$56,131	
		GFAIS	Pavements	Non-FA Secondaries	MTN	\$1,106 CON	\$1,106 CON	\$1,106 CON	\$1,106 CON	\$1,106 CON	\$1,106 CON	\$1,106 CON	\$7,742	
			Pavements	Non-FA Secondaries	SFP	\$783 CON	\$783 CON	\$783 CON	\$783 CON	\$783 CON	\$783 CON	\$783 CON	\$5,481	
			Pavements	Non-NHS Primary	SFP	\$4,999 CON	\$6,427 CON	\$8,570 CON	\$8,570 CON	\$8,570 CON	\$8,570 CON	\$8,570 CON	\$54,276	
Greer Taylors Greenway / Shared-Use Path	2017-4	GPATS	System Upgrade - Urban	GPATS	STBGP					\$25 PL			\$25	
Grove Road from US 25 to W. Faris Road / Corridor improvement	2016-3	GPATS	System Upgrade - Urban	GPATS	STBGP		\$500 PL						\$500	
Haywood Road and Pelham Road / Intersection improvement	2016-2	GPATS	System Upgrade - Urban	GPATS	STBGP		\$250 PL						\$250	
+I-85 Safety Improvements MP 30-60 / I-85 Interstate Safety Improvements MP 30-60 Anderson, Greenville and Spartanburg	2018-6	GPATS,SPATS	Safety	Safety Improvements	HSP	\$3,000 CON							\$3,000	
+I-85 Widening from near SC 153 (Exit 40) to near SC 85 (Exit 69) /	2007-5	GPATS, SPATS	System Upgrade - Interstate	Widening/New Construction	AC							\$714,500 CON		
			System Upgrade - Interstate	Widening/New Construction	NHP							\$10,000 CON	\$10,000	\$704,499
Intersection Improvement S-83 (Old Grove Rd)/L-27 (Bracken Rd) / Safety Improvements at S-83 (Old Grove Rd)/L-27 (Bracken Rd)	2020-3	GPATS	Safety	Safety Improvements	HSP	\$100 RW	\$2,000 CON						\$2,100	
Intersection improvement SC 81 (Anderson Rd)/ S-327 (Old Dunham Bridge Rd) / Safety improvements at SC 81 (Anderson Rd)/ S-327 (Old Dunham Bridge Rd)		GPATS	Safety	Safety Improvements	HSP	\$50 RW	\$1,000 CON						\$1,050	
Intersection Improvements - SC 291 (N Pleasantburg Dr) and White Oak Dr /	2016-7	GPATS	Safety	Safety Improvements	HSP	\$150 CON							\$150	
Laurens Road Improvements (I-85 to Innovation Drive) / Corridor improvement	2017-4	GPATS	System Upgrade - Urban	GPATS	STBGP					\$40 PL			\$40	
Mauldin Golden Strip Gateway/Shared use path	2016-1	GPATS	System Upgrade - Urban	GPATS	STBGP		\$150 PL						\$150	
Mckelvey Rd (S-154) over Huff Creek / Bridge Replacement	2017-120	Appalachian GPATS	Bridges	FA Non-NHS	STBGP		\$125 RW		\$4,325 CON				\$4,450	
Pleasantburg Drive and Rutherford Road / Intersection improvement	2016-3	GPATS	System Upgrade - Urban	GPATS	STBGP		\$250 PL						\$250	

Pending Changes Submitted Changes Approved Changes

Dollar amounts are reported in 1000's.

Page 1 of 3 11/10/2020 6:16 PM

Greenville

Highway

Project	Rank	COG/MPO	Program Category	Program	Federal Program	FY 2021 Planned	FY 2022 Planned	FY 2023 Planned	FY 2024 Planned	FY 2025 Planned	FY 2026 Planned	FY 2027 Planned	STIP Cost (2021-2027)	Remaining Cost (2028+)
Roper Mountain Extension (S-S47) (Pelham Road to Roper Mountain Road) / (This project may be combined with the Roper Mountain Road project for cost savings, if possible) (Three lanes, bike lanes, and sidewalk on one side)	2013-14	GPATS	System Upgrade - Urban	GPATS	STBGP	\$5,500 CON (ACC)							\$5,500	
Roper Mountain Road (S-548) (Roper Mountain Rd Extension (S-547) to Garlington Rd) / (This project may be combined with the Roper Mountain Road project for cost savings, if possible) (Three lanes, bike lanes, and sidewalk on one side)	2013-15	GPATS	System Upgrade - Urban	GPATS	STBGP	\$4,500 CON (ACC)							\$4,500	
Safety Improvements/RSA SC 183 / Safety Improvements/RSA SC 183 (MP 4.2 - 6.0)		GPATS	Safety	Safety Improvements	HSP	\$250 PE	\$50 RW	\$2,000 CON					\$2,300	
Safety Improvements/RSA US 29 / Road Safety Audit Project Safety Improvements/RSA US 29 (MP 8.6 - 11.3) Safety Improvements/RSA US 29 (MP 14.4 - 17)		GPATS	Safety	Safety Improvements	HSP	\$500 PE	\$50 RW	\$4,000 CON					\$4,550	
SC 253 (E Blue Ridge Rd) @ US 276 (Poinsett Hwy) Intersection Improvement / SC 253 (E Blue Ridge Rd) @ US 276 (Poinsett Hwy) Intersection Improvement	2017-4	GPATS	System Upgrade - Urban	GPATS	STBGP					\$35 PL			\$35	
Section/Corridor Improvements - S-279 (Reid School Rd) MP 2.60 to MP 3.10 /	2015-24	GPATS	Safety	Safety Improvements	HSP	\$1,600 CON							\$1,600	
Section/Corridor Improvements - SC 146 - S-183 (Roper Mountain Rd) to S-654 (Bagwell Rd) /	2016-2	GPATS	Safety	Safety Improvements	HSP	\$50 RW \$1,600 CON							\$1,650	
Section/Corridor Improvements - US 25 - I-85 to S-782 (Lily St) /	2016-8	GPATS	Safety	Safety Improvements	HSP	\$50 RW \$1,300 CON							\$1,350	
Traffic Signal Retiming Corridor - East Butler (Mauldin)/		GPATS	System Upgrade - Urban	GPATS	STBGP	\$70 CON							\$70	
Traffic Signal Retiming Corridor - Fairview Road (Simpsonville)/		GPATS	System Upgrade - Urban	GPATS	STBGP	\$90 CON							\$90	
Traffic Signal Retiming Corridor - US 276 (Cherrydale) /		GPATS	System Upgrade - Urban	GPATS	STBGP	\$80 CON							\$80	
Travelers Rest Shared Use Path / Shared Use Path, Bike Lanes	2017-5	GPATS	System Upgrade - Urban	GPATS	STBGP					\$20 PL			\$20	
US 123 Academy St. Improvements (Pendleton St to Washington Ave) / Corridor improvement	2017-4	GPATS	System Upgrade - Urban	GPATS	STBGP					\$60 PL			\$60	
US 25 (White Horse Rd) @ SC 253 (W Blue Ridge Rd) Intersection Improvements / Intersection Improvement	2017-4	GPATS	System Upgrade - Urban	GPATS	STBGP					\$25 PL			\$25	
US 25 NB & SB over S-119 & North Saluda River / Bridge Rehabilitation	2016-38	Appalachian	Bridges	Interstate/NHS	NHP		\$100 RW	\$2,520 CON					\$2,620	
US 29/Mills Avenue from Augusta Street to Stevens Street / Corridor Improvement	2016-2	GPATS	System Upgrade - Urban	GPATS	STBGP		\$500 PL						\$500	



Dollar amounts are reported in 1000's.

Page 2 of 3 11/10/2020 6:16 PM

Greenville

Highway

Project	Rank	COG/MPO	Program Category	Program	Federal Program	FY 2021 Planned	FY 2022 Planned	FY 2023 Planned	FY 2024 Planned	FY 2025 Planned	FY 2026 Planned	FY 2027 Planned	STIP Cost (2021-2027)	Remaining Cost (2028+)
West Georgia Road (S-272) from Neely Ferry Road to Fork Shoals Road / West Georgia Road Corridor Improvements at the intersections of Neely Ferry Road (I-2711), East Standing Springs Road (I-155), and Rocky Creek Road (S- 453). West Georgia Road will also be widened from Morning Mist Lane (I-9072) to Malibu Lane (L-9678) and Ketle Oak Way (L-8504) to Rio Grande Place (Private). (FPA-10-19)		GPATS	Other Allocated Funds	SAFETEA-LU	OAF		\$250 RW		\$2,211 CON				\$2,461	
Woodruff Road Parallel / (Woodruff Road to Miller Road)	2015-1	GPATS	System Upgrade - Urban	GPATS	AC		\$28,350 RW							
(Four Lane Divided, Planted Median, and Multi- use Path)			System Upgrade - Urban	GPATS	STBGP		\$8,750 RW	\$9,450 RW (ACC)	\$9,450 RW (ACC)	\$9,450 RW (ACC)		\$76,000 CON	\$113,100	
Woodside Streetscape Project / Multi-use path, sidewalks, crosswalks, curb ramps,		GPATS	Enhancement	MPO	ENH	\$107 CON							\$107	
streetscape lighting & landscaping at Fairview & Woodside, Woodside & Jones, & Jones to			Local	Local	STF	\$310 CON							\$310	
Wall in City of Fountain Inn			Other Allocated Funds	Appalachian Development	APD	\$313 CON							\$313	

*Denotes Lump Sum project. See Lump Sum Summary for project breakdown.

+Denotes project with multiple counties.

Dollar amounts are reported in 1000's.


Page 3 of 3 11/10/2020 6:16 PM

Greenville

Highway

Project Rank COG/MPO Program Program Federal FY 2021 FY 2022 FY 2023 FY 2024 FY 2025 FY 2026 FY 2027 STIP Cost Category Program Planned Planned Planned Planned Planned Planned Planned (2021-2027) *Greenwood County Pavements / Upper Pavements FA Secondaries SFP \$2,027 CON \$2,838 CON \$2,838 CON \$2,838 CON \$2,838 CON \$2,838 CON \$2,838 CON \$19,055 Savannah Non-FA MTN \$749 CON \$5,243 Pavements Secondaries Pavements Non-FA SFP \$531 CON \$3,717 Secondaries Pavements Non-NHS SFP \$2,603 CON \$3,347 CON \$4,462 CON \$4,462 CON \$4,462 CON \$4,462 CON \$4,462 CON \$28,260 Primary S-102 over Ninety Six Creek Bridge 2017-36 Upper Bridges Off-System STBGP \$15 RW \$5,615 CON \$5,630 Replacement / S- 102 over Ninety Six Creek Savannah Bridge Replacement - Closed & Load Restricted Bridges - Year 1 - Off-System S-268 over Rocky Creek - Greenwood / S-268 2017-163 FA Non-NHS STBGP \$25 RW \$3,773 CON \$3,798 Upper Bridges (Haltiwanger Rd) over Rocky Creek Bridge Savannah Replacement - Greenwood - Closed & Load Restricted Bridges - Year 3 On-System S-27 over Ninety Six Creek Bridge Replacement 2017-24 Upper Bridges Off-System STBGP \$17 RW \$2,548 CON \$2,565 /S-27 over Ninety Six Creek Bridge Savannah Replacement - Closed & Load Restricted Bridges - Year 1 SC 34 over Wilson Creek / Bridge Replacement 2014-326 STBGP \$7,972 CON \$7,972 Upper Bridges FA Non-NHS Savannah

*Denotes Lump Sum project. See Lump Sum Summary for project breakdown.



Dollar amounts are reported in 1000's.

Page 1 of 1 11/10/2020 6:17 PM

Greenwood

Highway

FY 2026 Project Rank COG/MPO Program Program Federal FY 2021 FY 2022 FY 2023 FY 2024 FY 2025 FY 2027 STIP Cost Category Program Planned Planned Planned Planned Planned Planned Planned (2021-2027) *Hampton County Pavements / Lowcountry Pavements FA Secondaries SFP \$1,126 CON \$1,576 CON \$1,576 CON \$1,576 CON \$1,576 CON \$1,576 CON \$1,576 CON \$10,582 Non-FA MTN \$751 CON \$5,257 Pavements Secondaries Pavements Non-FA SFP \$532 CON \$3,724 Secondaries Pavements Non-NHS SFP \$2,130 CON \$2,738 CON \$3,651 CON \$3,651 CON \$3,651 CON \$3,651 CON \$3,651 CON \$23,123 Primary +I-95 Resurfacing (near MM 33 to near MM 68 2015-14,2015-52 Lowcountry Pavements Interstates NHP \$82,000 CON \$82,000 (NB/SB) / Resurfacing of concrete/asphalt pavement along NB/SB lanes of Interstate 95 from MM 33 to MM 68 within Colleton County. Pocotaligo Road (S-17) Bridge Replacement 2017-109 STBGP \$25 RW \$2,000 CON \$2,025 FA Non-NHS Lowcountry Bridges over Broadwater Creek. / Bridge Replacement along Pocotaligo Road (S-17) over Broadwater Creek in Hampton County. Rock Spring Road (S-51) Bridge Replacement 2017-168 Lowcountry Bridges Off-System STBGP \$1,902 CON \$1,902 over Unnamed Creek / Bridge replacement along Rock Spring Road (S-51) over Unnamed Creek in Hampton County. *Denotes Lump Sum project. See Lump Sum Summary for project breakdown.

+Denotes project with multiple counties.

Pending Changes Submitted Changes Approved Changes

Dollar amounts are reported in 1000's.

Page 1 of 1 11/10/2020 6:17 PM

Hampton

Highway

Project	Rank	COG/MPO	Program Category	Program	Federal Program	FY 2021 Planned	FY 2022 Planned	FY 2023 Planned	FY 2024 Planned	FY 2025 Planned	FY 2026 Planned	FY 2027 Planned	STIP Cost (2021-2027)
Broadway/Oak/9th Ave. N. Myrtle Beach / Broadway/Oak/9th Ave. N. Myrtle Beach - Intersection Improvement		GSATS	System Upgrade - Urban	GSATS	STBGP					\$325 RW	\$3,350 CON		\$3,675
Coastal Carolina Pedestrian Safety Improvements / Coastal Carolina Pedestrian		GSATS	Enhancement	Rural	ENH	\$50 RW							\$50
Safety Improvements along SC-544 from Cox			C Program	C Program	стс		\$300 CON						\$300
Ferry Rd. to Founders Dr. FPA-7-19			Enhancement	Bicycle & Pedestrian	ENH		\$425 CON						\$425
			Local	Local	LOC		\$200 CON						\$200
Conway Perimeter Road Phase II / New Location from US Highway 378 (at El-Bethel Road) to US 701 South		GSATS	Local	Horry Sales Tax	LOC	\$5,000 RW		\$11,400 CON					\$16,400
Forestbrook Road (S-137) Widening / Forestbrook Road (S-137) Widening from US Highway 501 to Dick Pond Road (S-616)		GSATS	Local	Horry Sales Tax	LOC	\$15,000 RW			\$69,100 CON				\$84,100
Fred Nash Boulevard Connection / Construct new three lane road extending Fred Nash Blvd to Harrelson Blvd		GSATS	Local	Horry Sales Tax	LOC	\$3,000 RW	\$14,800 CON						\$17,800
*Horry County Pavements /		Waccamaw GSATS	Pavements	FASecondaries	SFP	\$3,968 CON	\$5,555 CON	\$37,298					
		GSAIS	Pavements	Non-FA Secondaries	MTN	\$1,227 CON	\$8,589						
			Pavements	Non-FA Secondaries	SFP	\$869 CON	\$6,083						
			Pavements	Non-NHS Primary	SFP	\$3,628 CON	\$4,665 CON	\$6,220 CON	\$39,393				
S-472 (Hwy 472) Bridge Replacement over Horsepen Creek in Horry County / Closed and Load Restricted Bridge Replacement - S-472 (Hwy 472) over Horsepen Creek. Bridge of Kingston Lake	2012-1	GSATS	Bridges	Off-System	STBGP	\$2,215 CON							\$2,215
S-548 over Tributary to Crabtree Swamp / S-548 over Tributary to Crabtree Swamp	2017-114	Waccamaw GSATS	Bridges	FA Non-NHS	STBGP	\$100 RW	\$1,675 CON						\$1,775
S-57 & S-111 Intersection Improvement / S-57 & S-111 Intersection Improvement		GSATS	Local	стс	стс	\$1,192 CON							\$1,192
3-111 Intersection improvement			System Upgrade - Urban	GSATS	STBGP	\$2,350 CON							\$2,350
S-97 (Brunson Spring Rd.) over Palmetto Swamp /	2014-1	Waccamaw	Bridges	FA Non-NHS	STBGP	\$50 RW	\$2,417 CON						\$2,467
SC 31 Extension to NC / Extend SC 31 (Carolina Bays Parkway) from SC 9 to NC state line		GSATS	Local	Horry Sales Tax	LOC		\$10,000 RW			\$160,000 CON			\$170,000
SC Highway 9 East Widening / 1.2 mile widening project as part of the Ride III Local Option Sales Tax Projects.		Waccamaw	Local	Horry Sales Tax	LOC	\$4,000 RW	\$16,200 CON						\$20,200
SELL / (Funding includes a transfer of \$4.0 million in the State Highway Fund allocated for the development of I-74 and \$500,000 of state funding shall be made available for the routing, planning, and construction)		GSATS	Local	Horry Sales Tax	LOC		\$15,000 RW						\$15,000
Tournament Blvd. & McDowell Shortcut / Tournament Blvd. & McDowell Shortcut-GSATS Round 3 Intersection Projects		GSATS	System Upgrade - Urban	GSATS	STBGP	\$600 RW	\$3,650 CON						\$4,250

Pending Changes Submitted Changes

Approved Changes

Dollar amounts are reported in 1000's.

Page 1 of 2 11/10/2020 6:17 PM

Horry

Highway

Project	Rank	COG/MPO	Program Category	Program	Federal Program	FY 2021 Planned	FY 2022 Planned	FY 2023 Planned	FY 2024 Planned	FY 2025 Planned	FY 2026 Planned	FY 2027 Planned	STIP Cost (2021-2027)
US 17 and 27th Avenue S North Myrtle Beach / US 17 and 27th Avenue S North Myrtle Beach- Intersection Improvement		GSATS	System Upgrade - Urban	GSATS	STBGP		\$200 RW			\$1,400 CON			\$1,600
US 17 Bypass (Shetland to Backgate) / Widen to 6 lanes	2013-24	GSATS	System Upgrade - Urban	GSATS	AC		\$7,500 CON						
			System Upgrade - Urban	GSATS	STBGP		\$4,700 CON	\$7,500 CON (ACC)					\$12,200
US 378 and 16th Avenue Conway / US 378 and 16th Avenue Conway - Intersection Improvement		GSATS	System Upgrade - Urban	GSATS	STBGP		\$188 RW			\$1,750 CON			\$1,938
US 501 Realignment from Broadway Street to 7th Avenue North / Realign US 501 at Broadway Street to intersect with 7th Avenue North. Install sidewalks and improve intersection at 7th Avenue North		GSATS	Local	Horry Sales Tax	LOC	\$5,500 RW	\$6,900 CON						\$12,400
US 701 North Widening (North Conway) / Widen US 701 North from SC 319 to SC 22 to 5 Ianes		GSATS	Local	Horry Sales Tax	LOC		\$50,100 CON						\$50,100
US Highway 17 Bus Intersection Improvements - Garden City / US 17 Bus @ Inlet Square Mall/Mt. Gilead Rd. US 17 Bus @ Atlantic Avenue US 17 Bus @ Garden City Connector/Pine Avenue		GSATS	Local	Horry Sales Tax	LOC	\$5,000 RW	\$13,300 CON						\$18,300
US Highway 701 Widening / US 701 widening - north of Loris as part of the Ride III Local Option Sales Tax Program		Waccamaw	Local	Horry Sales Tax	LOC		\$5,000 CON						\$5,000
US Hwy 501 Corridor Improvements / US Hwy 501 Corridor Improvements (SC 31 to SC 544)		GSATS	Local	Horry Sales Tax	LOC	\$7,500 RW	\$40,000 CON						\$47,500

*Denotes Lump Sum project. See Lump Sum Summary for project breakdown.

Pending Changes Submitted Changes Approved Changes

Dollar amounts are reported in 1000's.

Page 2 of 2 11/10/2020 6:17 PM

Horry

Highway

Project	Rank	COG/MPO	Program Category	Program	Federal Program	FY 2021 Planned	FY 2022 Planned	FY 2023 Planned	FY 2024 Planned	FY 2025 Planned	FY 2026 Planned	FY 2027 Planned	STIP Cost (2021-2027)
I-95 Bridge Replacements over SC 46 / Bridge Replacement	2016-26	LATS	Bridges	Interstate/NHS	SFP		\$13,300 CON						\$13,300
+I-95 Resurfacing (near MM 33 to near MM 68 (NB/SB) / Resurfacing of concrete/asphalt pavement along NB/SB lanes of Interstate 95 from MM 33 to MM 68 within Colleton County.	2015-14,2015-52	Lowcountry	Pavements	Interstates	NHP	\$82,000 CON							\$82,000
I-95 SB over Bagshaw Swamp / Bridge Replacement	2016-12	LATS	Bridges	Interstate/NHS	SFP		\$4,309 CON						\$4,309
*Jasper County Pavements /		Lowcountry	Pavements	FASecondaries	SFP	\$706 CON	\$988 CON	\$6,634					
			Pavements	Non-FA Secondaries	MTN	\$540 CON	\$3,780						
			Pavements	Non-FA Secondaries	SFP	\$382 CON	\$2,674						
			Pavements	Non-NHS Primary	SFP	\$2,585 CON	\$3,324 CON	\$4,431 CON	\$28,064				
Kingfisher Pond Access Road FLAP project / Rehabilitation of Kingfisher Pond Access Road (S-103)		LATS	Federal Lands	Federal Lands	FL	\$35 CON							\$35

*Denotes Lump Sum project. See Lump Sum Summary for project breakdown.

+Denotes project with multiple counties.



Dollar amounts are reported in 1000's.

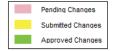
Page 1 of 1 11/10/2020 6:17 PM

Jasper

Highway

Project	Rank	COG/MPO	Program Category	Program	Federal Program	FY 2021 Planned	FY 2022 Planned	FY 2023 Planned	FY 2024 Planned	FY 2025 Planned	FY 2026 Planned	FY 2027 Planned	STIP Cost (2021-2027)
*Kershaw County Pavements /		Santee Lynches	Pavements	FASecondaries	SFP	\$2,359 CON	\$3,303 CON	\$3,303 CON	\$3,303 CON	\$3,303 CON	\$3,303 CON	\$3,303 CON	\$22,177
		COATS	Pavements	Non-FA Secondaries	MTN	\$1,349 CON	\$1,349 CON	\$1,349 CON	\$1,349 CON	\$1,349 CON	\$1,349 CON	\$1,349 CON	\$9,443
			Pavements	Non-FA Secondaries	SFP	\$956 CON	\$956 CON	\$956 CON	\$956 CON	\$956 CON	\$956 CON	\$956 CON	\$6,693
			Pavements	Non-NHS Primary	SFP	\$1,884 CON	\$2,422 CON	\$3,229 CON	\$3,229 CON	\$3,229 CON	\$3,229 CON	\$3,229 CON	\$20,45
US 1 at SCL Railroad (No. 1) / Bridge Replacement	2016-28	COATS	Bridges	Interstate/NHS	NHP		\$10,316 CON						\$10,31
US 521 over Old RR Bed / Bridge Replacement	2016-32	Santee Lynches	Bridges	Interstate/NHS	NHP			\$50 RW \$800 CON					\$850

*Denotes Lump Sum project. See Lump Sum Summary for project breakdown.



Dollar amounts are reported in 1000's.

Page 1 of 1 11/10/2020 6:17 PM

Kershaw

Highway

Project	Rank	COG/MPO	Program Category	Program	Federal Program	FY 2021 Planned	FY 2022 Planned	FY 2023 Planned	FY 2024 Planned	FY 2025 Planned	FY 2026 Planned	FY 2027 Planned	STIP Cost (2021-2027)
*+Closed and Load Restricted Design Build Package 2021-1 [District 4]/ S-58 Moffitt Creek Road over Little Rocky Creek Bridge Replacement S-300 Rambo Road over Little Rocky Branch S-214 over Little Creek Bridge Replacement S-97 Josh Log Road over Tributary to Flat Creek S-87 Delta Road over Pagetts Creek S-97 over GoForth Creek Bridge Replacement S-265 over Manning Creek Bridge Replacement S-119 Bridge Replacement over Bear Creek		Appalachian, Catawba,Cent ral Midlands		Off-System	STBGP	\$16,634 CON							\$16,634
Intersection Improvements - US 521 at Marvin Road Intersection /	2014-4	RFATS	System Upgrade - Urban	RFATS	STBGP	\$2,843 CON							\$2,843
*Lancaster County Pavements /		Catawba	Pavements	FASecondaries	SFP	\$2,941 CON	\$4,118 CON	\$4,118 CON	\$4,118 CON	\$4,118 CON	\$4,118 CON	\$4,118 CON	\$27,649
			Pavements	Non-FA Secondaries	MTN	\$913 CON	\$913 CON	\$913 CON	\$913 CON	\$913 CON	\$913 CON	\$913 CON	\$6,391
			Pavements	Non-FA Secondaries	SFP	\$647 CON	\$647 CON	\$647 CON	\$647 CON	\$647 CON	\$647 CON	\$647 CON	\$4,529
			Pavements	Non-NHS Primary	SFP	\$2,396 CON	\$3,080 CON	\$4,107 CON	\$4,107 CON	\$4,107 CON	\$4,107 CON	\$4,107 CON	\$26,011
Preservation: S-541 (Douglas Road) from SC 200 (Great Falls Highway) to S-19 (Lynwood Drive) /	2015-18	Catawba	System Upgrade - Rural	Catawba	STBGP		\$5 PE \$900 CON						\$905
S-26 Fork Hill Rd over Little Lynches Creek /S- 26 Fork Hill Rd over Little Lynches Creek Bridge Replacement	2017-143	Catawba	Bridges	FA Non-NHS	STBGP		\$50 RW	\$4,200 CON					\$4,250
S-294 Uriah Road over Camp Branch / S-294 Uriah Road over Camp Branch Bridge Replacement	2017-149	Catawba	Bridges	Off-System	STBGP		\$50 RW		\$1,500 CON				\$1,550
SC 9 over Gills Creek / Bridge Replacement	2016-40	Catawba	Bridges	Interstate/NHS	NHP	\$321 RW				\$5,624 CON			\$5,945
SC 9 over Wildcat Creek / Bridge Replacement	2016-44	Catawba	Bridges	Interstate/NHS	NHP	\$279 RW				\$13,047 CON			\$13,326
System Improvement - S-28 Shiloh Unity Rd from US 521 (Charlotte Highway) to SC 200 (Monroe Highway) /	2015-10	Catawba	System Upgrade - Rural	Catawba	STBGP	\$5 PE \$3,257 CON							\$3,262
System Improvement - Taxahaw Road /	2015-8	Catawba	System Upgrade - Rural	Catawba	STBGP		\$5 PE \$886 CON						\$891
Tabernacle Road improvements near Buford High School / This project is an operational improvement as a result of a new traffic pattern occurring in the area and congestion shifting from SC 522 to Tabernacle Road.		Catawba	System Upgrade - Rural	Catawba	STBGP	\$700 CON							\$700

*Denotes Lump Sum project. See Lump Sum Summary for project breakdown.

+Denotes project with multiple counties.



Dollar amounts are reported in 1000's.

Page 1 of 1 11/10/2020 6:17 PM

Lancaster

Highway

Project Rank COG/MPO Program Program Federal FY 2021 FY 2022 FY 2023 FY 2024 FY 2025 FY 2026 FY 2027 STIP Cost Category Program Planned Planned Planned Planned Planned Planned Planned (2021-2027) *Laurens County Pavements / Upper Pavements FA Secondaries SFP \$2,350 CON \$3,290 CON \$3,290 CON \$3,290 CON \$3,290 CON \$3,290 CON \$3,290 CON \$22,090 Savannah \$1,182 CON Non-FA MTN \$1,182 CON \$1,182 CON \$1,182 CON \$1,182 CON \$1,182 CON \$1,182 CON \$8,274 GPATS Pavements Secondaries Pavements Non-FA SFP \$837 CON \$5,859 Secondaries Pavements Non-NHS SFP \$3,738 CON \$4,807 CON \$6,409 CON \$6,409 CON \$6,409 CON \$6,409 CON \$6,409 CON \$40,590 Primary S-300 over Branch of Shell Creek Bridge 2017-80 Upper Bridges Off-System STBGP \$1,503 CON \$1,503 Replacement / S-300 over Branch of Shell Creek Savannah Bridge Replacement - Closed & Load Restricted Bridges - Year 1 US 76 over Reedy River / Bridge Replacement 2016-45 Interstate/NHS NHP \$25 RW \$10,294 CON \$10,319 Bridges Upper Savannah

*Denotes Lump Sum project. See Lump Sum Summary for project breakdown.



Dollar amounts are reported in 1000's.

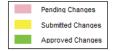
Page 1 of 1 11/10/2020 6:17 PM

Laurens

Highway

Project	Rank	COG/MPO	Program Category	Program	Federal Program	FY 2021 Planned	FY 2022 Planned	FY 2023 Planned	FY 2024 Planned	FY 2025 Planned	FY 2026 Planned	FY 2027 Planned	STIP Cost (2021-2027)
Bishopville Bypass / (SAFETEA-LU Earmark (\$3,600,000))	2013-1	Santee Lynches	System Upgrade - Rural	Santee Lynches	STBGP	\$2,500 PE	\$1,400 RW		\$7,167 CON (ACC)	\$7,167 CON (ACC)	\$7,167 CON (ACC)		\$25,401
(Matching Agency - Lee CTC)			Other Allocated Funds	Appropriation	HPP		\$500 RW		\$1,100 CON				\$1,600
			System Upgrade - Rural	Santee Lynches	AC				\$14,334 CON				
*Lee County Pavements /		Santee Lynches	Pavements	FASecondaries	SFP	\$1,798 CON	\$2,517 CON	\$2,517 CON	\$2,517 CON	\$2,517 CON	\$2,517 CON	\$2,517 CON	\$16,900
		Lynches	Pavements	Non-FA Secondaries	MTN	\$637 CON	\$637 CON	\$637 CON	\$637 CON	\$637 CON	\$637 CON	\$637 CON	\$4,459
			Pavements	Non-FA Secondaries	SFP	\$451 CON	\$451 CON	\$451 CON	\$451 CON	\$451 CON	\$451 CON	\$451 CON	\$3,157
			Pavements	Non-NHS Primary	SFP	\$2,277 CON	\$2,927 CON	\$3,903 CON	\$3,903 CON	\$3,903 CON	\$3,903 CON	\$3,903 CON	\$24,719
S-228 over Black River / S-228 Bridge Replacement over Black River	2017-85	SUATS	Bridges	Off-System	STBGP		\$50 RW		\$2,250 CON				\$2,300

*Denotes Lump Sum project. See Lump Sum Summary for project breakdown.



Dollar amounts are reported in 1000's.

Page 1 of 1 11/10/2020 6:17 PM

Lee

Highway

Project	Rank	COG/MPO	Program Category	Program	Federal Program	FY 2021 Planned	FY 2022 Planned	FY 2023 Planned	FY 2024 Planned	FY 2025 Planned	FY 2026 Planned	FY 2027 Planned	STIP Cost (2021-2027)	Remaining Cost (2028+)
*+I-20/I-26/I-126 - Corridor Improvements / Corridor Improvements on Carolina Cross Roads		COATS	System Upgrade - Interstate	Widening/New Construction	NHP	\$75,000 RW (ACC) \$89,600 CON (ACC)	\$68,000 RW (ACC) \$76,600 CON (ACC)	\$37,700 RW (ACC) \$200,600 CON (ACC)	\$236,400 CON (ACC)	\$152,000 CON (ACC)	\$90,000 CON (ACC)	\$90,000 CON (ACC)	\$1,115,900	\$270,000
+I-26 Corridor Improvement from Exit 125 to Exit 139 / I-26 Corridor Improvement from Exit	2018-1	Central Midlands,Low	System Upgrade - Interstate	Widening/New Construction	AC	\$36,000 PE								
125 Old Sandy Run Road to Exit 139 Burke Road		er Savannah COATS	System Upgrade - Interstate	Widening/New Construction	NHP	\$9,000 PE	\$9,000 PE (ACC)	\$9,000 PE (ACC) \$5,000 RW	\$9,000 PE (ACC) \$5,000 RW	\$9,000 PE (ACC)			\$55,000	
-26 over SC 302 / Bridge Replacement	2016-18	COATS	Bridges	Interstate/NHS	NHP	\$16,674 CON (ACC)	\$16,674 CON (ACC)	\$16,674 CON (ACC)					\$50,022	
-26 over Southern Railway and I-26 over US 1 / Bridge Replacement	2016-11,2016-16	COATS	Bridges	Interstate/NHS	AC	\$128,952 CON								
bridge keplacement			Bridges	Interstate/NHS	NHP	\$10,000 CON	\$42,984 CON (ACC)	\$42,984 CON (ACC)	\$42,984 CON (ACC)				\$138,952	
near US 176 (Exit 101) / (Design/Build)	2007-21,2013- 35,2013-58,2013-	Central Midlands	Pavements	Interstates	NHP	\$50,000 CON (ACC)							\$50,000	
Widening of I-26 from MM 85 (Little Mountain, Exit 85 - SC 202) to MM 101 (Irmo, Exit 101 - US 176)	65	COATS	System Upgrade - Interstate	Widening/New Construction	NHP	\$115,868 CON (ACC)							\$115,868	
Interchange Improvement - I-26 at US 21 (Exit 119) /	2014-2	COATS	System Upgrade - Rural	Central Midlands	STBGP	\$4,000 RW							\$4,000	
			System Upgrade - Urban	COATS	STBGP	\$1,700 RW							\$1,700	
Intersection Improvement US 21 (Charleston Hwy)/S-1258 (Old Wire Rd) / Safety Improvement at US 21 (Charleston Hwy)/S-1258 (Old Wire Rd)		COATS	Safety	Safety Improvements	HSP	\$100 RW	\$2,000 CON						\$2,100	
Intersection Improvements - S-408 (Old Cherokee) and S-204 (St Peters Rd) /	2016-22	COATS	Local	Local	LOC	\$1,259 CON							\$1,259	
Cherokee) and 3-204 (St Peters Kd) /			Safety	Safety Improvements	HSP	\$900 CON							\$900	
Intersection Improvements - S-485 (Old Cherokee) and S-408 (Pilgrim Church Rd) /	2016-18	COATS	C Program	C Program	стс	\$705 CON							\$705	
			Safety	Safety Improvements	HSP	\$1,915 CON							\$1,915	
*Lexington County Pavements /		Central Midlands	Pavements	FASecondaries	SFP	\$4,274 CON	\$5,984 CON	\$5,984 CON	\$5,984 CON	\$5,984 CON	\$5,984 CON	\$5,984 CON	\$40,178	
		COATS	Pavements	Non-FA Secondaries	MTN	\$1,800 CON	\$1,800 CON	\$1,800 CON	\$1,800 CON	\$1,800 CON	\$1,800 CON	\$1,800 CON	\$12,600	
			Pavements	Non-FA Secondaries	SFP	\$1,275 CON	\$1,275 CON	\$1,275 CON	\$1,275 CON	\$1,275 CON	\$1,275 CON	\$1,275 CON	\$8,925	
			Pavements	Non-NHS Primary	SFP	\$4,051 CON	\$5,209 CON	\$6,945 CON	\$6,945 CON	\$6,945 CON	\$6,945 CON	\$6,945 CON	\$43,985	
S-48 (Columbia Avenue) / Widening	2013-16	COATS	System Upgrade - Urban	COATS	STBGP	\$5,000 RW	\$5,000 RW \$8,175 CON	\$8,175 CON (ACC)	\$8,175 CON (ACC)	\$8,175 CON (ACC)			\$42,700	
			System Upgrade - Urban	COATS	AC		\$24,525 CON							
(Ermine Rd) to S-741 (Alexandrea St) /	2016-5	COATS	Safety	Safety Improvements	HSP	\$396 RW \$3,500 CON							\$3,896	
US 1 (SC 23 (Leesville) to S-24) Phase II & III / Phase II - S-31 to S-955 Phase III - S-955 to SC 23	2013-4,2013-5	Central Midlands	System Upgrade - Rural	Central Midlands	STBGP	\$3,500 CON (ACC)							\$3,500	

Pending Changes

Submitted Changes
Approved Changes

Dollar amounts are reported in 1000's.

Page 1 of 2 11/10/2020 6:17 PM

Lexington

Highway

Project	Rank	COG/MPO	Program Category	Program	Federal Program	FY 2021 Planned	FY 2022 Planned	FY 2023 Planned	FY 2024 Planned	FY 2025 Planned	FY 2026 Planned	FY 2027 Planned	STIP Cost (2021-2027)	Remaining Cost (2028+)
US 21 over Congaree Creek /	2014-23	COATS	Bridges	Interstate/NHS	NHP	\$50 RW	\$6,750 CON						\$6,800	
US 378 over Twelve Mile Creek / Bridge Replacement	2016-8	COATS	Bridges	Interstate/NHS	NHP	\$11,785 CON							\$11,785	
*Denotes Lump Sum project. See Lump Sum Summary for project br	eakdown.													

+Denotes project with multiple counties.

Pending Changes Submitted Changes Approved Changes

Dollar amounts are reported in 1000's.

Page 2 of 2 11/10/2020 6:17 PM

Lexington

Highway

.													
Project	Rank	COG/MPO	Program Category	Program	Federal Program	FY 2021 Planned	FY 2022 Planned	FY 2023 Planned	FY 2024 Planned	FY 2025 Planned	FY 2026 Planned	FY 2027 Planned	STIP Cost (2021-2027)
*McCormick County Pavements /		Upper Savannah	Pavements	FASecondaries	SFP	\$948 CON	\$1,327 CON	\$1,327 CON	\$1,327 CON	\$1,327 CON	\$1,327 CON	\$1,327 CON	\$8,910
			Pavements	Non-FA Secondaries	MTN	\$1,055 CON	\$7,385						
			Pavements	Non-FA Secondaries	SFP	\$747 CON	\$5,229						
			Pavements	Non-NHS Primary	SFP	\$1,937 CON	\$2,490 CON	\$3,320 CON	\$21,027				

*Denotes Lump Sum project. See Lump Sum Summary for project breakdown.



Dollar amounts are reported in 1000's.

Page 1 of 1 11/10/2020 6:17 PM

McCormick

Highway

COG/MPO FY 2026 Project Rank Program Program Federal FY 2021 FY 2022 FY 2023 FY 2024 FY 2025 FY 2027 STIP Cost Category Program Planned Planned Planned Planned Planned Planned Planned (2021-2027) *Marion County Pavements / Pee Dee Pavements FASecondaries SFP \$638 CON \$894 CON \$894 CON \$894 CON \$894 CON \$894 CON \$894 CON \$6,002 \$4,564 Non-FA MTN \$652 CON Pavements Secondaries Pavements Non-FA SFP \$462 CON \$3,234 Secondaries Pavements Non-NHS SFP \$1,461 CON \$1,878 CON \$2,504 CON \$2,504 CON \$2,504 CON \$2,504 CON \$2,504 CON \$15,859 Primary S-41 (Senator Gasque Rd.) over Maiden Down 2017-116 Pee Dee Bridges FA Non-NHS STBGP \$100 RW \$1,812 CON \$1,912 Swamp / S-41 (Senator Gasque Rd.) over Maiden Down Swamp

*Denotes Lump Sum project. See Lump Sum Summary for project breakdown.

Pending Changes Submitted Changes Approved Changes

Dollar amounts are reported in 1000's.


Page 1 of 1 11/10/2020 6:17 PM

Marion

Highway

Project	Rank	COG/MPO	Program Category	Program	Federal Program	FY 2021 Planned	FY 2022 Planned	FY 2023 Planned	FY 2024 Planned	FY 2025 Planned	FY 2026 Planned	FY 2027 Planned	STIP Cost (2021-2027)
*Marlboro County Pavements /		Pee Dee	Pavements	FASecondaries	SFP	\$1,404 CON	\$1,966 CON	\$13,200					
			Pavements	Non-FA Secondaries	MTN	\$650 CON	\$4,550						
			Pavements	Non-FA Secondaries	SFP	\$460 CON	\$3,220						
			Pavements	Non-NHS Primary	SFP	\$2,442 CON	\$3,139 CON	\$4,186 CON	\$26,511				

*Denotes Lump Sum project. See Lump Sum Summary for project breakdown.



Dollar amounts are reported in 1000's.

Page 1 of 1 11/10/2020 6:17 PM

Marlboro

Highway

Project	Rank	COG/MPO	Program Category	Program	Federal Program	FY 2021 Planned	FY 2022 Planned	FY 2023 Planned	FY 2024 Planned	FY 2025 Planned	FY 2026 Planned	FY 2027 Planned	STIP Cost (2021-2027)
*I-26 (near MM 74 to MM 85) (EB/WB) / Rehab existing EB & WB lanes of I-26 from near MM 74 to near MM 85. Project will include replacement or jacking of 7 bridges within the corridor. -S-38 (Jolly St)over I-26 - S50,000 ROW (Bridge Jacking) -S-99 (Old Jolly St)over I-26 - S50,000 ROW (Bridge Jacking) -SC 773 over I-26 - S50,000 ROW (Bridge Jacking) -S-82 (Bachman Chapel Road) over I-26 - S200,000 ROW (Bridge Replacement)	2015-13	Central Midlands	Pavements	Interstates	NHP	\$100,000 CON							\$100,000
+I-26 widening from near SC 202 (Exit 85) to near US 176 (Exit 101) / (Design/Build)	2007-21,2013- 35,2013-58,2013-	Central Midlands	Pavements	Interstates	NHP	\$50,000 CON (ACC)							\$50,000
Widening of I-26 from MM 85 (Little Mountain, Exit 85 - SC 202) to MM 101 (Irmo, Exit 101 - US 176)	65	COATS	System Upgrade - Interstate	Widening/New Construction	NHP	\$115,868 CON (ACC)							\$115,868
Indian Creek Twin Bridges over I-26 / As part of the I-26 MM 60 to MM 75 the S-36-32 (Indian Creek) bridge will need to be jacked	2013-32	Central Midlands	Pavements	Interstates	NHP	\$25 RW \$900 CON							\$925
Intersection improvement SC 34/SC 39 / Safety improvement at SC 34/SC 39		Central Midlands	Safety	Safety Improvements	HSP	\$100 RW	\$2,000 CON						\$2,100
*Newberry County Pavements /		Central Midlands	Pavements	FASecondaries	SFP	\$2,076 CON	\$2,907 CON	\$2,907 CON	\$2,907 CON	\$2,907 CON	\$2,907 CON	\$2,907 CON	\$19,518
			Pavements	Non-FA Secondaries	MTN	\$988 CON	\$988 CON	\$988 CON	\$988 CON	\$988 CON	\$988 CON	\$988 CON	\$6,916
			Pavements	Non-FA Secondaries	SFP	\$700 CON	\$700 CON	\$700 CON	\$700 CON	\$700 CON	\$700 CON	\$700 CON	\$4,900
			Pavements	Non-NHS Primary	SFP	\$3,629 CON	\$4,665 CON	\$6,220 CON	\$39,394				
S-36-32 (Jalapa Road) Bridge Jacking / As part of the I-26 MM 60 to MM 75 the S-36-32 (Jalapa Road) bridge will need to be jacked	2013-32	Central Midlands	Pavements	Interstates	NHP	\$25 RW \$900 CON							\$925
S-36-44 (Mt. Bethel Garmany Road) Bridge Jacking / As part of the I-26 MM 60 to MM 75 the S-36-44 (Mt. Bethel Garmany Road) bridge will need to be jacked	2013-32	Central Midlands	Pavements	Interstates	NHP	\$1,000 CON							\$1,000
S-36-81 (Old Whitmire Highway) Bridge Jacking / As part of the I-26 MM 60 to 75 Rehabilitation Project the S-36-81 (Old Whitmire Highway) bridge will need to be jacked.	2013-32	Central Midlands	Pavements	Interstates	NHP	\$1,000 CON							\$1,000
S-90 over CSX & Southern RR / Bridge Replacement	2010-14	Central Midlands	Bridges	FA Non-NHS	STBGP	\$2,520 CON							\$2,520
SC 121 Bridge Jacking / As part of the I-26 MM 60 to MM 75 Rehabilitation the SC 121 bridge will need to be jacked	2013-32	Central Midlands	Pavements	Interstates	NHP	\$25 RW \$1,000 CON							\$1,025
SC 34 over Norfolk Southern Railroad / Bridge Replacement	2014-328	Central Midlands	Bridges	FA Non-NHS	STBGP	\$7,616 CON							\$7,616



Dollar amounts are reported in 1000's.

Page 1 of 2 11/10/2020 6:17 PM

Newberry

Highway

Proje	ect	Rank	COG/MPO	Program Category	Program	Federal Program	FY 2021 Planned	FY 2022 Planned	FY 2023 Planned	FY 2024 Planned	FY 2025 Planned	FY 2026 Planned	FY 2027 Planned	STIP Cost (2021-2027)
SC 72 Bridge over CSX Rai Replacement	Iroad / Bridge 20:		Central Midlands	Bridges	Interstate/NHS	NHP	\$1,000 RW	\$11,529 CON						\$12,529

*Denotes Lump Sum project. See Lump Sum Summary for project breakdown.

+Denotes project with multiple counties.

Pending Changes Submitted Changes Approved Changes

Dollar amounts are reported in 1000's.

Page 2 of 2 11/10/2020 6:17 PM

Newberry

Highway

Project	Rank	COG/MPO	Program Category	Program	Federal Program	FY 2021 Planned	FY 2022 Planned	FY 2023 Planned	FY 2024 Planned	FY 2025 Planned	FY 2026 Planned	FY 2027 Planned	STIP Cost (2021-2027)
+I-85 Corridor Improvements from GA State Line to Exit 19 / I-85 Corridor Improvements from GA State Line to Exit 19	2018-4	Appalachian ANATS	System Upgrade - Interstate	Widening/New Construction	NHP		\$1,000 PL						\$1,000
Intersection Improvements - S-37 (JP Stevens Rd) @ W Cherry & S-65 (JP Stevens Rd) @ Martin Creek Rd /	2016-9	Appalachian	System Upgrade - Rural	Appalachian	STBGP		\$250 RW	\$1,000 CON					\$1,250
Intersection Improvements - SC 24 @ SC 182 (Oakway Rd)/S-116 (Oak Creek Rd) /	2016-6	Appalachian	System Upgrade - Rural	Appalachian	STBGP	\$350 RW	\$1,800 CON						\$2,150
Intersection Improvements - SC 59 @ SC 182/SC 243 /	2016-8	Appalachian	System Upgrade - Rural	Appalachian	STBGP	\$1,000 RW	\$2,500 CON						\$3,500
*Oconee County Pavements /		Appalachian	Pavements	FASecondaries	SFP	\$1,964 CON	\$2,749 CON	\$18,458					
			Pavements	Non-FA Secondaries	MTN	\$930 CON	\$6,510						
			Pavements	Non-FA Secondaries	SFP	\$659 CON	\$4,613						
			Pavements	Non-NHS Primary	SFP	\$3,905 CON	\$5,020 CON	\$6,694 CON	\$42,395				
S-129 Bridge Replacement over Oconee Creek / S-129 Bridge Replacement over Oconee Creek in Oconee County. Closed and Load Restricted Bridges - Year 3. Off System. Structure No. 377001290100.	2017-177	Appalachian	Bridges	Off-System	STBGP			\$20 RW		\$2,403 CON			\$2,423
S-200 Bridge Replacement over Stamp Creek / S-200 bridge replacement over Stamp Creek in Oconee county. Closed and Load Restricted Bridge Replacement for Year 3. Off-system. Structure No. 377002000200.	2017-185	Appalachian	Bridges	Off-System	STBGP			\$100 RW		\$2,253 CON			\$2,353
S-99 Bridge Replacement over Mud Creek / Replace S-99 bridge over Mud Creek in Oconee County. Closed and Load Restricted Bridge Replacements for Year 3 Off-System Bridges. Structure No. 3770009900100.	2013-12	Appalachian	Bridges	Off-System	STBGP		\$300 RW		\$1,603 CON				\$1,903
*Denotes Lump Sum project. See Lump Sum Summary for project br	eakdown.												

+Denotes project with multiple counties.

Pending Changes Submitted Changes Approved Changes

Dollar amounts are reported in 1000's.

Page 1 of 1 11/10/2020 6:17 PM

Oconee

Highway

Project	Rank	COG/MPO	Program Category	Program	Federal Program	FY 2021 Planned	FY 2022 Planned	FY 2023 Planned	FY 2024 Planned	FY 2025 Planned	FY 2026 Planned	FY 2027 Planned	STIP Cost (2021-2027)
Operational/Shoulder Improvement - SC 4 (Stonewall Jackson Blvd) / US 601 (John C Calhoun Dr/Old Edisto Dr) to S-824 (Airport Rd)		Lower Savannah	System Upgrade - Rural	Lower Savannah	STBGP	\$170 RW		\$1,000 CON					\$1,170
Operational/Shoulder Improvement - US 21/US 178 BP (Chestnut St) / (SC 33 (Russell St) to US		Lower Savannah	Other Allocated Funds	Earmark	STBGP	\$8,250 CON							\$8,250
21 Bus/US 601 (Magnolia St)) (City of Orangeburg)			System Upgrade - Rural	Lower Savannah	STBGP	\$1,000 CON							\$1,000
Orangeburg - I-26 Rest Areas at MM150 / Orangeburg - I-26 Rest Areas at MM150		Upper Savannah	Local	Local	STF	\$250 RW							\$250
orangeodig - 120 Kest Areas at Mini 150		Savannan	System Upgrade - Interstate	Widening/New Construction	NHP		\$8,750 CON						\$8,750
*Orangeburg County Pavements /		Lower Savannah	Pavements	FASecondaries	SFP	\$2,287 CON	\$3,201 CON	\$21,493					
		Savannan	Pavements	Non-FA Secondaries	MTN	\$2,055 CON	\$14,385						
			Pavements	Non-FA Secondaries	SFP	\$1,456 CON	\$10,192						
			Pavements	Non-NHS Primary	SFP	\$7,147 CON	\$9,189 CON	\$12,252 CON	\$12,252 CON	\$12,252 CON	\$12,252 CON	\$12,252 CON	\$77,596
S-397 (Catalina Blvd.) over Bull Swamp / Bridge Replacement S-397 (Catalina Blvd.) over Bull Swamp	2017-188	Lower Savannah	Bridges	Off-System	STBGP		\$25 RW		\$1,800 CON				\$1,825
US 21/178 Bypass (Joe S. Jeffords Highway) Corridor Improvement / US 21.178 Bypass Corridor Improvement from US 301 (Five Chop Rd.) to US 178 (Charleston Hwy.)	2019-1	Lower Savannah	System Upgrade - Rural	Lower Savannah	STBGP	\$1,200 PE	\$500 RW		\$8,735 CON				\$10,435
US 301 NB over Snake Swamp / Bridge Replacement	2016-6	Lower Savannah	Bridges	Interstate/NHS	NHP	\$100 RW	\$8,755 CON						\$8,855
US 301 over North Edisto River & Swamp / Bridge Replacement to include intersection improvements at US 301 & SC 33	2016-1	Lower Savannah	Bridges	Interstate/NHS	NHP	\$21,697 CON							\$21,697
US 78 (US 21 (Freedom Rd) to L-1632 (Sub Rd)) / (Shoulder Improvements)	2014-2	Lower Savannah	System Upgrade - Rural	Lower Savannah	STBGP	\$1,300 CON							\$1,300

*Denotes Lump Sum project. See Lump Sum Summary for project breakdown.

Pending Changes Submitted Changes Approved Changes

Dollar amounts are reported in 1000's.

Page 1 of 1 11/10/2020 6:17 PM

Orangeburg

Highway

Project	Rank	COG/MPO	Program Category	Program	Federal Program	FY 2021 Planned	FY 2022 Planned	FY 2023 Planned	FY 2024 Planned	FY 2025 Planned	FY 2026 Planned	FY 2027 Planned	STIP Cost (2021-2027)
City of Easley Doodle Trail Extension / Shared use path	2016-6	GPATS	System Upgrade - Urban	GPATS	STBGP		\$150 PL						\$150
Clemson University Biking & Walking Trail - Segment 2 / Second 1 mile bike/ped trail		GPATS	Local	Local	LOC		\$30 RW	\$220 CON					\$250
segment 2/ second 1 mile bike/ped than segment beginning at the intersection of Perimeter Rd and Old Stadium Rd and ending at West Queen St in Pickens County			Other Allocated Funds	Appalachian Development	APD		\$30 RW	\$220 CON					\$250
Clemson-Central Green Crescent Connector / Shared use path	2016-2	GPATS	System Upgrade - Urban	GPATS	STBGP		\$150 PL						\$150
Intersection Improvement SC 135 (Dacusville Hwy)/S-95 (Jameson Rd) / Safety improvements at SC 135 (Dacusville Hwy)/S-95 (Jameson Rd)	2019-11	GPATS	Safety	Safety Improvements	HSP	\$100 RW	\$2,000 CON						\$2,100
Intersection Improvements - SC 183 at Jameson Road /	2013-3	GPATS	System Upgrade - Urban	GPATS	STBGP			\$2,000 CON					\$2,000
Intersection Improvements - US 178 (Moorefield Mem Hwy) @ SC 135 (Anderson Hwy) /	2016-7	Appalachian	System Upgrade - Rural	Appalachian	STBGP	\$2,000 RW	\$2,500 CON						\$4,500
*Pickens County Pavements /		Appalachian GPATS	Pavements	FASecondaries	SFP	\$2,121 CON	\$2,969 CON	\$19,935					
		GFAIS	Pavements	Non-FA Secondaries	MTN	\$583 CON	\$4,081						
			Pavements	Non-FA Secondaries	SFP	\$413 CON	\$2,891						
			Pavements	Non-NHS Primary	SFP	\$4,100 CON	\$5,272 CON	\$7,029 CON	\$44,517				
Resurfacing - US 178 (GPATS Boundary to Anderson County Line) / Safety Section/Maintenance Resurfacing	2016-2	Appalachian	System Upgrade - Rural	Appalachian	STBGP		\$4,000 CON						\$4,000
S-140 over Shoal Creek Bridge Replacement / S- 140 (Hunts Bridge Road) over Shoal Creek Bridge Replacement	2015-3	GPATS	Bridges	Off-System	STBGP	\$1,503 CON							\$1,503
S-250 over Doddies Creek Bridge Replacement / S-250 (Hester Store Road) over Doddies Creek bridge replacement	2017-146	GPATS	Bridges	Off-System	STBGP	\$1,423 CON							\$1,423
SC 133 Bridge Replacement over Crowe Creek / SC 133 (Crowe Creek Road) over Crowe Creek on system closed and load restricted bridge replacement project.		Appalachian	Bridges	FA Non-NHS	STBGP		\$25 RW			\$6,400 CON			\$6,425
Traffic Signal Retiming Corridor - SC 93 (Clemson) /		GPATS	System Upgrade - Urban	GPATS	STBGP	\$50 CON							\$50

*Denotes Lump Sum project. See Lump Sum Summary for project breakdown.



Dollar amounts are reported in 1000's.

Page 1 of 1 11/10/2020 6:17 PM

Pickens

Highway

Project	Rank	COG/MPO	Program Category	Program	Federal Program	FY 2021 Planned	FY 2022 Planned	FY 2023 Planned	FY 2024 Planned	FY 2025 Planned	FY 2026 Planned	FY 2027 Planned	STIP Cost (2021-2027)	Remaining Cost (2028+)
Assembly Street Phase II (Pendleton Street to	2013-4	COATS	Local	стс	стс		\$9 CON						\$9	
Lady Street) / Safety - Streetscape (\$2.4 million of federal funding will be matched with \$600,000 of Richland County CTC funds. This project includes \$9,000 of additional Richland County CTC funds as well)			System Upgrade - Urban	COATS	NHP		\$3,000 CON						\$3,000	
I-126 Bridge Replacement over SCL Railroad / Bridge Replacement	2016-19	COATS	Bridges	Interstate/NHS	NHP		\$2,000 RW	\$33,929 CON					\$35,929	
*+I-20/I-26/I-126 - Corridor Improvements / Corridor Improvements on Carolina Cross Roads		COATS	System Upgrade - Interstate	Widening/New Construction	NHP	\$75,000 RW (ACC) \$89,600 CON (ACC)	\$68,000 RW (ACC) \$76,600 CON (ACC)	(ACC) \$200,600 CON	\$236,400 CON (ACC)	\$152,000 CON (ACC)	\$90,000 CON (ACC)	\$90,000 CON (ACC)	\$1,115,900	\$270,000
+l-26 widening from near SC 202 (Exit 85) to near US 176 (Exit 101) / (Design/Build)	2007-21,2013- 35,2013-58,2013-	Central Midlands	Pavements	Interstates	NHP	\$50,000 CON (ACC)							\$50,000	
Widening of I-26 from MM 85 (Little Mountain, Exit 85 - SC 202) to MM 101 (Irmo, Exit 101 - US 176)	65	COATS	System Upgrade - Interstate	Widening/New Construction	NHP	\$115,868 CON (ACC)							\$115,868	
I-77 (near MM 22 to near MM 27) (NB) /	2013-54,2015-53	COATS	Pavements	Interstates	NHP	\$9,100 CON							\$9,100	
Intersection Improvement SC 16/S-228 / Safety improvements at SC 16/S-228		COATS	Safety	Safety Improvements	HSP	\$200 CON							\$200	
Intersection Improvements - SC 262 (Leesburg Road) at Patricia Drive /	2013-10	COATS	System Upgrade - Urban	COATS	AC	\$1,400 CON								
			System Upgrade - Urban	COATS	STBGP	\$700 CON	\$700 CON (ACC)	\$700 CON (ACC)					\$2,100	
*Leesburg Road (SC 262) /	2013-6	COATS	Local	Richland Sales Tax	LOC	\$4,000 CON							\$4,000	
			System Upgrade - Urban	COATS	AC	\$28,164 CON								
			System Upgrade - Urban	COATS	STBGP	\$14,082 CON	\$14,082 CON (ACC)	\$14,082 CON (ACC)					\$42,246	
Lorick Road S-1436 Bridge over North Branch / Bridge Replacement of Lorick Road Bridge S- 1436 over North Branch	2017-15	COATS	Bridges	FA Non-NHS	STBGP		\$50 RW		\$4,000 CON				\$4,050	
*Richland County Pavements /		Central Midlands	Pavements	FASecondaries	SFP	\$4,433 CON	\$6,207 CON	\$6,207 CON	\$6,207 CON	\$6,207 CON	\$6,207 CON	\$6,207 CON	\$41,675	
		COATS	Pavements	Non-FA Secondaries	MTN	\$1,929 CON	\$1,929 CON	\$1,929 CON	\$1,929 CON	\$1,929 CON	\$1,929 CON	\$1,929 CON	\$13,503	
			Pavements	Non-FA Secondaries	SFP	\$1,366 CON	\$1,366 CON	\$1,366 CON	\$1,366 CON	\$1,366 CON	\$1,366 CON	\$1,366 CON	\$9,562	
			Pavements	Non-NHS Primary	SFP	\$4,077 CON	\$5,241 CON	\$6,989 CON	\$6,989 CON	\$6,989 CON	\$6,989 CON	\$6,989 CON	\$44,263	
S-10 (Harden St) - Bike/Ped Safety Project/RSA / S-10 (MP 0 - 0.44) - Bike/Ped Safety User Project/RSA		COATS	Safety	Safety Improvements	HSP	\$50 RW	\$750 CON						\$800	
S-1388 (Frick Road) Bridge Replacement over Horse Creek / S-1388 (Frick Road) Bridge Replacement over Horse Creek in Richland County	2017-172	COATS	Bridges	Off-System	STBGP	\$1,195 CON							\$1,195	



Dollar amounts are reported in 1000's.

Page 1 of 2 11/10/2020 6:17 PM

Richland

Highway

Project	Rank	COG/MPO	Program Category	Program	Federal Program	FY 2021 Planned	FY 2022 Planned	FY 2023 Planned	FY 2024 Planned	FY 2025 Planned	FY 2026 Planned	FY 2027 Planned	STIP Cost (2021-2027)	Remaining Cost (2028+)
S-2375 (Grand St) Bridge Replacement over Smith Branch / S-2375 (Grand St) over Smith Branch Bridge Replacement - Load Restricted - Year 3 - Off-system	2017-165	COATS	Bridges	Off-System	STBGP		\$50 RW		\$1,300 CON				\$1,350	
S-985 (Lake Shore Dr) Bridge Replacement over Unnamed Stream / S-985 (Lake Shore Dr) over Unnamed Stream Bridge Replacement - Load Restricted - Year 3 - Off-system	2017-42	COATS	Bridges	Off-System	STBGP		\$350 RW		\$1,350 CON				\$1,700	
SC 555 over SCL Railroad / Bridge Replacement	2012-8	COATS	Bridges	FA Non-NHS	STBGP	\$1,338 RW \$8,035 CON							\$9,373	
Section/Corridor Improvements - US 1 - S-1720 (Atrium Way) to S-2271 (Risdon Way) /	2016-7	COATS	Safety	Safety Improvements	HSP	\$50 RW \$1,000 CON							\$1,050	
Section/Corridor Improvements - US 176 - S-42 (St Andrews Rd) to S-834 (Atlantic Dr)/	2016-1	COATS	Safety	Safety Improvements	HSP	\$1,500 CON							\$1,500	
US 1 over S.C.L. Railroad / Bridge Replacement	2013-102	COATS	Bridges	Interstate/NHS	NHP	\$13,320 CON							\$13,320	
US 176 Bridge Replacement over SCL Railroad / Bridge Replacement	2016-35	COATS	Bridges	Interstate/NHS	NHP		\$500 RW	\$11,659 CON					\$12,159	
US 21 (Blossom Street) - Bike/Ped Safety Improvements/RSA / US 21 (MP 0 - 2.422) - Bike/Ped Safety Improvements/RSA		COATS	Safety	Safety Improvements	HSP	\$50 RW	\$1,500 CON						\$1,550	
US 21 over Southern & SCL RR (Blossom St Bridge) / Bridge Replacement	2016-5	COATS	Bridges	Interstate/NHS	NHP		\$7,500 RW	\$34,717 CON					\$42,217	
US 601 Bridge Replacement over Colonels Creek / Bridge Replacement	2016-24	Central Midlands	Bridges	Interstate/NHS	NHP	\$494 RW	\$8,576 CON						\$9,070	
US 76 over US 601 / Bridge Replacement	2016-4	Central Midlands	Bridges	Interstate/NHS	NHP	\$556 RW	\$9,648 CON						\$10,204	

*Denotes Lump Sum project. See Lump Sum Summary for project breakdown.

+Denotes project with multiple counties.

Pending Changes Submitted Changes Approved Changes

Dollar amounts are reported in 1000's.

Page 2 of 2 11/10/2020 6:17 PM

Richland

Highway

Project Rank COG/MPO Program Program Federal FY 2021 FY 2022 FY 2023 FY 2024 FY 2025 FY 2026 FY 2027 STIP Cost Category Program Planned Planned Planned Planned Planned Planned Planned (2021-2027) *Saluda County Pavements / Upper Pavements FA Secondaries SFP \$1,243 CON \$1,740 CON \$1,740 CON \$1,740 CON \$1,740 CON \$1,740 CON \$1,740 CON \$11,683 Savannah Non-FA MTN \$816 CON \$5,712 Pavements Secondaries Pavements Non-FA SFP \$578 CON \$4,046 Secondaries Pavements Non-NHS SFP \$2,512 CON \$3,229 CON \$4,306 CON \$4,306 CON \$4,306 CON \$4,306 CON \$4,306 CON \$27,271 Primary US 378 Bridge over Little Saluda River / Bridge 2016-47 Upper Bridges Interstate/NHS NHP \$25 RW \$5,702 CON \$5,727 Replacement Savannah

*Denotes Lump Sum project. See Lump Sum Summary for project breakdown.



Dollar amounts are reported in 1000's.

Page 1 of 1 11/10/2020 6:17 PM

Saluda

Highway

Project	Rank	COG/MPO	Program Category	Program	Federal Program	FY 2021 Planned	FY 2022 Planned	FY 2023 Planned	FY 2024 Planned	FY 2025 Planned	FY 2026 Planned	FY 2027 Planned	STIP Cost (2021-2027)	Remaining Cost (2028+)
City of Spartanburg Traffic Signal Systems - US 29/Pine St System Retiming / Traffic Signal system retiming		SPATS	System Upgrade - Urban	SPATS	STBGP		\$85 CON						\$85	
City of Spartanburg Traffic Signal Systems - N. Church St System Retiming / Traffic signal system retiming		SPATS	System Upgrade - Urban	SPATS	STBGP	\$120 CON							\$120	
City of Spartanburg Traffic Signal Systems - N. Pine St System Retiming / Traffic signal system retiming		SPATS	System Upgrade - Urban	SPATS	STBGP		\$85 CON						\$85	
City of Spartanburg Traffic Signal Systems - SC 290/SC 296 System Retiming / Traffic signal system retiming		SPATS	System Upgrade - Urban	SPATS	STBGP		\$55 CON						\$55	
City of Spartanburg Traffic Signal Systems - SC 9 at Mudcreek, SC 9 at SC 292 Retiming / Traffic Signal Retiming		SPATS	System Upgrade - Urban	SPATS	STBGP			\$70 CON					\$70	
City of Spartanburg Traffic Signal Systems - SC 9 Retiming (11 Intersections) / Traffic signal retiming		SPATS	System Upgrade - Urban	SPATS	STBGP			\$175 CON					\$175	
City of Spartanburg Traffic Signal Systems - Spartanburg CBD Retiming / Traffic signal retiming		SPATS	System Upgrade - Urban	SPATS	STBGP		\$85 CON						\$85	
City of Spartanburg Traffic Signal Systems - US 29 (City) Retiming / Traffic signal retiming		SPATS	System Upgrade - Urban	SPATS	STBGP			\$85 CON					\$85	
Clifton Glendale Rd (S-59) over Pacolet River / Bridge replacement	2017-15	Appalachian SPATS	Bridges	FA Non-NHS	STBGP		\$95 RW	\$6,529 CON					\$6,624	
Country Club Road Corridor Project /	2014-1	SPATS	System Upgrade - Urban	SPATS	STBGP	\$11,000 CON							\$11,000	
Hub City Connector - Bicycle Pedestrian		SPATS	Local	Local	LOC	\$272 CON							\$272	
Improvements, Part of Palmetto Trail - Mary Black Rail Trail / (Matching Agency - Palmetto Conservation Org/City of Spartanburg)			Other Allocated Funds	Appalachian Development	APD	\$272 CON							\$272	
			Other Allocated Funds	SAFETEA-LU	Earmark	\$791 CON							\$791	
I-26 from near US 176 (Exit 15) to near SC 296 (Exit 22) / I-26 Widening from US 176 to SC 296	2015-19	SPATS	System Upgrade - Interstate	Widening/New Construction	NHP	\$1,307 RW		\$10,000 CON	\$47,882 CON (ACC)	\$47,882 CON (ACC)	\$47,882 CON (ACC)		\$154,953	
(ACT 98)			System Upgrade - Interstate	Widening/New Construction	AC			\$143,647 CON						
I-85 - SC 290 I/C Improvements (Diverging Diamond Interchange, 2-Lane Exits)/	2013-5	SPATS	System Upgrade - Interstate	Widening/New Construction	AC	\$12,000 CON								
Interchange improvement			System Upgrade - Interstate	Widening/New Construction	NHP	\$5,000 CON	\$6,000 CON (ACC)	\$6,000 CON (ACC)					\$17,000	
+I-85 Safety Improvements MP 30-60 / I-85 Interstate Safety Improvements MP 30-60 Anderson, Greenville and Spartanburg	2018-6	GPATS, SPATS	Safety	Safety Improvements	HSP	\$3,000 CON							\$3,000	
+I-85 Safety Improvements MP 60 - 90 / I-85 Interstate Safety Improvements MP 60 - 90 Spartanburg & Cherokee Counties	2018-5	Appalachian SPATS	Safety	Safety Improvements	HSP	\$50 PE \$3,000 CON							\$3,050	
+I-85 Widening from near SC 153 (Exit 40) to near SC 85 (Exit 69) /	2007-5	GPATS,SPATS	System Upgrade - Interstate	Widening/New Construction	AC							\$714,500 CON		
			System Upgrade - Interstate	Widening/New Construction	NHP							\$10,000 CON	\$10,000	\$704,499

Pending Changes
Submitted Changes

Approved Changes

Dollar amounts are reported in 1000's.

Page 1 of 2 11/10/2020 6:17 PM

Spartanburg

County Projects Summary Report

Highway

Project	Rank	COG/MPO	Program Category	Program	Federal Program	FY 2021 Planned	FY 2022 Planned	FY 2023 Planned	FY 2024 Planned	FY 2025 Planned	FY 2026 Planned	FY 2027 Planned	STIP Cost (2021-2027)	Remaining Cost (2028+)
Intersection Improvement S-908 (Gap Creek Road)/L-745 (Gary Armstrong/Hampton Rd) / Safety improvements at S-908 (Gap Creek Road)/L-745 (Gary Armstrong/Hampton Rd)		GPATS	Safety	Safety Improvements	HSP		\$100 RW	\$2,000 CON					\$2,100	
Intersection Improvements - Blackstock Rd. and College Dr. / Intersection improvement	2016-8	SPATS	System Upgrade - Urban	SPATS	STBGP			\$30 PL	\$470 PE		\$600 RW	\$3,000 CON	\$4,100	
Intersection Improvements - SC 101 and Rogers Bridge Rd / Intersection improvement	2016-10	SPATS	System Upgrade - Urban	SPATS	STBGP			\$20 PL	\$330 PE		\$100 RW		\$450	\$675
Intersection Improvements - SC 129 and Holly Springs Rd /	2016-4	SPATS	System Upgrade - Urban	SPATS	STBGP	\$1,150 CON							\$1,150	
Intersection Improvements -SC 215 (Blackstock Rd.) and SC 296 (Reidville Rd.) / Intersection improvement	2016-7	SPATS	System Upgrade - Urban	SPATS	STBGP	\$30 PL	\$300 PE		\$200 RW	\$1,200 CON			\$1,730	
Intersection Improvements - SC 296 (Reidville Rd.) and Anderson Mill Rd / Intersection improvement	2016-11	SPATS	System Upgrade - Urban	SPATS	STBGP	\$30 PL	\$320 PE	\$500 RW	\$1,350 CON				\$2,200	
Intersection Improvements - SC 358 and Pine Ridge Rd /	2016-3	SPATS	System Upgrade - Urban	SPATS	STBGP	\$3,050 CON							\$3,050	
Intersection Improvements - SC 85 and I- 585/Hearon Circle / Intersection Improvements - SC 85 and I-585/Hearon Circle	2016-5	SPATS	System Upgrade - Urban	SPATS	STBGP	\$40 PL	\$660 PE	\$1,000 RW	\$6,000 CON				\$7,700	
Intersection Improvements - SC 9 (Boiling Springs Rd) and 4th St./Shoally Creek Rd. /	2016-1	SPATS	System Upgrade - Urban	SPATS	STBGP	\$1,200 RW	\$2,700 CON						\$3,900	
Intersection Improvements - SC 9 (Boiling Springs Rd.) and Parris Bridge Rd / Intersection improvement	2016-9	SPATS	System Upgrade - Urban	SPATS	STBGP		\$30 PL	\$270 PE		\$250 RW		\$1,800 CON	\$2,350	
Intersection Improvements - US 176 (Main St) @ SC 357 (Depot St/Holly Springs Rd) /	2016-3	Appalachian	System Upgrade - Rural	Appalachian	STBGP	\$1,000 CON							\$1,000	
Intersection Improvements - US 29 and Gap Creek Rd / Intersection improvement	2016-6	SPATS	System Upgrade - Urban	SPATS	STBGP			\$30 PL	\$470 PE		\$700 RW	\$2,600 CON	\$3,800	
Intersection Improvements - US 29 and Pine Ridge Rd /	2016-2	SPATS	System Upgrade - Urban	SPATS	STBGP	\$1,150 CON							\$1,150	
Intersection improvements at SC 292/L-851 (Miller Farm Rd) / Safety Improvements at SC 292/L-851 (Miller Farm Road)		SPATS	Safety	Safety Improvements	HSP	\$150 RW	\$1,500 CON						\$1,650	
SC 85 NB over Lawson Fork Creek / Bridge Replacement	2016-36	SPATS	Bridges	Interstate/NHS	NHP	\$4,585 CON							\$4,585	
*Spartanburg County Pavements /		Appalachian GPATS,SPATS	Pavements	FASecondaries	SFP	\$3,964 CON	\$5,550 CON	\$5,550 CON	\$5,550 CON	\$5,550 CON	\$5,550 CON	\$5,550 CON	\$37,264	
			Pavements	Non-FA Secondaries	MTN	\$1,161 CON	\$1,161 CON	\$1,161 CON	\$1,161 CON	\$1,161 CON	\$1,161 CON	\$1,161 CON	\$8,127	
			Pavements	Non-FA Secondaries	SFP	\$823 CON	\$823 CON	\$823 CON	\$823 CON	\$823 CON	\$823 CON	\$823 CON	\$5,761	
			Pavements	Non-NHS Primary	SFP	\$7,150 CON	\$9,192 CON	\$12,257 CON	\$12,257 CON	\$12,257 CON	\$12,257 CON	\$12,257 CON	\$77,627	
Wadsworth Trail Phase 5 / Ten foot wide shared use path	2020-1	SPATS	System Upgrade - Urban	SPATS	STBGP	\$100 PE \$150 RW \$750 CON							\$1,000	

*Denotes Lump Sum project. See Lump Sum Summary for project breakdown.

+Denotes project with multiple counties.



Dollar amounts are reported in 1000's.

Page 2 of 2 11/10/2020 6:17 PM

Spartanburg

STIP 2021-2027

Highway

Project Rank COG/MPO Program Program Federal FY 2021 FY 2022 FY 2023 FY 2024 FY 2025 FY 2027 STIP Cost FY 2026 Category Program Planned Planned Planned Planned Planned Planned Planned (2021-2027) Manning Avenue Revitalization Plan Project / SUATS Enhancement MPO ENH \$6,832 CON \$6,832 Manning Avenue Revitalization Plan Project *Construction funds reflect 80% federal and 20% local match by Sumter County N. Main Street Revitalization Plan Project / N. SUATS MPO ENH \$6,832 CON \$6,832 Enhancement Main Street Revitalization Plan Project *Construction funds reflect 80% federal and 20% local match by Sumter County \$1,650 CON S-114 over Turkey Creek / Bridge Replacement 2013-3 SUATS Bridges Off-System STBGP \$50 RW \$1,700 of S-43-114 over Turkey Creek in Sumter County S-152 (Manning Ave.) over SCL RR & Street / S- 2017-23 \$15,850 CON SUATS Bridges FA Non-NHS STRGP \$300 RW \$16,150 152 (Manning Ave.) over SCL RR & Street S-55 over Shot Pouch Branch / Bridge 2013-4 SUATS Bridges FA Non-NHS STBGP \$240 RW \$3,400 CON \$3,640 Replacement at S-43-55 over Shot Pouch Branch in Sumter County SUATS Tax-Funded Multiple Sidewalks Projects / SUATS \$684 CON \$684 CON \$1,368 Sumter Sales LOC Local SUATS Tax-Funded Multiple Sidewalks Projects Tax *Sumter County Pavements / Santee Pavements FA Secondaries SFP \$2,594 CON \$3,632 CON \$3,632 CON \$3,632 CON \$3,632 CON \$3,632 CON \$3,632 CON \$24,386 Lynches SUATS Pavements Non-FA MTN \$1,237 CON \$8,659 Secondaries Pavements Non-FA SFP \$876 CON \$6,132 Secondaries \$5,021 CON Pavements Non-NHS SEP \$2,929 CON \$3,766 CON \$5,021 CON \$5,021 CON \$5,021 CON \$5,021 CON \$31,800 Primary US 76 Bypass over US 15 / Bridge Replacement 2016-31 SUATS Bridges Interstate/NHS NHP \$100 RW \$17,600 CON \$17,700 2016-30 \$17,100 CON \$17,150 US 76 Bypass over US 76 Business / Bridge SUATS Bridges Interstate/NHS NHP \$50 RW Replacement US 76 WB over Wateree River / Bridge 2016-34 Santee Bridges Interstate/NHS NHP \$200 RW \$31,000 CON \$31,200 Replacement Lynches

*Denotes Lump Sum project. See Lump Sum Summary for project breakdown.

Pending Changes Submitted Changes Approved Changes

Dollar amounts are reported in 1000's.

Page 1 of 1 11/10/2020 6:17 PM

Sumter

Highway

Project	Rank	COG/MPO	Program Category	Program	Federal Program	FY 2021 Planned	FY 2022 Planned	FY 2023 Planned	FY 2024 Planned	FY 2025 Planned	FY 2026 Planned	FY 2027 Planned	STIP Cost (2021-2027)
+Closed and Load Restricted Design Build Package 2021-1 (District 4) / S-58 Moffitt Creek Road over Little Rocky Creek Bridge Replacement S-300 Rambo Road over Little Rocky Branch S-214 over Little Creek Bridge Replacement S-97 Josh Log Road over Pagetts Creek S-97 over GoForth Creek Bridge Replacement S-265 over Manning Creek Bridge Replacement S-119 Bridge Replacement over Bear Creek		Appalachian, Catawba,Cent ral Midlands	Bridges	Off-System	STBGP	\$16,634 CON							\$16,634
Intersection Improvements - SC 215 Buffalo- West Springs Hwy @ US 176 /	2015-2	Catawba	System Upgrade - Rural	Catawba	STBGP	\$50 RW \$1,000 CON							\$1,050
SC 72 Bridge Replacement Over Tyger River / Bridge Replacement	2016-46	Catawba	Bridges	Interstate/NHS	NHP	\$300 RW				\$13,681 CON			\$13,981
*Union County Pavements /		Catawba	Pavements	FASecondaries	SFP	\$1,431 CON	\$2,003 CON	\$2,003 CON	\$2,003 CON	\$2,003 CON	\$2,003 CON	\$2,003 CON	\$13,449
			Pavements	Non-FA Secondaries	MTN	\$728 CON	\$728 CON	\$728 CON	\$728 CON	\$728 CON	\$728 CON	\$728 CON	\$5,096
			Pavements	Non-FA Secondaries	SFP	\$516 CON	\$516 CON	\$516 CON	\$516 CON	\$516 CON	\$516 CON	\$516 CON	\$3,612
			Pavements	Non-NHS Primary	SFP	\$2,487 CON	\$3,197 CON	\$4,263 CON	\$26,999				

benotes camp som project. See camp som sommary for project ore

+Denotes project with multiple counties.

Pending Changes Submitted Changes Approved Changes

Dollar amounts are reported in 1000's.

Page 1 of 1 11/10/2020 6:17 PM

Union

Highway

Project	Rank	COG/MPO	Program Category	Program	Federal Program	FY 2021 Planned	FY 2022 Planned	FY 2023 Planned	FY 2024 Planned	FY 2025 Planned	FY 2026 Planned	FY 2027 Planned	STIP Cost (2021-2027)
+Andrews Bypass / (Phase II) US 521 North of Andrews to SC 41	2013-1	Waccamaw	System Upgrade - Rural	Waccamaw	AC		\$24,000 CON						
			System Upgrade - Rural	Waccamaw	STBGP		\$12,000 CON	\$12,000 CON (ACC)	\$12,000 CON (ACC)				\$36,000
Main St. & MLK / Main St. & MLK		Waccamaw	System Upgrade - Rural	Waccamaw	STBGP	\$50 RW	\$500 CON						\$550
S-381 (Pine Tree Road) Bridge Replacement over Tributary to Soccee Swamp / Closed and Load Restricted Bridge Replacement - S-381 (Pine Tree Road) over Tributary to Soccee Swamp	2013-5	Waccamaw	Bridges	Off-System	STBGP	\$1,695 CON							\$1,695
*Williamsburg County Pavements /		Waccamaw	Pavements	FASecondaries	SFP	\$2,223 CON	\$3,112 CON	\$3,112 CON	\$3,112 CON	\$3,112 CON	\$3,112 CON	\$3,112 CON	\$20,895
			Pavements	Non-FA Secondaries	MTN	\$1,237 CON	\$1,237 CON	\$1,237 CON	\$1,237 CON	\$1,237 CON	\$1,237 CON	\$1,237 CON	\$8,659
			Pavements	Non-FA Secondaries	SFP	\$876 CON	\$876 CON	\$876 CON	\$876 CON	\$876 CON	\$876 CON	\$876 CON	\$6,132
			Pavements	Non-NHS Primary	SFP	\$2,896 CON	\$3,723 CON	\$4,964 CON	\$4,964 CON	\$4,964 CON	\$4,964 CON	\$4,964 CON	\$31,439

+Denotes project with multiple counties.



Dollar amounts are reported in 1000's.

Page 1 of 1 11/10/2020 6:17 PM

Williamsburg

Highway

Project	Rank	COG/MPO	Program Category	Program	Federal Program	FY 2021 Planned	FY 2022 Planned	FY 2023 Planned	FY 2024 Planned	FY 2025 Planned	FY 2026 Planned	FY 2027 Planned	STIP Cost (2021-2027)
Celanese/Cherry Rd/ I-77 Interchange (Exits 82 A,B,C) / (Reconfiguration)	2015-2	RFATS	System Upgrade - Urban	RFATS	STBGP	\$2,000 RW		\$12,000 CON					\$14,000
Downtown Traffic Management Project / Signal synchronization, Signage and bike/pedestrian component. (City of Rock Hill) (CMAQ Project) (FV 07/08/15 funds originally identified for the Sidetrack Extension project)		RFATS	CMAQ	Mandatory	CAQ	\$4,744 0							\$4,744
I-77 Panther's Interchange (MM81) / I-77 Panther's Interchange (MM81)		RFATS	Local	City of Rock Hill	LOC	\$1,000 CON							\$1,000
Funded Solely by Department of Commerce &			Local	Panthers, LLC	LOC	\$8,000 CON							\$8,000
INFR Grant			Local	State Commerce	LOC	\$21,500 CON							\$21,500
			Other Allocated Funds	INFRA	OAF	\$34,598 CON							\$34,598
Intersection Improvement - SC 161/US 321 Intersection /	2015-3	Catawba	System Upgrade - Rural	Catawba	STBGP	\$245 RW	\$1,593 CON						\$1,838
Intersection Improvements - Carowinds at Pleasant Road / (York County) (CMAQ Project)	2015-2	RFATS	CMAQ	Mandatory	CAQ	\$1,500 CON							\$1,500
Intersection Improvements - India Hook at Celanese Road / (City of Rock Hill) (CMAQ Project)	2014-1	RFATS	CMAQ	Mandatory	CAQ	\$5,788 CON							\$5,788
S-103 (Oak Park Road) over Tools Fork Creek / S- 103 (Oak Park Road) over Tools Fork Creek Bridge Replacement	2017-29	RFATS	Bridges	Off-System	STBGP		\$25 RW		\$1,780 CON				\$1,805
S-82 (Chappell Road E) over South Fork Fishing Creek / S-82 (Chappell Road E) over South Fork Fishing Creek Bridge Replacement	2008-76	RFATS	Bridges	Off-System	STBGP		\$25 RW		\$3,950 CON				\$3,975
S-820 (Greenleaf Road) over Bullocks Creek / S- 820 (Greenleaf Road) over Bullocks Creek Bridge Replacement	2017-112	Catawba	Bridges	Off-System	STBGP		\$50 RW		\$1,765 CON				\$1,815
SC 160/I-77 Interchange Reconfiguration / (US 21 to Sutton Road)	2015-3	RFATS	C Program	C Program	стс	\$1,000 RW							\$1,000
(Widen 4 to 6 lanes)			System Upgrade - Urban	RFATS	STBGP	\$5,500 RW			\$17,887 CON (ACC)				\$23,387
			SIB	SIB	SIB		\$48,613 CON						\$48,613
			System Upgrade - Urban	RFATS	AC		\$17,887 CON						
SC 72 over Stony Fork Creek /	2014-19	RFATS	Bridges	Interstate/NHS	NHP	\$4,350 CON							\$4,350
*York County Pavements /		Catawba RFATS	Pavements	FASecondaries	SFP	\$3,215 CON	\$4,501 CON	\$4,501 CON	\$4,501 CON	\$4,501 CON	\$4,501 CON	\$4,501 CON	\$30,221
			Pavements	Non-FA Secondaries	MTN	\$1,510 CON	\$1,510 CON	\$1,510 CON	\$1,510 CON	\$1,510 CON	\$1,510 CON	\$1,510 CON	\$10,570
			Pavements	Non-FA Secondaries	SFP	\$1,070 CON	\$1,070 CON	\$1,070 CON	\$1,070 CON	\$1,070 CON	\$1,070 CON	\$1,070 CON	\$7,490
			Pavements	Non-NHS Primary	SFP	\$4,551 CON	\$5,851 CON	\$7,801 CON	\$7,801 CON	\$7,801 CON	\$7,801 CON	\$7,801 CON	\$49,407

*Denotes Lump Sum project. See Lump Sum Summary for project breakdown.



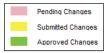
Dollar amounts are reported in 1000's.

Page 1 of 1 11/10/2020 6:17 PM

York

Highway

Project Rank COG/MPO Program Program Federal FY 2021 FY 2022 FY 2023 FY 2024 FY 2025 FY 2027 STIP Cost FY 2026 Category Program Planned Planned Planned Planned Planned Planned Planned (2021-2027) *CMAQ - 511 Program / Non-Mandatory CMAQ Non-Mandatory CAQ \$800 CON \$800 CON \$1,600 *CMAQ - ITS System Expansion / Non-Mandatory CMAQ \$8,700 CON \$8,700 CON \$17,400 Non-Mandatory CAQ CMAQ *CMAQ - Real-Time Data / Non-Mandatory Non-Mandatory CAQ \$450 PE \$450 PE \$900 *Interstate - Operations/Traffic Engineering -Preventative Guardrail STF \$4,000 CON \$4,000 Cable Barrier / Maintenance & Operations *Interstate - Operations/Traffic Engineering -Preventative STF \$3,000 CON \$3,000 CON \$6,000 Guardrail Guardrail / Maintenance & Operations *Interstate Preventative Maintenance / Pavements Interstates NHP \$150,000 CON \$150,000 CON \$150,000 CON \$150,000 CON \$150,000 CON \$150,000 CON \$900,000 Includes eligible preventative maintenance activities on Interstate pavements such as Chip Seal, Micro-Surfacing, HMA Overlay, 2 in. Mill & Fill, OGFC, Concrete joint/crack seal, Diamond Grinding, etc *Off-System Bridges / Bridges Off-System STBGP \$17,000 CON \$17,000 CON \$17,000 CON \$17,000 CON \$17,000 CON \$17,000 CON \$102,000 *Planning-Statewide-MPO/ PL \$4,247 PL \$29,729 Planning Metro PL *Planning-Statewide-SPR / Statewide SPR SPR \$17,098 PL \$17,098 PL \$17,098 PL \$17,098 PL \$17,098 PL \$17,098 PL \$119,686 Planning \$17.098 PL *Railroad Crossings / Railroad Highway Safety Railroad RHP \$93 PE \$33,232 \$4,671 CON \$4,671 CON \$4,671 CON \$4,671 CON \$4,671 CON \$4,671 CON \$4,555 CON Protective Devices Hazard Elimination *Rural Road Safety Program / Safety Corridor \$5,000 PE Rural Road SFP \$5,000 PE \$5,000 PE \$5.000 PE \$5,000 PE \$5.000 PE \$5.000 PE \$350,000 Safety \$5,000 RW \$5,000 RW \$5 000 RW \$5,000 RW \$5,000 RW improvements that target reducing road Safety \$5,000 RW \$5,000 RW departure crashes resulting in fatalities or \$40,000 CON serious injuries. *Safety Program Administration / Safety Safety HSP \$2,000 PE \$2,000 PE \$4,000 Improvements *Safety Program Planning Phase / Safety \$5,000 PL \$10,000 Safety HSP \$5.000 PL Improvements *SIB Payments / SIB Payments SIB Payments NHP \$49,663 CON \$41,864 CON \$40,403 CON \$41,999 CON \$41,771 CON \$42,038 CON \$41,784 CON \$299,522 *Signal Upgrade and New Installation / Preventative Signals STF \$625 PE \$77,875 Maintenance & \$10,500 CON Operations *Signing and Marking / Signing & Marking on Preventative Signing & STF \$275 PE \$62,125 Interstate & Non-Interstate Routes Maintenance & Marking \$8,600 CON \$8,600 CON \$8.600 CON \$8,600 CON \$8,600 CON \$8,600 CON \$8,600 CON Operations Bridge Rehab *Statewide Bridge Preventative Maintenance / Preventative STF \$19,250 CON \$134,750 Maintenance & Operations *Statewide Guardrail Repair Contract / \$2,000 CON \$6,000 CON \$9,000 CON \$9,000 CON \$9,000 CON \$53,000 Preventative STE \$9,000 CON \$9,000 CON Guardrail Guardrail Repair on Non-Interstate Routes Maintenance & Operations



Dollar amounts are reported in 1000's.

Page 1 of 2 11/10/2020 6:17 PM

Statewide

Highway

Project	Rank	COG/MPO	Program Category	Program	Federal Program	FY 2021 Planned	FY 2022 Planned	FY 2023 Planned	FY 2024 Planned	FY 2025 Planned	FY 2026 Planned	FY 2027 Planned	STIP Cost (2021-2027)
*Statewide Operations & Maintenance / STIP FV21-FV27: Statewide Operations & Maintenance houses the budget for the following: General Administration, Engineering Administration, Intermodal Planning, Toll Operations, Land & Buildings, Hwy Maintenance, Employee Contributions. Previous Budget Items are consolidated in the above categories: Asset Management, Bridge Inspection, Field Maintenance, Incident Responder			Preventative Maintenance & Operations	Operations & Maintenance	STF	\$519,347 CON	\$531,797 CON	\$511,242 CON	\$510,681 CON	\$510,114 CON	\$509,542 CON	\$508,964 CON	\$3,601,687
*Statewide Pavements / County distribution to be determined on year to year basis			Pavements	Non-Interstate NHS	SFP	\$90,000 CON	\$90,000 CON	\$90,000 CON	\$90,000 CON	\$90,000 CON	\$90,000 CON	\$90,000 CON	\$630,000
*Statewide Rumble Strips /			Safety	Safety Improvements	HSP	\$100 PE \$7,000 CON	\$100 PE \$7,000 CON						\$14,200
*Statewide Safety Initiative / This program will fund: - Guardrails to reduce severity of fixed object crashes along the interstate system. - Safety infrastructure on traffic signals and systems to include reflective backplates, flashing yellow arrows, additional heads, and signal timing/phasing improvements. - Sign sheeting reflectivity for all critical roadway safety signs such as chevrons and curve warning signs.			Safety	Safety Improvements	HSP	\$1,000 PE \$1,600 CON							\$2,600
*Transportation Alternatives Areas over 200,000 / * See MPO TIPs for project information			Transportation Alternatives	Areas>200K	TAP	\$3,822 CON	\$3,822 CON	\$3,822 CON	\$3,822 CON	\$3,822 CON	\$3,822 CON	\$3,822 CON	\$26,754
*Transportation Alternatives areas over 5,000 but less than 200,000 / * See MPO TIPs for project information			Transportation Alternatives	Areas >5K & <200K	TAP	\$2,338 CON	\$2,338 CON	\$2,338 CON	\$2,338 CON	\$2,338 CON	\$2,338 CON	\$2,338 CON	\$16,366
*Transportation Alternatives areas under 5,000 /			Transportation Alternatives	Areas <5K	TAP	\$3,313 CON	\$3,313 CON	\$3,313 CON	\$3,313 CON	\$3,313 CON	\$3,313 CON	\$3,313 CON	\$23,191
*Transportation Alternatives Recreational Trails /			Transportation Alternatives	Recreational Trails	TAP	\$1,499 CON	\$1,499 CON	\$1,499 CON	\$1,499 CON	\$1,499 CON	\$1,499 CON	\$1,499 CON	\$10,493

*Denotes Lump Sum project. See Lump Sum Summary for project breakdown.

Pending Changes Submitted Changes Approved Changes

Dollar amounts are reported in 1000's.

Page 2 of 2 11/10/2020 6:17 PM

Statewide

Statewide Transportation Improvement Program Fiscal Years 2021 - 2027

Mass Transit Funding Summary STIP 2021-2027

Program Category	Funding Category	Apportioned			Planned	Apportioned		Apportioned	Planned							Apportioned	Planned	Difference
Mass Transit	5307-LU		14,010		14,058		28,805		28,805		28,805		28,805		32,867		176,159	
	5307-SU		3,567		1,830												5,397	
	5310-LU		1,143		832												1,975	
	5339-LU		978		978		3,505		3,505		3,505		3,505		3,505		19,481	
		56,723	19,698	56,723	17,698		32,311		32,311		32,311		32,311		36,372	113,446	203,012	-89,566
Mass Transit Subtot	tal	56,723	19,698	56,723	17,698	0	32,311	0	32,311	0	32,311	0	32,311	0	36,372	113,446	203,012	-89,566

Beginning Year Unobligated Balance		28,141	63,345	28,436			
Total Apportioned	56,723	56,723					
Total Planned	19,698	17,698	32,311	32,311	32,311	32,311	36,372
Advanced Construction Conversion	8,884	3,821	2,598		1,291	12,491	27,425
Advanced Constuction				3,875	33,602	44,802	63,797
Balance	28,141	63,345	28,436	0	0	0	0

* Adjusted to reflect Federal

Management Information System (FMIS) unobligated balance

Project AC				
Project AC Conversion				



Dollar amounts are reported in 1000's.

11/10/2020 9:45 PM Page 1 of 1

Mass Transit Program Summary STIP 2021-2027

Program	2021 Planned	2022 Planned	2023 Planned	2024 Planned	2025 Planned	2026 Planned	2027 Planned	STIP Cost (2021-2027)
Bus & Bus Facilities Large Urban	\$978	\$978	\$3,505	\$3,505	\$3,505	\$3,505	\$3,505	\$19,481
Enhanced Mobility for Seniors (Large Urban)	\$1,143	\$832						\$1,975
Large Urbanized Area Formula Program (5307)	\$5,301	\$5,349	\$301	\$301	\$301	\$301	\$4,362	\$16,216
Small Urbanized Area Formula Program (5307)	\$3,567	\$1,830						\$5,397
State Mass Transit Funds (SMTF)	\$8,709	\$8,709	\$28,505	\$28,505	\$28,505	\$28,505	\$28,505	\$159,943
Mass Transit Subtotal	\$19,698	\$17,698	\$32,311	\$32,311	\$32,311	\$32,311	\$36,372	\$203,012

	2021	2022	2023	2024	2025	2026	2027	STIP Cost (2014-2027)
Total Apportioned (+)	\$56,723	\$56,723						\$477,600
Total Planned (-)	\$19,698	\$17,698	\$32,311	\$32,311	\$32,311	\$32,311	\$36,372	\$203,012
Difference	\$37,025	\$39,025	(\$32,311)	(\$32,311)	(\$32,311)	(\$32,311)	(\$36,372)	\$274,588

Total	Planne	ed Bre	akd	lown

Planned Projects	\$19,698	\$17,698	\$32,311	\$32,311	\$32,311	\$32,311	\$36,372	\$203,012
Planned Project AC								
Planned Project AC Conversion								



Dollar amounts are reported in 1000's.

11/10/2020 9:45 PM Page 1 of 1

Mass Transit

	County	COG/MPO	2021 Planned	2022 Planned	2023 Planned	2024 Planned	2025 Planned	2026 Planned	2027 Planned	STIP Cost (2021-2027)
Bus & Bus Facilities Large Urban										
Charleston Area Regional Transit Authority	Berkeley, Charleston, Dorchester	CHATS	\$701 CA	\$701 CA	\$3,505 CA	\$3,505 CA	\$3,505 CA	\$3,505 CA	\$3,505 CA	\$18,927
Greenville Transit Authority	Greenville	GPATS	\$197 CA	\$197 CA						\$394
Clemson Area Transit	Pickens	GPATS	\$80 CA	\$80 CA						\$160



Dollar amounts are reported in 1000's.

11/10/2020 9:45 PM Page 1 of 6

Mass Transit

Mass Transit

	County	COG/MPO	2021 Planned	2022 Planned	2023 Planned	2024 Planned	2025 Planned	2026 Planned	2027 Planned	STIP Cost (2021-2027)
Enhanced Mobility for Seniors (Large Urban)										
Berkeley-Charleston-Dorchester Council of Governments	Berkeley, Charleston, Dorchester	BCD, CHATS	\$476 OP	\$476 OP						\$952
Greenville Urbanized Area	Greenville, Pickens	GPATS	\$356 CA	\$356 CA						\$712
GSATS MPO	Horry, Georgetown	GSATS	\$31 AD \$280 CA							\$311



Dollar amounts are reported in 1000's.

11/10/2020 9:45 PM Page 2 of 6

Mass Transit

Mass Transit

	County	COG/MPO	2021 Planned	2022 Planned	2023 Planned	2024 Planned	2025 Planned	2026 Planned	2027 Planned	STIP Cost (2021-2027)
Large Urbanized Area Formula Program (5307										
BCD RTMA (TriCounty Link)	Berkeley, Charleston, Dorchester	BCD, CHATS			\$301 OP	\$1,505				
CHATS MPO	Berkeley, Charleston, Dorchester	CHATS							\$4,061 OP	\$4,061
Greenville Transit Authority	Greenville	GPATS	\$1,150 OP \$1,173 CA	\$1,150 OP \$1,173 CA						\$4,645
Clemson Area Transit	Pickens	GPATS	\$10 PL \$613 OP \$409 CA	\$10 PL \$613 OP \$409 CA						\$2,064
Waccamaw Regional Transportation Authority (Coast RTA)	Georgetown, Horry, Williamsburg	Waccamaw	\$1,121 OP \$826 CA	\$1,150 OP \$844 CA						\$3,941

11/10/2020 9:45 PM Page 3 of 6

Mass Transit



Dollar amounts are reported in 1000's.

Mass Transit

	County	COG/MPO	2021 Planned	2022 Planned	2023 Planned	2024 Planned	2025 Planned	2026 Planned	2027 Planned	STIP Cost (2021-2027)
Small Urbanized Area Formula Program (5307)										
BCD RTMA (TriCounty Link)	Berkeley, Charleston, Dorchester	BCD, CHATS	\$301 OP	\$301 OP						\$602
Mauldin-Simpson Small Urbanized Area	Greenville	GPATS	\$875 CA	\$875 CA						\$1,750
Rock Hill Urbanized Area Fixed Route Service	York	RFATS	\$388 OP \$234 CA	\$394 OP \$260 CA						\$1,275
City of Spartanburg (MAP-21)	Spartanburg	SPATS	\$1,000 OP \$709 CA \$60 VA							\$1,769

11/10/2020 9:45 PM Page 4 of 6

Mass Transit



Dollar amounts are reported in 1000's.

Mass Transit

	County	COG/MPO	2021 Planned	2022 Planned	2023 Planned	2024 Planned	2025 Planned	2026 Planned	2027 Planned	STIP Cost (2021-2027)
State Mass Transit Funds (SMTF)										
Charleston Area Regional Transit Authority	Berkeley, Charleston, Dorchester	CHATS	\$4,061 OP \$1,640 CA	\$4,061 OP \$1,640 CA	\$20,305 OP \$8,200 CA	\$153,927				
Greenville Transit Authority	Greenville	GPATS	\$742 OP \$1,450 CA	\$742 OP \$1,450 CA						\$4,384
Clemson Area Transit	Pickens	GPATS	\$586 OP \$230 CA	\$586 OP \$230 CA						\$1,632

*Denotes Lump Sum project. See Lump Sum Summary for project breakdown.



Dollar amounts are reported in 1000's.

11/10/2020 9:45 PM Page 5 of 6

Mass Transit

Mass Transit

	2021	2022	2023	2024	2025	2026	2027	STIP Cost (2014-2027)
Total Apportioned (+)	\$56,723	\$56,723						\$477,600
Total Planned (-)	\$19,697	\$17,697	\$32,311	\$32,311	\$32,311	\$32,311	\$36,372	\$203,010
Difference	\$37,026	\$39,026	(\$32,311)	(\$32,311)	(\$32,311)	(\$32,311)	(\$36,372)	\$274,590
Total Planned Breakdown								
Planned Projects	\$19,698	\$17,698	\$32,311	\$32,311	\$32,311	\$32,311	\$36,372	\$203,011
Planned Project AC								
Planned Project AC Conversion								

11/10/2020 9:45 PM Page 6 of 6

Mass Transit



Dollar amounts are reported in 1000's.

Mass Transit

Project	Rank	COG/MPO	Program Category	Program	Federal Program	FY 2021 Planned	FY 2022 Planned	FY 2023 Planned	FY 2024 Planned	FY 2025 Planned	FY 2026 Planned	FY 2027 Planned	STIP Cost (2021-2027)
+BCD RTMA (TriCounty Link) / Mass Transit Project FTA Section 5310 for Purchase of Service in FY 2015		BCD CHATS	Mass Transit	Small Urbanized Area Formula Program (5307)	5307-SU	\$301 OP	\$301 OP						\$602
FTA Section 5310 for Purchase of Service in FY 2016 FTA 5339 Capital amt. \$42,500 for SFY 2017. FTA 53307/5340 for operating funds for FFY 2017 FTA 5311-Administrative FTA 5339-LUI in amount of \$34k is for State Facilities Maint. Initiative FTA 5307-LUI amounts include Section 5340 funding for FY2017 – FY2020			Mass Transit	Large Urbanized Area Formula Program (5307)	5307-LU			\$301 OP	\$1,505				
+Berkeley-Charleston-Dorchester Council of Governments / Mass Transit Project Rural Planning/Technical Assistance FTA 5310		BCD CHATS	Mass Transit	Enhanced Mobility for Seniors (Large Urban)	5310-LU	\$476 OP	\$476 OP						\$952
Charleston Area Regional Transit Authority / Mass Transit Project Y 2014 Includes FTA 5307 \$2,279,000 and \$150,000 additional OPS and a balance of FY		CHATS	Mass Transit	Bus & Bus Facilities Large Urban	5339-LU	\$701 CA	\$701 CA	\$3,505 CA	\$3,505 CA	\$3,505 CA	\$3,505 CA	\$3,505 CA	\$18,927
2013 5307 and 5339 Funds. FY 2014 OP amount S5,179K represents combined TIP OP amounts (S2,378K & S2,801K). FTA Section 5307 (previous funding) moved to FY 2019 for vehicle acquisition. Flexed Guideshare funds to FTA 5307 CA (advanced fare collection systems for FY2017) FTA Section 5310 for capital (CA) purchases for FY 2015 FTA Section 5310 for capital (CA) purchases for FY 2015 FTA Section 5310 for capital (CA) purchases for FY 2015 FTA Section 5339 for capital (CA) expenses for FY 2017 includes amt. for State Facilities Maint. Initiative but does not include special discretionary FTA 5339 funds. FTA Section 5339 special discretionary funds for FY 2017.			Mass Transit	State Mass Transit Funds (SMTF)	5307-LU	\$4,061 OP \$1,640 CA	\$4,061 OP \$1,640 CA	\$20,305 OP \$8,200 CA	\$153,927				
+CHATS MPO / LARGE URBANIZED AREA TRANSIT FUNDING		CHATS	Mass Transit	Large Urbanized Area Formula Program (5307)	5307-LU							\$4,061 OP	\$4,061

+Denotes project with multiple counties.



Dollar amounts are reported in 1000's.

Page 1 of 1 11/10/2020 9:45 PM

Berkeley

Mass Transit

Project	Rank	COG/MPO	Program Category	Program	Federal Program	FY 2021 Planned	FY 2022 Planned	FY 2023 Planned	FY 2024 Planned	FY 2025 Planned	FY 2026 Planned	FY 2027 Planned	STIP Cost (2021-2027)
+BCD RTMA (TriCounty Link) / Mass Transit Project FTA Section 5310 for Purchase of Service in FY 2015		BCD CHATS	Mass Transit	Small Urbanized Area Formula Program (5307)	5307-SU	\$301 OP	\$301 OP						\$602
FTA Section 5310 for Purchase of Service in FY 2016 FTA 5339 Capital amt. \$42,500 for SFY 2017. FTA 5330/5340 for operating funds for FFY 2017 FTA 5311- Administrative FTA 5339-LU in amount of \$34k is for State Facilities Maint. Initiative FTA 5307-LU amounts include Section 5340 funding for FY2017 – FY2020			Mass Transit	Large Urbanized Area Formula Program (5307)	5307-LU			\$301 OP	\$1,505				
+Berkeley-Charleston-Dorchester Council of Governments / Mass Transit Project Rural Planning/Technical Assistance FTA 5310		BCD CHATS	Mass Transit	Enhanced Mobility for Seniors (Large Urban)	5310-LU	\$476 OP	\$476 OP						\$952
Charleston Area Regional Transit Authority / Mass Transit Project Y 2014 Includes FTA 5307 \$2,279,000 and 150,000 additional OPS and a balance of FY		CHATS	Mass Transit	Bus & Bus Facilities Large Urban	5339-LU	\$701 CA	\$701 CA	\$3,505 CA	\$3,505 CA	\$3,505 CA	\$3,505 CA	\$3,505 CA	\$18,927
 \$150,000 additional OPS and a balance of FY \$2013 5307 and 5339 Funds. FY 2014 OP amount \$5,179K represents combined TIP OP amounts (\$2,378K & \$2,801K). FTA Section S307 (previous funding) moved to FY 2019 for vehicle acquisition. FTA Section S307 for capital (CA) purchases for FY 2015 FTA Section S301 for capital (CA) purchases for FY 2015 FTA Section S307/5340 for capital & operating for FY 2017. FTA Section S339 for capital (CA) expenses for FY 2017 ncludes amt. for State Facilities Maint. Initiative but does not include special discretionary FTA 5339 funds. FTA Section S339 special discretionary funds for FY 2017. 			Mass Transit	State Mass Transit Funds (SMTF)	5307-LU	\$4,061 OP \$1,640 CA	\$4,061 OP \$1,640 CA	\$20,305 OP \$8,200 CA	\$153,927				
+CHATS MPO / LARGE URBANIZED AREA TRANSIT FUNDING		CHATS	Mass Transit	Large Urbanized Area Formula Program (5307)	5307-LU							\$4,061 OP	\$4,061

+Denotes project with multiple counties.



Dollar amounts are reported in 1000's.

Page 1 of 1 11/10/2020 9:45 PM

Charleston

Mass Transit

Project	Rank	COG/MPO	Program Category	Program	Federal Program	FY 2021 Planned	FY 2022 Planned	FY 2023 Planned	FY 2024 Planned	FY 2025 Planned	FY 2026 Planned	FY 2027 Planned	STIP Cost (2021-2027)
+BCD RTMA (TriCounty Link) / Mass Transit Project FTA Section 5310 for Purchase of Service in FY 2015		BCD CHATS	Mass Transit	Small Urbanized Area Formula Program (5307)	5307-SU	\$301 OP	\$301 OP						\$602
FTA Section 5310 for Purchase of Service in FY 2016 FTA 5339 Capital amt. \$42,500 for SFY 2017. FTA 53307/5340 for operating funds for FFY 2017 FTA 5311-Administrative FTA 5339-LUI in amount of \$34k is for State Facilities Maint. Initiative FTA 5307-LUI amounts include Section 5340 funding for FY2017 – FY2020			Mass Transit	Large Urbanized Area Formula Program (5307)	5307-LU			\$301 OP	\$1,505				
+Berkeley-Charleston-Dorchester Council of Governments / Mass Transit Project Rural Planning/Technical Assistance FTA 5310		BCD CHATS	Mass Transit	Enhanced Mobility for Seniors (Large Urban)	5310-LU	\$476 OP	\$476 OP						\$952
Charleston Area Regional Transit Authority / Mass Transit Project Y 2014 Includes FTA 5307 \$2,279,000 and i150,000 additional OPS and a balance of FY		CHATS	Mass Transit	Bus & Bus Facilities Large Urban	5339-LU	\$701 CA	\$701 CA	\$3,505 CA	\$3,505 CA	\$3,505 CA	\$3,505 CA	\$3,505 CA	\$18,927
2013 5307 and 5339 Funds. FY 2014 OP amount 55,179K represents combined TIP OP amounts (52,378K & 52,801K). FTA Section 5307 (previous funding) moved to FY 2019 for vehicle acquisition. Flexed Guideshare funds to FTA 5307 CA (advanced fare collection systems for FY2017) FTA Section 5310 for capital (CA) purchases for FY 2015 FTA Section 5310 for capital (CA) purchases for FY 2016 FTA Section 5307/5340 for capital & operating for FY 2017 - FY 2020 FTA Section 5339 for capital (CA) expenses for FY 2017 includes amt. for State Facilities Maint. Initiative but does not include special discretionary FTA 5339 funds. FTA Section 5339 special discretionary funds for FY 2017.			Mass Transit	State Mass Transit Funds (SMTF)	5307-LU	\$4,061 OP \$1,640 CA	\$4,061 OP \$1,640 CA	\$20,305 OP \$8,200 CA	\$153,927				
+CHATS MPO / LARGE URBANIZED AREA TRANSIT FUNDING		CHATS	Mass Transit	Large Urbanized Area Formula Program (5307)	5307-LU							\$4,061 OP	\$4,061

+Denotes project with multiple counties.



Dollar amounts are reported in 1000's.

Page 1 of 1 11/10/2020 9:45 PM

Dorchester

Mass Transit

Project	Rank	COG/MPO	Program Category	Program	Federal Program	FY 2021 Planned	FY 2022 Planned	FY 2023 Planned	FY 2024 Planned	FY 2025 Planned	FY 2026 Planned	FY 2027 Planned	STIP Cost (2021-2027)
+GSATS MPO / Mass Transit Project FTA Section 5310 Large Urbanized Area projects (planned future obligations, recorded as "Other"). FTA Section 5339 Large Urbanized Area Transit Projects.		GSATS	Mass Transit	Enhanced Mobility for Seniors (Large Urban)	5310-LU	\$31 AD \$280 CA							\$311
+Waccamaw Regional Transportation Authority (Coast RTA) / Mass Transit Project 5307 Large Urban		Waccamaw	Mass Transit	Large Urbanized Area Formula Program (5307)		\$1,121 OP \$826 CA	\$1,150 OP \$844 CA						\$3,941

+Denotes project with multiple counties.

Pending Changes
Submitted Changes
Approved Changes

Dollar amounts are reported in 1000's.

Page 1 of 1 11/10/2020 9:45 PM

Georgetown

Mass Transit

Project	Rank	COG/MPO	Program Category	Program	Federal Program	FY 2021 Planned	FY 2022 Planned	FY 2023 Planned	FY 2024 Planned	FY 2025 Planned	FY 2026 Planned	FY 2027 Planned	STIP Cost (2021-2027)
Greenville Transit Authority / Mass Transit Project FTA Section 5307 Large Urbanized		GPATS	Mass Transit	Bus & Bus Facilities Large Urban	5339-LU	\$197 CA	\$197 CA						\$394
FTA Section 5339 (LU)			Mass Transit	Large Urbanized Area Formula Program (5307)	5307-LU	\$1,150 OP \$1,173 CA	\$1,150 OP \$1,173 CA						\$4,646
			Mass Transit	State Mass Transit Funds (SMTF)	5307-LU	\$742 OP \$1,450 CA	\$742 OP \$1,450 CA						\$4,384
+Greenville Urbanized Area / Mass Transit Project (Correction to remove Large Urban 5307 project to allocate to GTA and CAT transit systems for FY 2014). FTA Section 5310 Large Urbanized Area Transit Projects. FTA Section 5339 CA project (listed as "Alt. Analysis" in current STIP). FY 2014 FTA 5339 amt. 5291K=5155K for GTA & \$136K for CAT. FY 2015 FTA 5339 amt. 5303K = \$162K for GTA & \$141K for CAT with Revision 27. 20 January 2017-Moved previous FTA 5310 funds into FY 2017.		GPATS	Mass Transit	Enhanced Mobility for Seniors (Large Urban)	5310-LU	\$356 CA	\$356 CA						\$712
Mauldin-Simpson Small Urbanized Area / Mass Transit Project FTA Section 5307 Small Urbanized Area Funding, 20 January 2017-Moved previous multiple-year STIP projects into FY 2017 for 52,991K total.		GPATS	Mass Transit	Small Urbanized Area Formula Program (5307)	5307-SU	\$875 CA	\$875 CA						\$1,750

+Denotes project with multiple counties.

Pending Changes
Submitted Changes
Approved Changes

Dollar amounts are reported in 1000's.

Page 1 of 1 11/10/2020 9:45 PM

Greenville

Mass Transit

Project	Rank	COG/MPO	Program Category	Program	Federal Program	FY 2021 Planned	FY 2022 Planned	FY 2023 Planned	FY 2024 Planned	FY 2025 Planned	FY 2026 Planned	FY 2027 Planned	STIP Cost (2021-2027)
+GSATS MPO / Mass Transit Project FTA Section 5310 Large Urbanized Area projects (planned future obligations, recorded as "Other"). FTA Section 5339 Large Urbanized Area Transit Projects.		GSATS	Mass Transit	Enhanced Mobility for Seniors (Large Urban)	5310-LU	\$31 AD \$280 CA							\$311
+Waccamaw Regional Transportation Authority (Coast RTA) / Mass Transit Project 5307 Large Urban		Waccamaw	Mass Transit	Large Urbanized Area Formula Program (5307)		\$1,121 OP \$826 CA	\$1,150 OP \$844 CA						\$3,941

+Denotes project with multiple counties.



Dollar amounts are reported in 1000's.


Page 1 of 1 11/10/2020 9:45 PM

Horry

Mass Transit

Project	Rank	COG/MPO	Program Category	Program	Federal Program	FY 2021 Planned	FY 2022 Planned	FY 2023 Planned	FY 2024 Planned	FY 2025 Planned	FY 2026 Planned	FY 2027 Planned	STIP Cost (2021-2027)
Clemson Area Transit / Mass Transit Project FTA Section 5307, 5339 & 5539(C).		GPATS	Mass Transit	Bus & Bus Facilities Large Urban	5339-LU	\$80 CA	\$80 CA						\$160
		Mass Transit	Large Urbanized Area Formula Program (5307)		\$10 PL \$613 OP \$409 CA	\$10 PL \$613 OP \$409 CA						\$2,064	
			Mass Transit	State Mass Transit Funds (SMTF)	5307-LU	\$586 OP \$230 CA	\$586 OP \$230 CA						\$1,632
+Greenville Urbanized Area / Mass Transit Project (Correction to remove Large Urban 5307 project to allocate to GTA and CAT transit systems for FY 2014). FTA Section 5310 Large Urbanized Area Transit Projects. FTA Section 5339 CA project (listed as "Alt. Analysis" in current STIP). FY 2014 FTA 5339 amt. 5291K=5155K for GTA & \$136K for CAT. FY 2015 FTA 5339 amt. \$303K = \$162K for GTA & \$141K for CAT with Revision 27. 20 January 2017-Moved previous FTA 5310 funds into FY 2017.		GPATS	Mass Transit	Enhanced Mobility for Seniors (Large Urban)	5310-LU	\$356 CA	\$356 CA						5712

+Denotes project with multiple counties.




Dollar amounts are reported in 1000's.

Page 1 of 1 11/10/2020 9:45 PM

Pickens

Mass Transit

Project	Rank	COG/MPO	Program Category	Program	Federal Program	FY 2021 Planned	FY 2022 Planned	FY 2023 Planned	FY 2024 Planned	FY 2025 Planned	FY 2026 Planned	FY 2027 Planned	STIP Cost (2021-2027)
City of Spartanburg (MAP-21) / Mass Transit Project FTA Section 5307 MAP-21 Funds FTA Section 5339 MAP-21 Funds		SPATS	Mass Transit	Small Urbanized Area Formula Program (5307)		\$1,000 OP \$709 CA \$60 VA							\$1,769



Dollar amounts are reported in 1000's.

Page 1 of 1 11/10/2020 9:45 PM

Spartanburg

Mass Transit

Project	Rank	COG/MPO	Program Category	Program	Federal Program	FY 2021 Planned	FY 2022 Planned	FY 2023 Planned	FY 2024 Planned	FY 2025 Planned	FY 2026 Planned	FY 2027 Planned	STIP Cost (2021-2027)
+Waccamaw Regional Transportation Authority (Coast RTA) / Mass Transit Project 5307 Large Urban		Waccamaw	Mass Transit	Large Urbanized Area Formula Program (5307)		\$1,121 OP \$826 CA	\$1,150 OP \$844 CA						\$3,941

+Denotes project with multiple counties.

Pending Changes Submitted Changes Approved Changes

Dollar amounts are reported in 1000's.

Page 1 of 1 11/10/2020 9:45 PM

Williamsburg

Mass Transit

Project	Rank	COG/MPO	Program Category	Program	Federal Program	FY 2021 Planned	FY 2022 Planned	FY 2023 Planned	FY 2024 Planned	FY 2025 Planned	FY 2026 Planned	FY 2027 Planned	STIP Cost (2021-2027)
Rock Hill Urbanized Area Fixed Route Service / FTA Section 5307 Small Urbanized Area Funds for FY 2017. Capital and future activities for Rock Hill Urbanized Area.		RFATS	Mass Transit	Small Urbanized Area Formula Program (5307)		\$388 OP \$234 CA	\$394 OP \$260 CA						\$1,276



Dollar amounts are reported in 1000's.

Page 1 of 1 11/10/2020 9:45 PM

York