

PUBLIC MEETING AGENDA

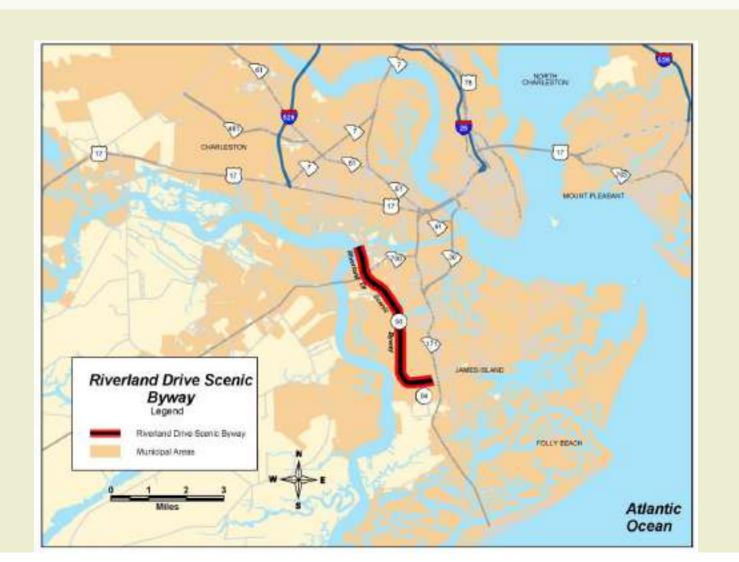
- Overview of Riverland Drive Scenic Byway
- What is a Corridor Management Plan?
- Project Purpose
- CMP Study Goals
- Schedule/Timeline
- Breakout Group Exercise
- Next Steps

RIVERLAND DRIVE SCENIC BYWAY

- Riverland Drive was designated a SCDOT scenic byway in 1988.
- The scenic byway is 4.85 miles in length from Wapoo Hall Road to Grimball Road
- Corridor has a diversity of scenic, historic, cultural, and natural resources
- BCDCOG received a FHWA National Scenic Byways grant to prepare the CMP

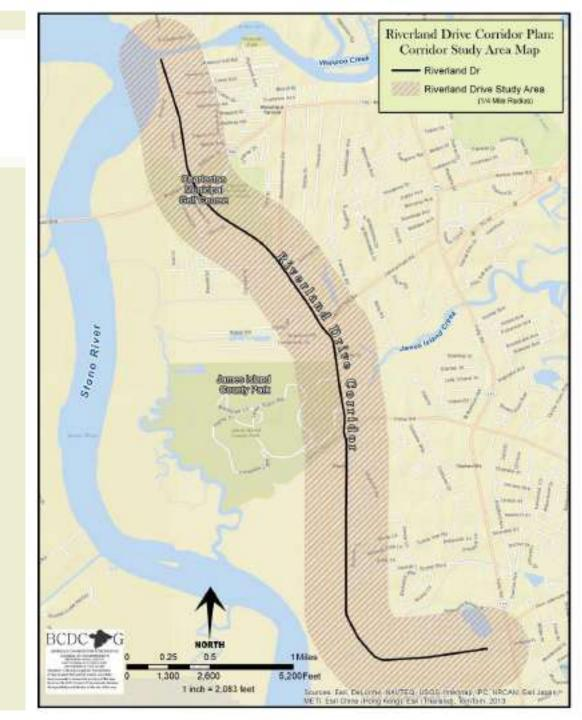


RIVERLAND DRIVE SCENIC BYWAY

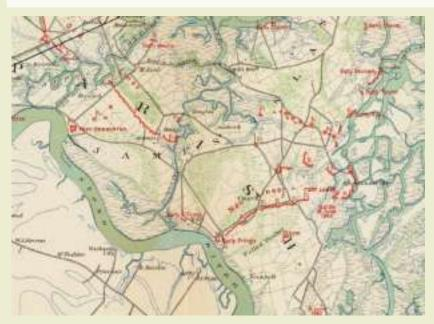


STUDY AREA MAP

 Study Area of the Corridor Management Plan



RIVERLAND DRIVE TODAY



Historical Significance



Unique Natural Beauty



Rich Heritage

HISTORY OF RIVERLAND DRIVE

- Riverland Drive is a remnant of King's Highway, which was completed in 1717.
- King's Highway was a roughly 1,300-mile (2,100 km) road laid out in the American colonies
- It was built on the order of King Charles II of England starting in 1650, who directed his colonial governors to link Charleston, SC and Boston, MA.

HISTORY OF RIVERLAND DRIVE

- During the Civil War, James Island became pivotal in the battle for Charleston.
- Earthworks were constructed throughout James Island in anticipation of both land and sea attacks.
- Several Freedman areas of the Dill Plantation are in the Riverland Drive corridor

WHAT IS A CORRIDOR MANAGEMENT PLAN?

- A Corridor Management Plan is a written plan developed by the community and stakeholders along a scenic byway.
- An inventory of the defining characteristics, features, and resources associated with the byway
- CMPs typically address historic and cultural preservation, roadway safety, and tourism development.
- Defines how existing development can be enhanced and new development might be accommodated while still preserving the unique qualities of the corridor.
- Provides a vision for the corridor over a 10-15 year period

OTHER CMP'S IN SOUTH CAROLINA

- Ashley River Road Scenic Byway Management Plan (2002)
- Bohicket Road Corridor Management Plan (2008)
- SC 46 Corridor Management Plan in Bluffton (2005)

CORRIDOR MANAGEMENT PLAN FOR SC 46



Bluffton, South Carolina

WHERECOMPORTHON, For Smith Date Service, NY, 4282 (27879) 2009 walkenings and March Seller Service (1981).

PURPOSE OF THE RIVERLAND DR. CMP

A Corridor Management Plan (CMP) is a written plan developed by the community along a scenic byway that outlines how to preserve, protect, and enhance the byway's character and assets that define the corridor.

PURPOSE OF THE RIVERLAND DR. CMP

- Develop an awareness of the unique scenic and special qualities of the Riverland Drive Scenic Byway
- Community-based plan as a starting dialogue for the future of the corridor
- Identify how to preserve the special qualities of the corridor including the live oak canopies, marsh vistas, adjoining open space and historic landscapes
- Develop a guiding vision with goals, recommendations, and implementation strategies moving forward
- This is just a starting point!

INTRINSIC QUALITIES OF RIVERLAND DRIVE

- Natural Qualities: Live oaks, marshlands, wildlife.
- Scenic Qualities: Viewsheds, open fields, Stono River.
- Historic: Dill Sanctuary, Battery Pringle siege line,
 Battery LeRoy, Battery Tyne, Riverland Terrace.
- Cultural: Slave Row (tenant farms) and the agricultural methods of the 19th century.
- Archaeological: Civil War earthworks
- Recreational: The Municipal Golf Course, the Lowcountry Senior Center, and the James Island County Park.

NATURAL AND SCENIC RESOURCES







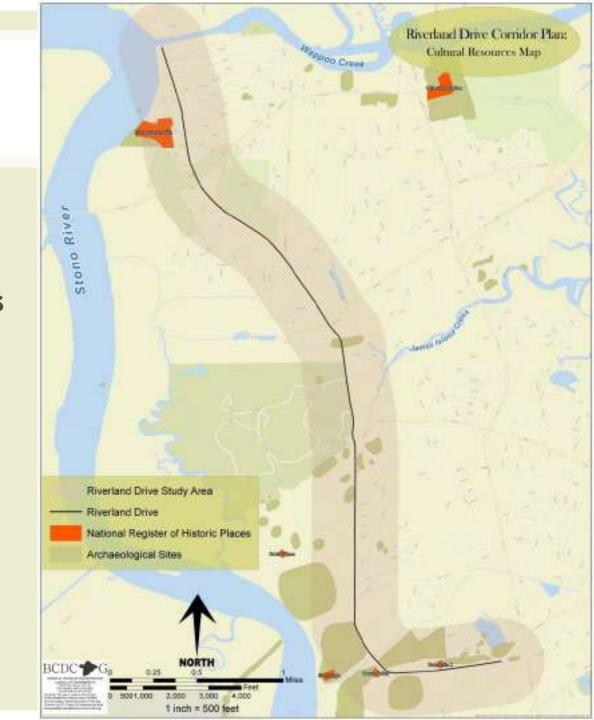
HISTORIC RESOURCES




Caretaker's House – Dill Sanctuary c. 1915

CULTURAL RESOURCES

- National Register of Historic Places
- Archaeological Sites
- Landmarks
 protected by the
 City of Charleston
 Landmark Overlay
 Zoning



RECREATIONAL RESOURCES





TRANSPORTATION AND ROADWAY SAFETY

- Identify transportation and safety issues along the corridor
- Provide guidance on how to protect the integrity of Riverland Drive with traffic or roadway improvements along the corridor

Recommend safety and connectivity improvements

along the corridor



TECHNICAL ADVISORY COMMITTEE

- Town of James Island
- City of Charleston
- Charleston County
- Charleston County Parks and Recreation
- SC Department of Transportation

STUDY TIMELINE

- Kick-off public meeting April 8th
- Second Technical advisory committee (TAC) meeting in May
- Discuss CMP plan vision, goals, recommendations at second public meeting in late June
- Third TAC meeting in July
- Draft plan for public review and comments in late August
- Final CMP completed in the Fall

RIVERLAND DRIVE PUBLIC INPUT

Three breakout groups:

- Land Use and Natural Resources
- Cultural and Historic Resources
- Transportation and Roadway Safety

RIVERLAND DRIVE PUBLIC INPUT

Breakout Groups:

- Provide list of important qualities, features and landmarks along the corridor
- What constraints threaten the corridor today?
- What opportunities can make Riverland Drive a better place?
- Any additional thoughts or comments can be recorded on comment sheets

